

Balboa Park Station Area & Plaza Improvements

Community Meeting October 6, 2015



Agenda

- What is SFMTA?
- Project Background and Objective
- Project Scope
 - Geneva Ave improvements and landscaping
 - Ocean Ave accessibility and signal upgrades
 - Ocean Ave/I-280 off-ramp crossing
 - Relocation of trolley poles
 - Installation of pedestrian scale lighting
 - Installation of wayfinding signs
 - Ocean Avenue/I-280 upgrades to train signal system
- Construction
 - Timeline
 - Logistics
 - Impacts



What is SFMTA?





Project Background & Objective

- The San Francisco Board of Supervisors adopted the <u>Balboa Park Station</u> <u>Area Plan</u> in 2009, which has served as a template for all development activities in the area
- In October 2012, the <u>Balboa Park Station Capacity and Conceptual</u>
 <u>Engineering Study</u> was completed by Jacobs Engineering to refine and advance the Balboa Park Station Area Plan from a vision to a reality, improving the area around the Balboa Park Station

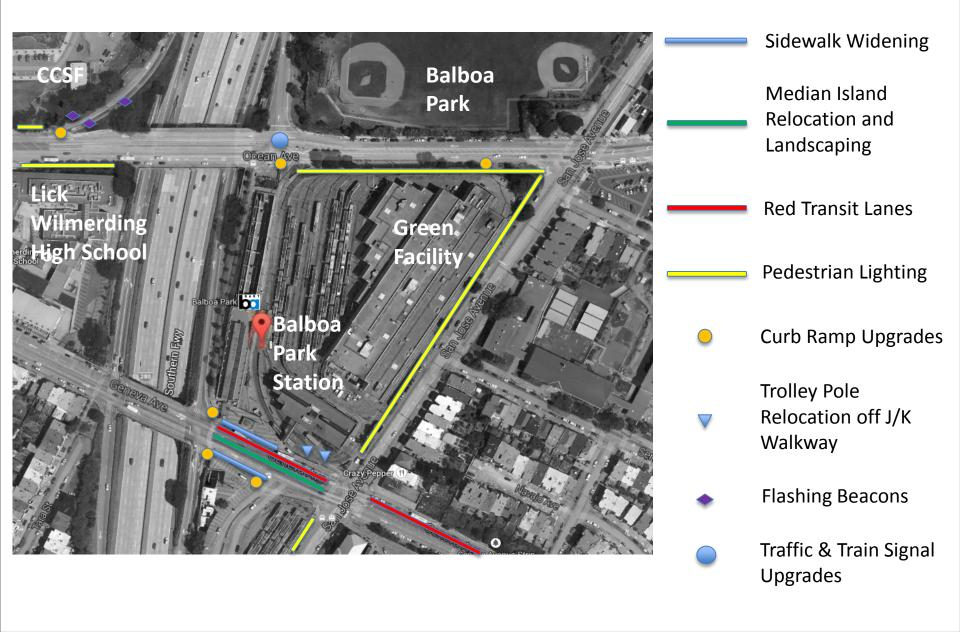
OBJECTIVE: To implement safety, accessibility, and transit improvements around the Balboa Park Station to enhance the customer experience in one of the regions busiest multimodal facilities



Project Scope



Project Overview Map





Geneva Ave Improvements



New Right Turn Pockets on westbound Geneva Ave at San Jose Ave and eastbound Geneva Ave at I-280-S on-ramp



New Transit Lanes on westbound Geneva Ave between Delano Ave and I-280-N on-ramp



Remove Stop at Delano Ave inbound and outbound



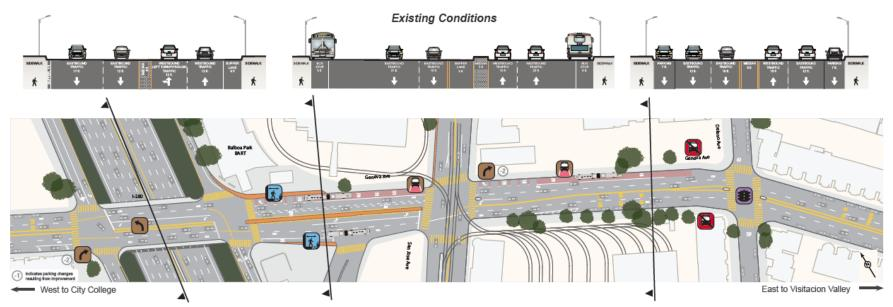
New Left Turn Pocket on westbound Geneva Ave onto I-280-S on-ramp



Widen Sidewalks at I-280 on/off-ramp



New Traffic Signal at Delano Ave (funded through a separate project)













California Fan palm (24" Box)



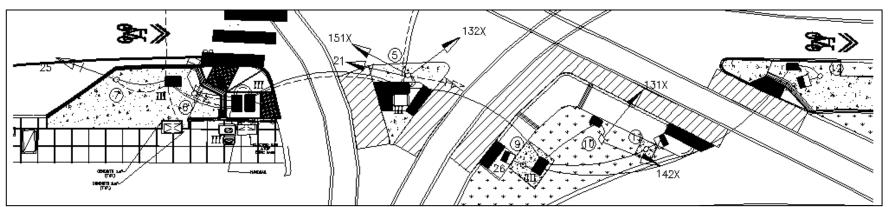


Ocean Ave Accessibility & Signal Upgrades

Between San Jose Avenue and I-280 Freeway

- Clears pedestrian path of travel
- Enhances accessibility
- Improves pedestrian safety by adding pedestrian signals and installing an enhanced crosswalk





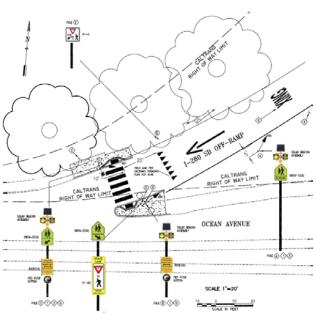


Ocean Ave/I-280 Southbound Off-Ramp Crossing

On the I-280 southbound ramp to Ocean Ave:

- Installing three flashing beacon heads
- Installing a pedestrian push button
- Upgrading two curb ramps and the sidewalk at the crossing of the ramp.







Relocation of Trolley Poles

The trolley poles inside the Green Light Rail Center at the Northwest corner of San Jose and Geneva Avenue will be relocated to improve accessibility of the walkway to the Muni station









Installation of Pedestrian Scale Lighting

Along the borders of the Balboa Park Station Area, pedestrian lighting will be installed to increase pedestrian and transit customer safety








Installation of Wayfinding Signs


Wayfinding signs will be installed to direct pedestrians to transit facilities in the area

- Thirteen 24" x 36" new signs will be installed on side streets leading to transit facilities.
- Signs will be the same design and size as those installed alongside the Balboa Park transit facility in 2013.







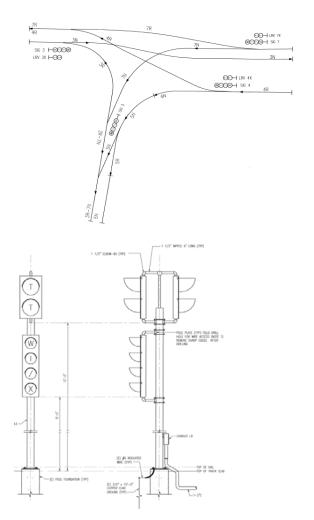




Ocean Avenue/I-280 Northbound On-Ramp Upgrades to the Train Signal System

- Improving service reliability by introducing transit signal priority
- Providing a smoother experience with Improved morning pull out







Project Schedule & Timeline

Began Detail Design	March 2014
Completed Detail Design	March 2015
Advertised Contract	April 2015
Awarded Contract	August 2015
Issue Notice to Proceed	November 2015 (Tentative)
Construction Complete	June 2016 (Tentative)



Transit Service Impacts

- During various phases of construction, bus stops will need to be relocated. Please keep an eye out for temporary bus stop relocation signs that will guide you to the new temporary bus stop location.
- While upgrading the train control and signaling system at Ocean and I-280 SB on ramp, there will be service changes needed to complete the work. We will inform transit riders as soon as the schedule is confirmed.



Construction Logistics

- Construction hours are generally from 9 a.m. to 3 p.m. Monday through Friday; however, late hours and weekend work may also be required to obtain a bigger window for construction.
- As with any construction project, some area impacts are expected. This
 may include some construction noise, dust, service changes, traffic and
 moving vehicles and equipment.
- SFMTA will consistently work with the community to minimize any disruptions and mitigate concerns.

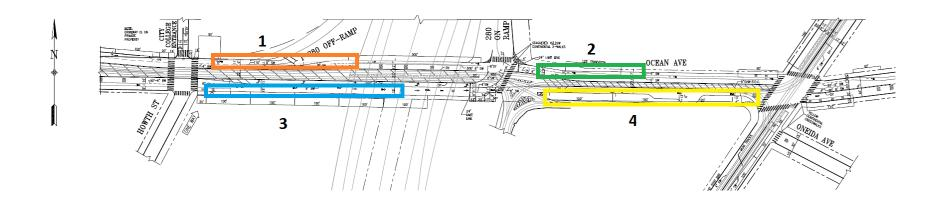


Parking and Traffic Impacts

- Driveway access for residents and businesses may be occasionally delayed by construction equipment. However, there will be access at all times
- Traffic detours may be needed. Electronic messaging boards will be used in affected areas to alert motorists and cyclists. Pedestrian detours will be posted and delineated around the construction zones
- At times, street parking may not be available in and around the construction sites

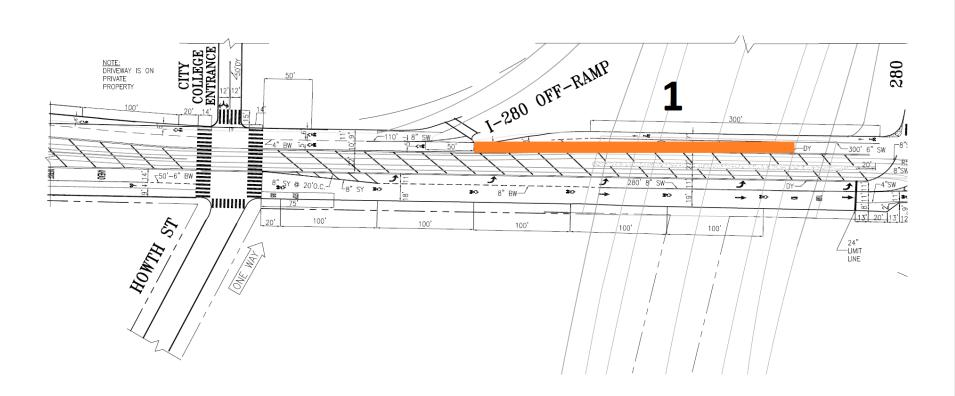


Ocean Ave



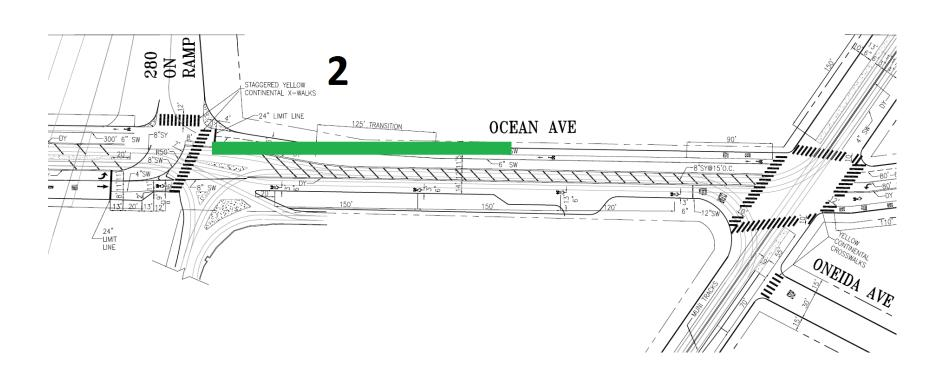


Ocean Ave (Area 1)



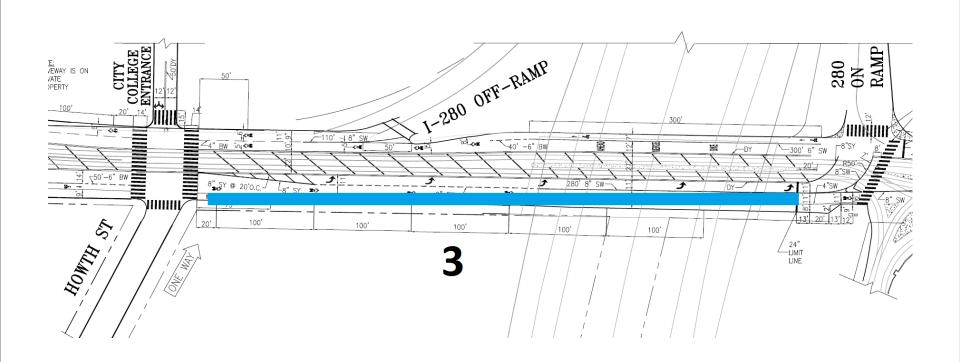


Ocean Ave (Area 2)



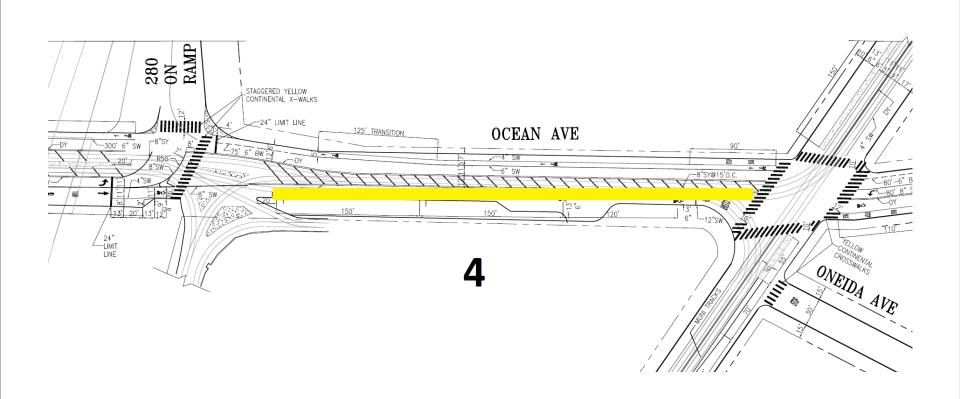


Ocean Ave (Area 3)



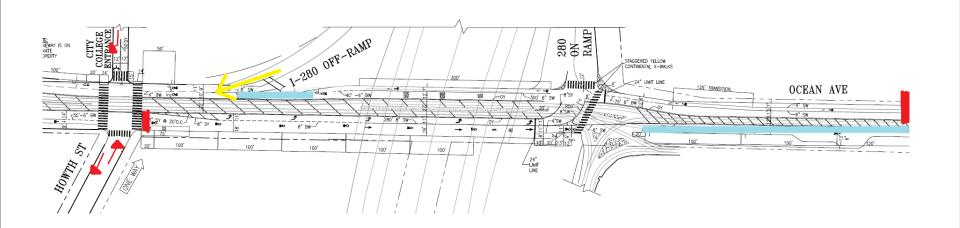


Ocean Ave (Area 4)



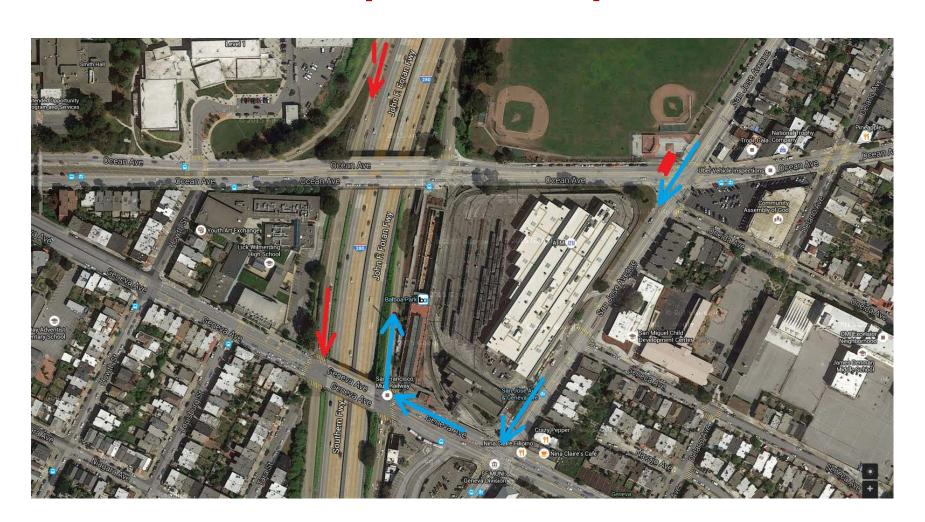


Ocean Ave



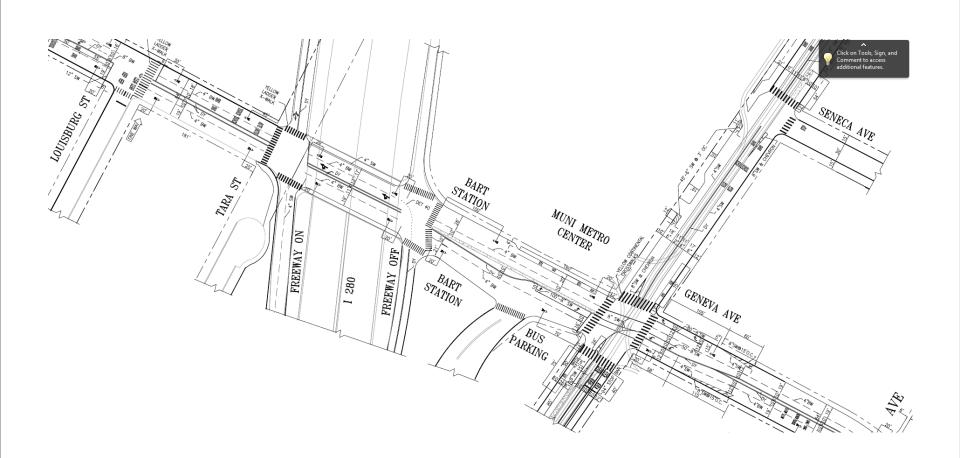


280 on-ramp & off-ramp Detour





Geneva Ave





In Collaboration with other City Agencies

















Questions?

Contact:

Cristina Padilla, Public Relations Officer Cristina.padilla@sfmta.com; 415.701.2474;

Daniel Padilla, Project Manager <u>Daniel.padilla@sfmta.com</u>; 415.701.5213

To receive regular project updates via email, please sign up at www.sfmta.com/BalboaParkArea