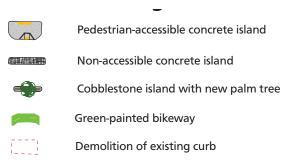
# **Central Embarcadero Safety Project** Draft Illustrated Plans (July 2025)

## Project Area Map and Cut Sheet Legend



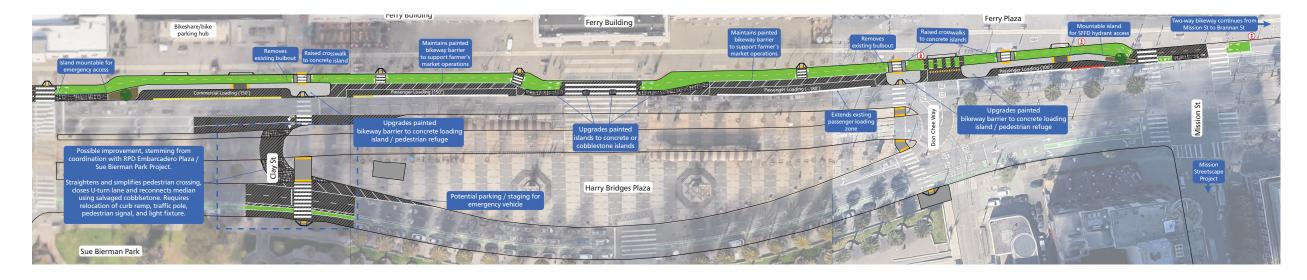
## **Project Elements Legend**



### Sheet 1: Broadway to Washington Street



Sheet 2: Washington Street to Mission Street

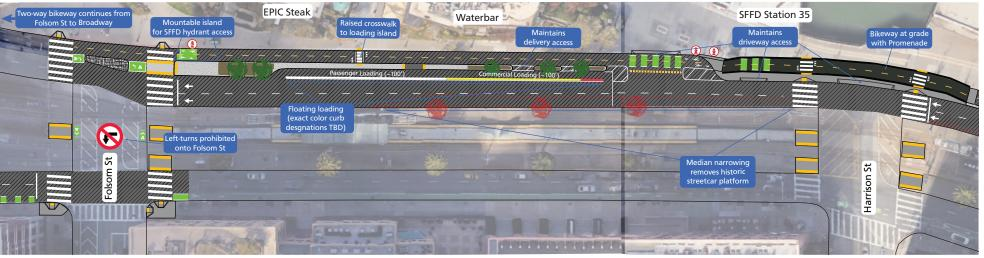


## FOR MORE INFORMATION Wisit: SFMTA.com/Embarcadero

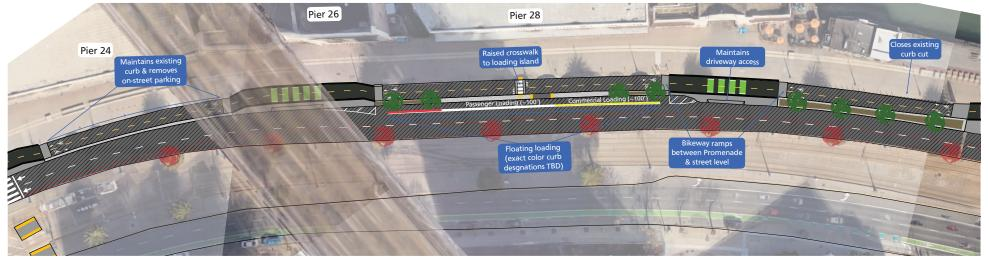
CONTACT US email: Embarcadero@SFMTA.com



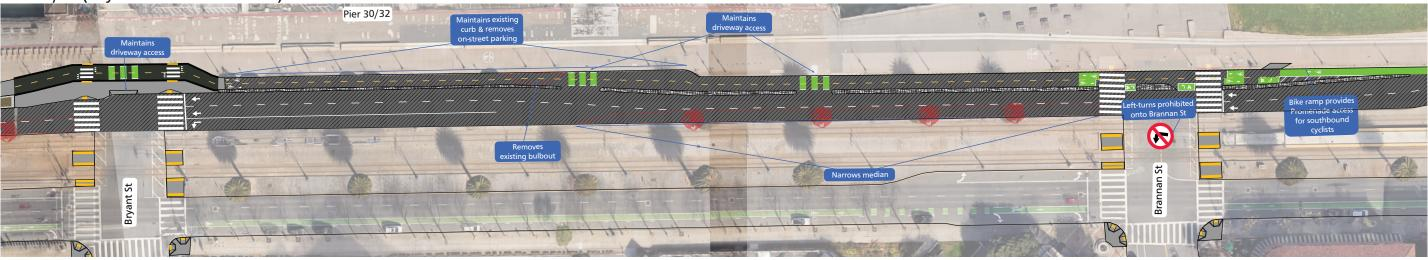
Sheet 3: Rincon Restaurant Zone (Folsom St to Harrison St)



Sheet 4: Piers 24-28 (Between Harrison St & Bryant St)



Sheet 5: Pier 30/32(Bryant St to Brannan St)



### FOR MORE INFORMATION visit: SFMTA.com/Embarcadero

### CONTACT US email: Embarcadero@SFMTA.com

### **Project Area Map and Cut Sheet Legend**



## **Project Elements Legend**

	Modify sidelkwalk/edge of promenade
	Pedestrian-accessible concrete island
	Non-accessible concrete island
÷	Cobblestone island with new palm tree
	Demolition of existing sidewalk/median, and associated removal of palm trees
	Promenade-level bikeway with detectable warning strip
	Repave roadway