

May 16, 2025 Engineering Public Hearing

https://sfmta.com/enghearing

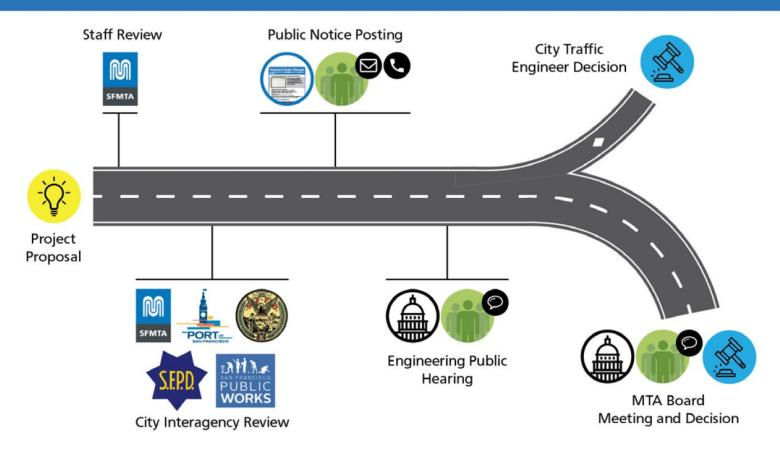
Conference Line: 1-415-523-2709

Conference ID: 836 632 456#

Please sign up to speak at SFMTA.com/ENGSpeakerCard

Proposed Street Changes

How does a proposed street change get approved?



https://www.sfmta.com/committees/engineering-public-hearings

Public Hearing Decision Posting

Results will be posted by 5 PM next Friday

https://sfmta.com/engineering

Past Meetings & Events for this Committee



Engineering Public Hearing Meeting, April 4, 2025

The Streets Division of the San Francisco Municipal Transportation Agency will hold an online public...



Select Meeting

Meetings

from List of Past

Mar Engineering Public Hearing Meeting, March 21, 2025

> The Streets Division of the San Francisco Municipal Transportation Agency will hold an online public...

Mar 7

21

Engineering Public Hearing Meeting, March 7, 2025

The Streets Division of the San Francisco Municipal Transportation Agency will hold an online public...

View All Past Meetings & Events→



May 16, 2025 Engineering Public Hearing

https://sfmta.com/enghearing

Conference Line: 1-415-523-2709

Conference ID: 836 632 456#

Please sign up to speak at SFMTA.com/ENGSpeakerCard

GENERAL PUBLIC COMMENT



Conference Line: 1-415-523-2709 (conference ID: 836 632 456#)

1. ESTABLISH – TOW AWAY, NO STOPPING ANYTIME

Portola Drive, north side, from Kensington Way to 270 feet easterly (Supervisor District 7) (Requires approval by the SFMTA Board) Michael Tsai, michael.tsai@sfmta.com





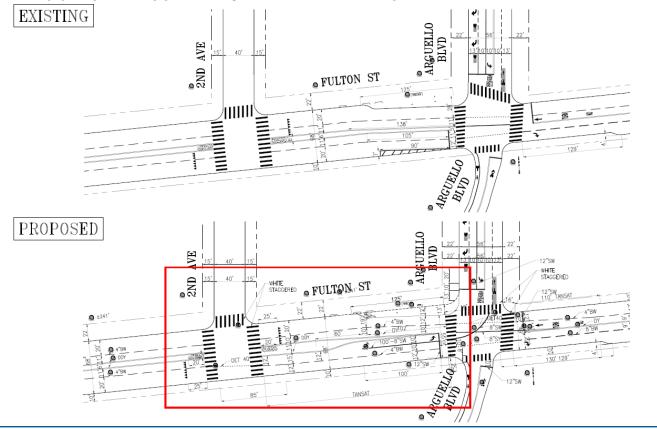


Conference Line: 1-415-523-2709 (conference ID: 836 632 456#)

2. ESTABLISH – TOW AWAY, NO STOPPING ANYTIME

Fulton Street, south side, from 100 feet to 240 feet west of Arguello Boulevard (removes 8 parking spaces) Fulton Street, north side, from 25 feet to 110 feet east of Arguello Boulevard (removes 4 parking spaces and restricts parking across 1 driveway)

(Supervisor District 1) (Requires approval by the SFMTA Board) Kevin Shue, kevin.shue@sfmta.com






Conference Line: **1-415-523-2709** (conference ID: 836 632 456#)

3. ESTABLISH – STOP SIGN

Panorama Drive, eastbound, at Twin Peaks Boulevard (Supervisor District 7) (Approvable by the City Traffic Engineer) Audrey Hollman, audrey.hollman@sfmta.com





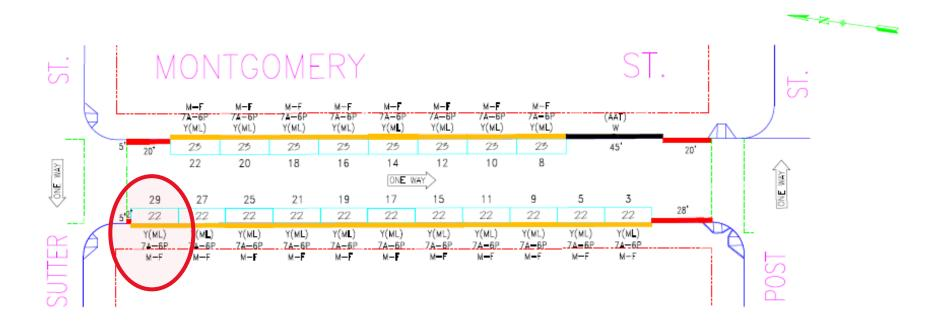


Conference Line: **1-415-523-2709** (conference ID: 836 632 456#)

4. RESCIND – YELLOW METERED ZONE, COMMERCIAL LOADING, 60-MINUTE TIME LIMIT, 7 AM TO 6 PM, MONDAY THROUGH FRIDAY

ESTABLISH – BLUE ZONE, ACCESSIBLE PARKING, AT ALL TIMES

Montgomery Street, west side, from 2 feet to 24 feet south of Sutter Street (Metered stall #29, 22-foot zone) (Supervisor District 3) (Approvable by the City Traffic Engineer) Adrienne Mau, adrienne.mau@sfmta.com



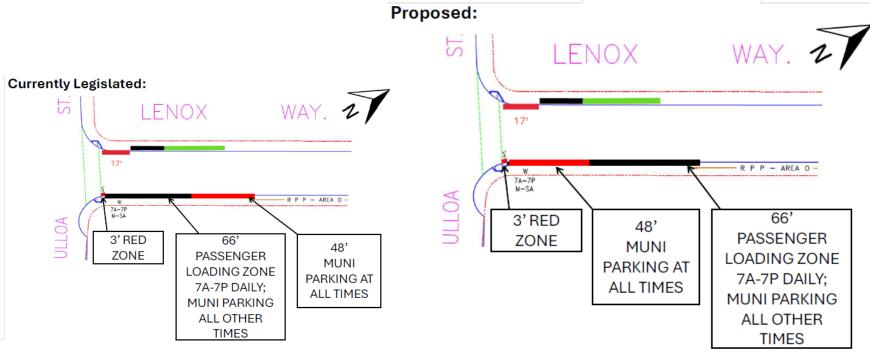


Conference Line: **1-415-523-2709** (conference ID: 836 632 456#)

5(a). ESTABLISH – TOW-AWAY, NO STOPPING ANY TIME, EXCEPT AUTHORIZED MUNI VEHICLES Lenox Way, east side, from 3 feet to 51 feet north of Ulloa Street

5(b). ESTABLISH – PASSENGER LOADING ZONE, 7 AM TO 7 PM, DAILY; TOW-AWAY, NO STOPPING, EXCEPT AUTHORIZED MUNI VEHICLES, ALL OTHER TIMES
Lenox Way, east side, from 51 feet to 117 feet north of Ulloa Street

(Supervisor District 7) (Requires approval by the SFMTA Board) Michael Tamin, michael.tamin@sfmta.com





Conference Line: **1-415-523-2709** (conference ID: 836 632 456#)

6. ESTABLISH – NO PARKING ANY TIME, EXCEPT BICYCLES

Wisconsin Street, west side, from 6 feet to 16 feet north of Coral Road (Supervisor District 10) (Approvable by the City Traffic Engineer) Grant Brokl, grant.brokl@sfmta.com





Conference Line: **1-415-523-2709** (conference ID: 836 632 456#)

7(a). RESCIND – YELLOW METERED ZONE, COMMERICAL LOADING, 30 MINUTE TIME LIMIT, 7 AM TO 6 PM, MONDAY THROUGH SATURDAY

11th Street, east side, from 15 feet to 75 feet south of Market Street [Currently, a Passenger Loading Zone at all times exists. Directive 6852 rescinded the Passenger Loading Zone on 1/29/25 and established a yellow metered zone for commercial loading (but has not been implemented)]

11th Street, east side, from 127 feet to 227 feet south of Market Street (Metered Stalls #25, #27, #29, and #31)

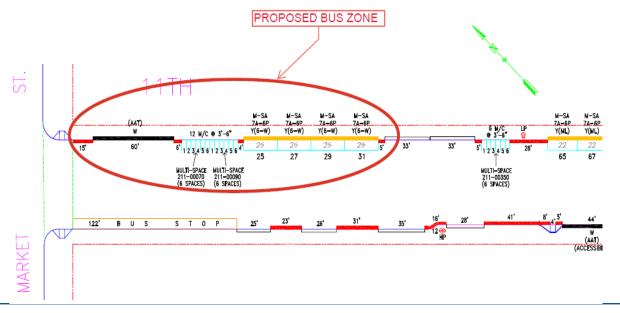
7(b). RESCIND - METERED MOTORCYCLE PARKING

11th Street, east side, from 81 feet to 123 feet south of Market Street (12 spaces)

7(c). ESTABLISH – BUS ZONE

11th Street, east side, from Market Street to 232 feet southerly

(Supervisor District 6) (Requires approval by the SFMTA Board) Ken Kwong, kenneth.kwong@sfmta.com





Conference Line: 1-415-523-2709 (conference ID: 836 632 456#)

8(a). ESTABLISH – RED ZONE

Steiner Street, west side, from 5 feet to 28 feet south of Grove Street northern crosswalk (23-foot zone, the rest of the intersection is already red zone)

8(b). ESTABLISH – NO PARKING ANY TIME, EXCEPT BICYCLES
Steiner Street, west side, from 2 feet to 20 feet south of Grove Street northern crosswalk

(Supervisor District 5) (Approvable by the City Traffic Engineer) Grant Brokl, grant.brokl@sfmta.com





Conference Line: 1-415-523-2709 (conference ID: 836 632 456#)

9(a). ESTABLISH – BUS ZONE

Hayes Street, south side, from 74 feet to 108 feet east of Masonic Avenue (removes 1 RPP parking space and restricts parking across 1 driveway; extends existing 74-foot bus zone by 34 feet)

Hyde Street, west side, from 123 feet to 163 feet south of Fulton Street (extends existing 80-foot bus zone by 40 feet to 120 feet total)

9(b). RESCIND – BUS ZONE

Hayes Street, south side, from Central Avenue to 78 feet westerly (retains 10 feet of daylighting; restores 3 RPP parking spaces)

9(c). ESTABLISH – TOW-AWAY, NO STOPPING ANY TIME

Hayes Street, north side, from 0 feet to 101 feet east of Masonic Avenue (removes 2 RPP parking spaces and restricts parking across 1 driveway)

9(d). ESTABLISH – FLAG STOP

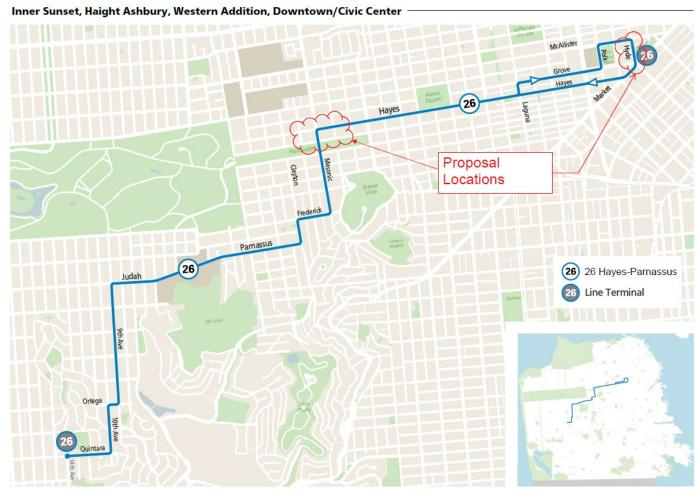
Hayes Street, westbound, at Masonic Avenue (relocated stop from farside bus zone to nearside curbside flag stop)

(Supervisor District 5) (Requires approval by the SFMTA Board) Kevin Shue, kevin.shue@sfmta.com, Michael Tamin, michael.tamin@sfmta.com



Conference Line: **1-415-523-2709** (conference ID: 836 632 456#)

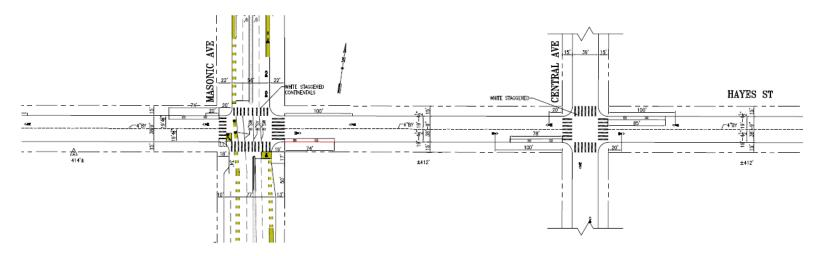
effective 6/21/2025



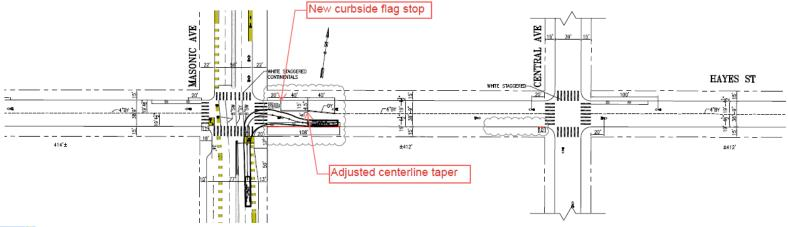


Conference Line: 1-415-523-2709 (conference ID: 836 632 456#)

EXISTING



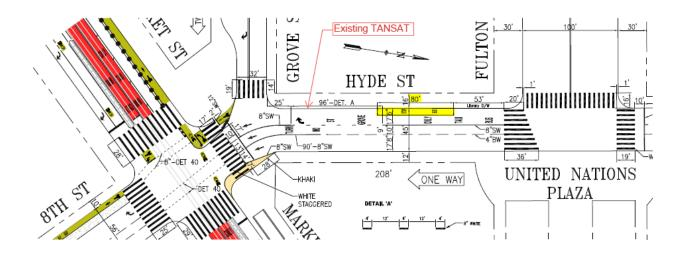
PROPOSED



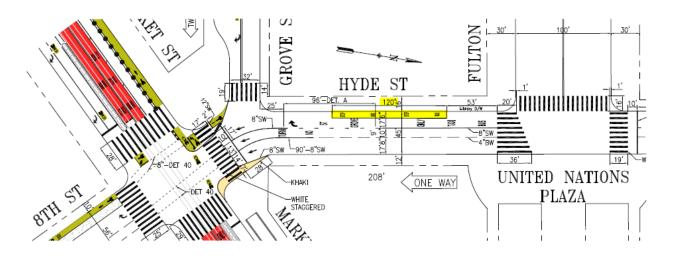


Conference Line: 1-415-523-2709 (conference ID: 836 632 456#)

EXISTING:



PROPOSED:





Conference Line: 1-415-523-2709 (conference ID: 836 632 456#)

10(a). RESCIND – PERMIT PARKING ONLY, AT ALL TIMES
ESTABLISH – BLUE ZONE, ACCESSIBLE PARKING, AT ALL TIMES
Dr. Carlton B. Goodlett Place, west side, from 20 feet to 41 feet north of Grove Street (Permit Space #49, 21-foot zone)

10(b). RESCIND – PERMIT PARKING ONLY, 6 AM TO 7 PM, MONDAY THROUGH FRIDAY ESTABLISH – GREEN ZONE, SHORT-TERM PARKING, 15-MINUTE TIME LIMIT, 6 AM TO 7 PM, MONDAY THROUGH SATURDAY Grove Street, north side, from 120 feet to 130 feet west of Dr. Carlton B. Goodlett Place (Permit Space #75, 10-foot zone)

10(c). RESCIND – PERMIT PARKING ONLY, 6 AM TO 7 PM, MONDAY THROUGH FRIDAY ESTABLISH – BLUE ZONE, ACCESSIBLE PARKING, AT ALL TIMES

Grove Street, south side, from 25 feet to 48 feet west of Dr. Carlton B. Goodlett Place (Permit Space #14, 23-foot zone)

10(d). ESTABLISH – YELLOW METERED ZONE, SIX-WHEEL COMMERCIAL LOADING, 30- MINUTE TIME LIMIT, AT ALL TIMES Grove Street, north side, from 37 feet to 107 feet east of Van Ness Avenue (70-foot zone)

10(e). RESCIND – BLUE ZONE, ACCESSIBLE PARKING, AT ALL TIMES
Van Ness Avenue, east side, from 17 feet to 36 feet north of Dr. Tom Waddell Place (19-foot zone)

10(f). ESTABLISH – WHITE ZONE, ACCESSIBLE PASSENGER LOADING, 5-MINUTE TIME LIMIT, AT ALL TIMES Van Ness Avenue, east side, from 10 feet to 67 feet north of Dr. Tom Waddell Place (57-foot zone)

10(g). RESCIND – YELLOW METERED ZONE, COMMERCIAL LOADING, 7 AM TO 6 PM, MONDAY THROUGH SATURDAY Grove Street, south side, from 92 feet to 114 feet east of Van Ness Avenue (22-foot zone)

10(h). ESTABLISH – YELLOW METERED ZONE, SIX-WHEEL COMMERCIAL LOADING, 30- MINUTE TIME LIMIT, 8 AM TO 6 PM, MONDAY THROUGH SATURDAY

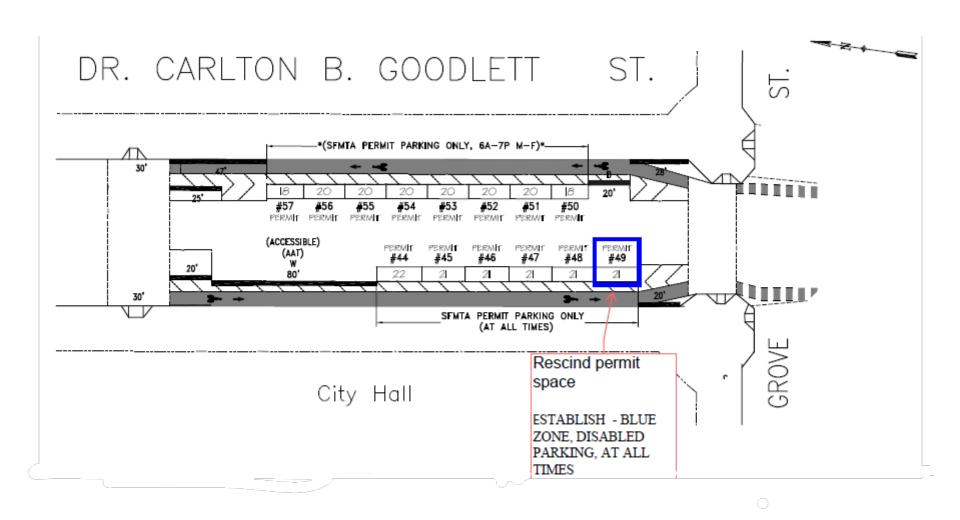
Grove Street, south side, from 92 feet to 117 feet east of Van Ness Avenue (25-foot zone)

10(i). RESCIND – PERMIT PARKING ONLY, 6 AM TO 7 PM, MONDAY THROUGH FRIDAY ESTABLISH – WHITE ZONE, ACCESSIBLE PASSENGER LOADING, 5-MINUTE TIME LIMIT, AT ALL TIMES Grove street, south side, from 117 feet to 177 feet east of Van Ness Avenue (Permit Spaces #93, #92, & #91, 60-foot zone)

(Supervisor District 5) (Requires approval by the SFMTA Board) Broderick Paulo, broderick.paulo@sfmta.com

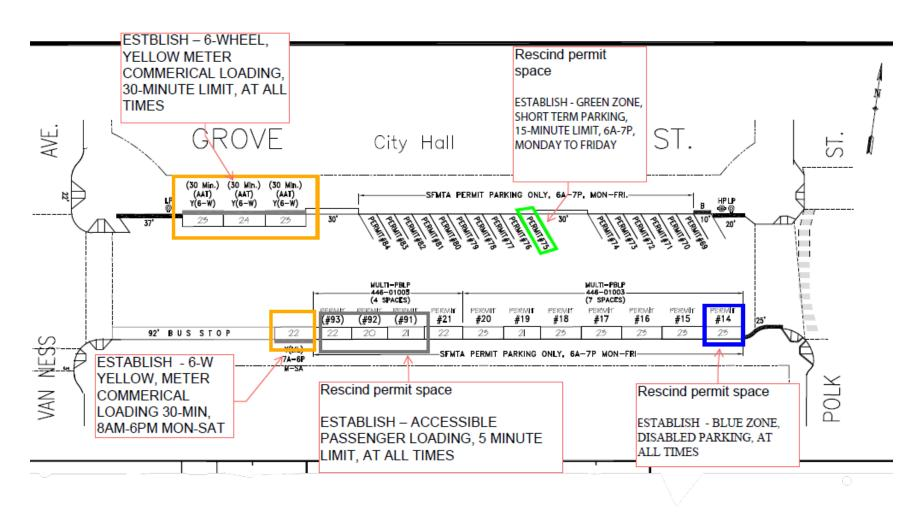


Conference Line: **1-415-523-2709** (conference ID: 836 632 456#)



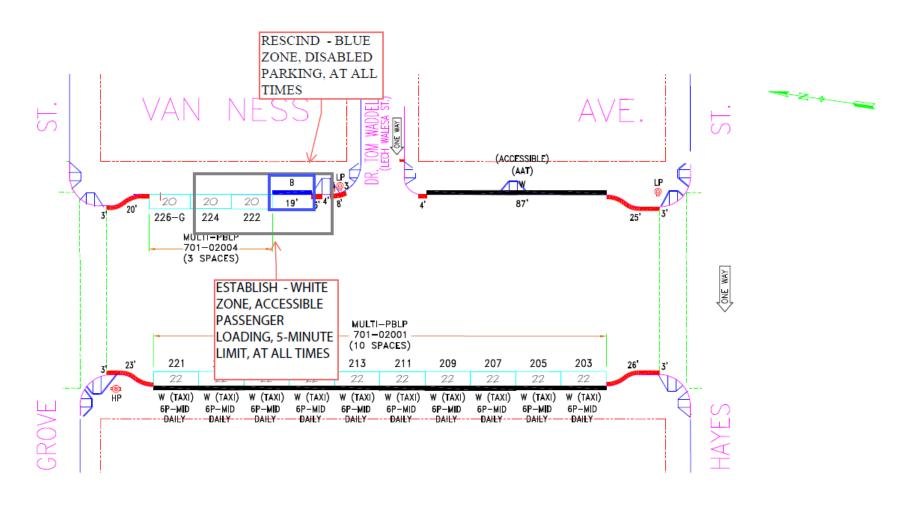


Conference Line: **1-415-523-2709** (conference ID: 836 632 456#)





Conference Line: **1-415-523-2709** (conference ID: 836 632 456#)





Conference Line: **1-415-523-2709** (conference ID: 836 632 456#)

11(a). RESCIND – UNMETERED MOTORCYCLE PARKING

ESTABLISH - RED ZONE

Scott Street, east side, from Grove Street northern crosswalk to 10 feet southerly

11(b). ESTABLISH - RED ZONE

Scott Street, east side, from Grove Street southern crosswalk to 2.5 feet northerly

11(c). ESTABLISH - UNMETERED MOTORCYCLE PARKING

Scott Street, east side, from 2.5 feet to 13 feet north of Grove Street southern crosswalk (10.5-foot zone for three motorcycle parking spaces)

11(d). ESTABLISH – NO PARKING ANY TIME, EXCEPT BICYCLES

Scott Street, east side, from 13 feet to 28 feet north of Grove Street southern crosswalk (15-foot bicycle corral)

(Supervisor District 5) (Approvable by the City Traffic Engineer) Grant Brokl, grant.brokl@sfmta.com

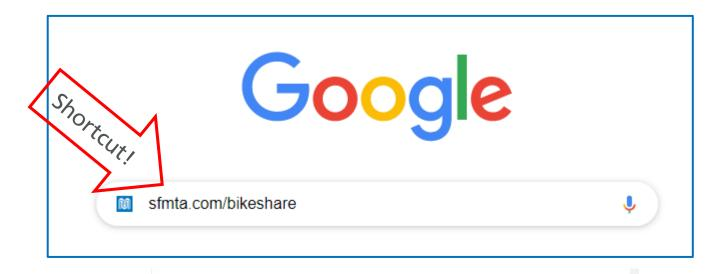




Conference Line: 1-415-523-2709 (conference ID: 836 632 456#)

Bikeshare The city's bikeshare network is expanding

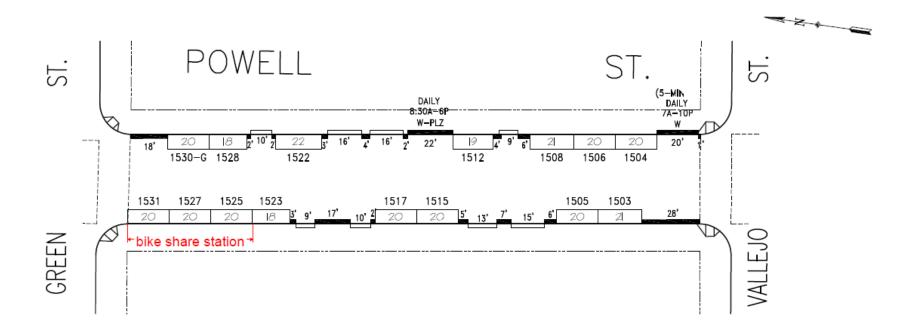
https://www.sfmta.com/getting-around/bike/bike-share



Quick Links

Overview | Equity | Bikeshare's Purpose | System Planning and Station Siting | Bay Area Bike Share Pilot | Stationless Bikeshare | Bikeshare Data

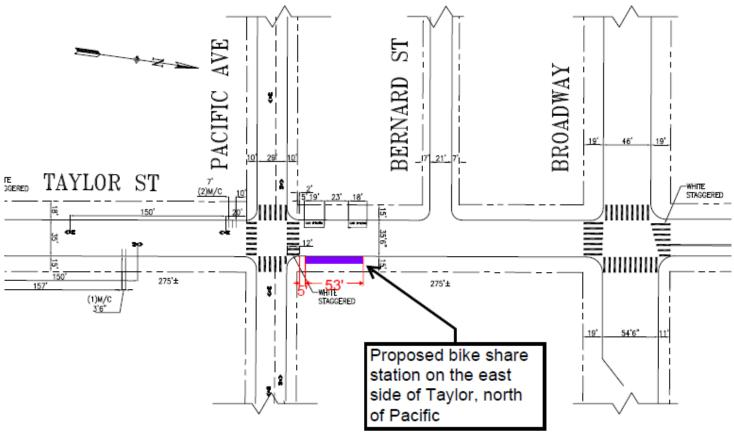
Powell Street, west side, from 5 feet to 58 feet south of Green Street (Supervisor District 3) (Approvable by the City Traffic Engineer) bikeshare@sfmta.com





Conference Line: **1-415-523-2709** (conference ID: 836 632 456#)

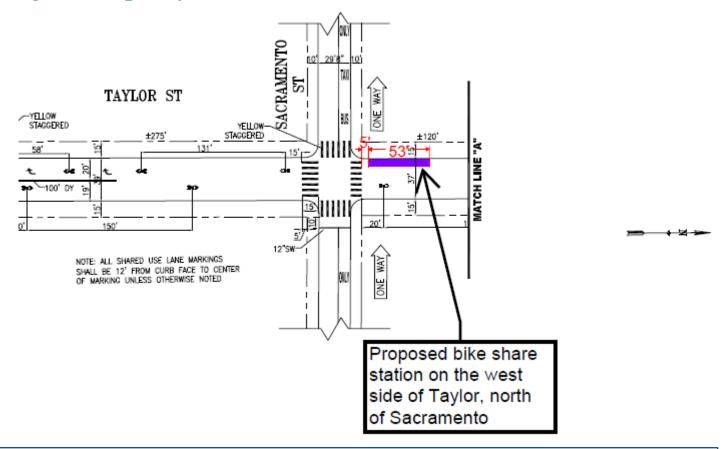
Taylor Street, east side, from 5 feet to 58 feet north of Pacific Avenue (Supervisor District 3) (Approvable by the City Traffic Engineer) bikeshare@sfmta.com





Conference Line: **1-415-523-2709** (conference ID: 836 632 456#)

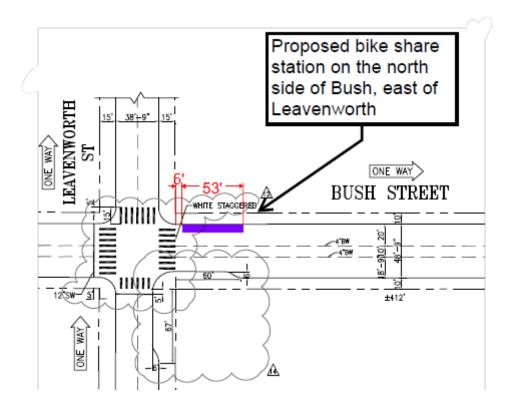
Taylor Street, west side, from 5 feet to 58 feet north of Sacramento Street (Supervisor District 3) (Approvable by the City Traffic Engineer) bikeshare@sfmta.com





Conference Line: **1-415-523-2709** (conference ID: 836 632 456#)

Bush Street, north side, from 5 feet to 58 feet east of Leavenworth Street (Supervisor District 3) (Approvable by the City Traffic Engineer) bikeshare@sfmta.com







Conference Line: **1-415-523-2709** (conference ID: 836 632 456#)

16(a). RESCIND – YELLOW METERED ZONE, SIX-WHEEL COMMERCIAL LOADING, 30 MINUTE TIME LIMIT, 7 AM TO 6 PM, MONDAY THROUGH FRIDAY

Sutter Street, south side, from Taylor Street to 60 feet westerly (Stalls #701, #703, and #705)

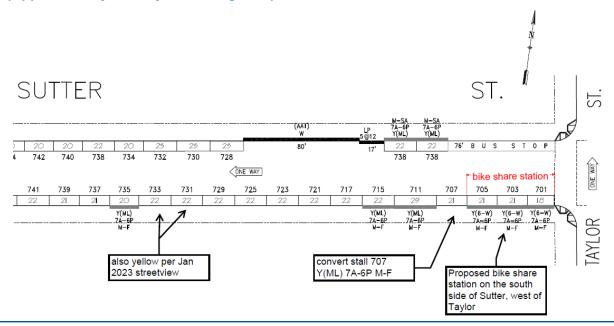
16(b). ESTABLISH – NO STOPPING, EXCEPT BICYCLES ESTABLISH – BIKE SHARE STATION

Sutter Street, south side, from 5 feet to 58 feet west of Taylor Street

16(c). ESTABLISH – YELLOW METERED ZONE, COMMERCIAL LOADING, 30 MINUTE TIME LIMIT, 7 AM TO 6 PM, MONDAY THROUGH FRIDAY

Sutter Street, south side, from 60 feet to 81 feet west of Taylor Street (Stall #707)

(Supervisor District 3) (Approvable by the City Traffic Engineer) bikeshare@sfmta.com





Conference Line: 1-415-523-2709 (conference ID: 836 632 456#)

PUBLIC COMMENT



Conference Line: **1-415-523-2709** (conference ID: 836 632 456#)

Public Hearing Decision Posting

Results will be posted by 5 PM next Friday

https://sfmta.com/engineering

Past Meetings & Events for this Committee



Engineering Public Hearing Meeting, April 4, 2025

The Streets Division of the San Francisco Municipal Transportation Agency will hold an online public...



Engineering Public Hearing Meeting, March 21, 2025

The Streets Division of the San Francisco Municipal Transportation Agency will hold an online public...



Engineering Public Hearing Meeting, March 7, 2025

The Streets Division of the San Francisco Municipal Transportation Agency will hold an online public...

View All Past Meetings & Events→

Select Meeting from List of Past Meetings





Next Engineering Public Hearing June 6, 2025

https://sfmta.com/enghearing

Conference Line: 1-415-523-2709

Conference ID: 836 632 456#