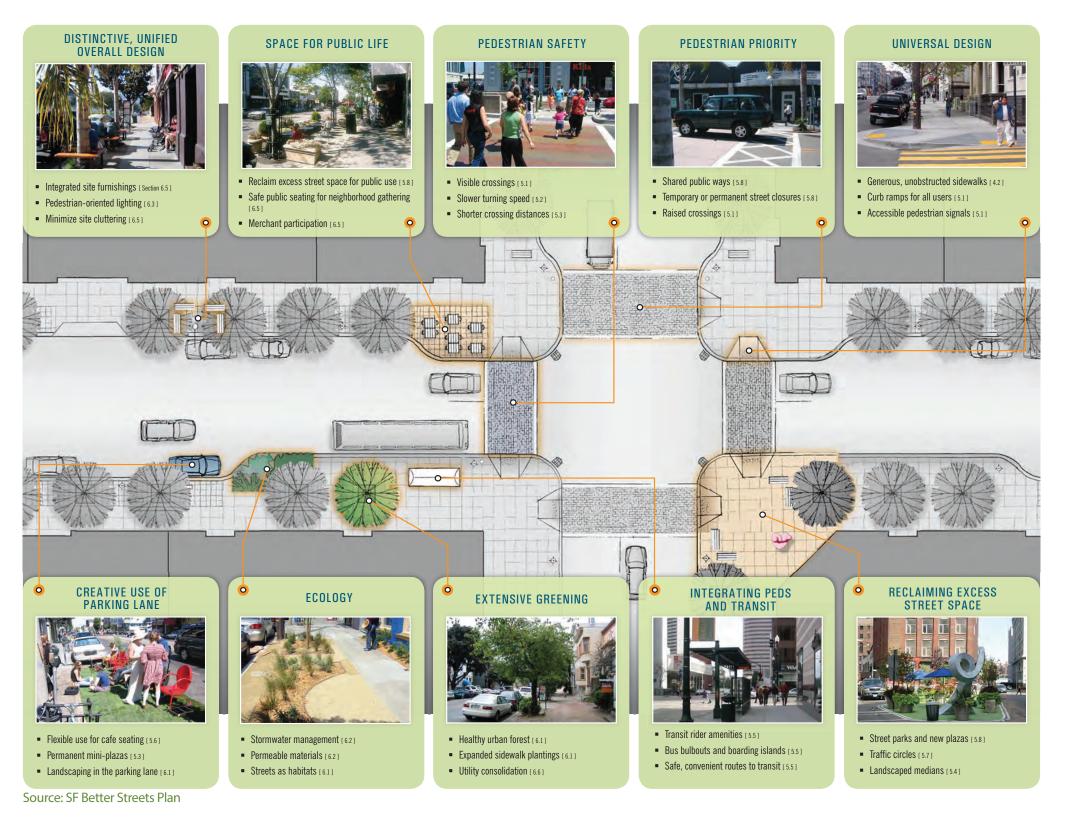
SAN FRANCISCO STREET POLICIES



TRANSIT FIRST POLICY - SF CITY CHARTER SECTION 8A.115

"DECISIONS REGARDING THE USE OF LIMITED PUBLIC STREET AND SIDEWALK SPACE SHALL ENCOURAGE THE USE OF PUBLIC RIGHTS OF WAY BY PEDESTRIANS, BICYCLISTS, AND PUBLIC TRANSIT."

- PUBLIC WORKS CODE 2.4.13

"... A PROJECT INVOLVING THE PLANNING, CONSTRUCTION, RECONSTRUCTION, OR REPAVING OF A PUBLIC RIGHT-OF-WAY, SUCH PROJECT SHALL INCLUDE ... TRANSIT, PEDESTRIAN, AND BICYCLE IMPROVEMENTS."

BETTER STREETS POLICY - SF ADMIN CODE SECTION 98

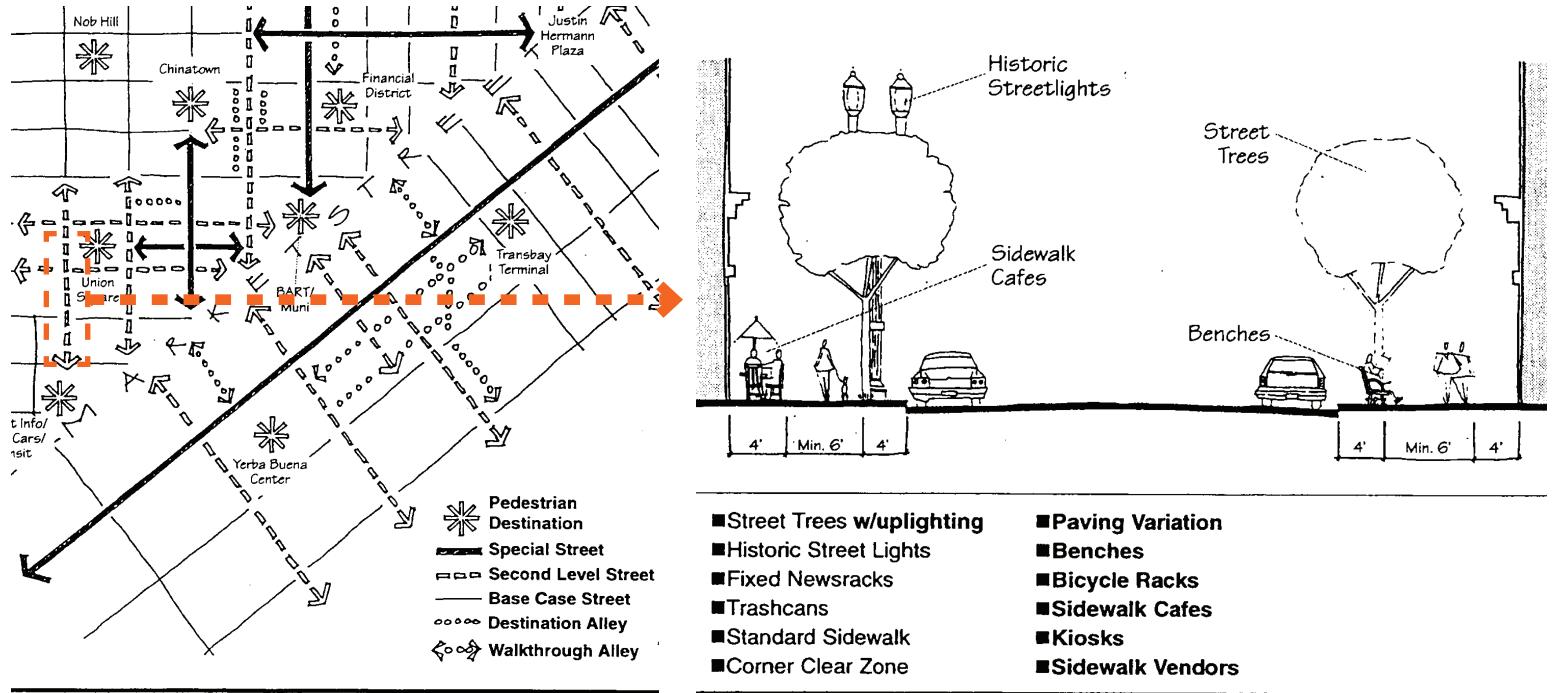
"... ALL CITY DEPARTMENTS SHALL COORDINATE THEIR VARIOUS DETERMINATIONS REGARDING THE PLANNING, DESIGN, AND USE OF PUBLIC RIGHTS - OF -WAY."





DOWNTOWN STREETSCAPE PLAN

ADOPTED JULY 13, 1995



Design Plan and Significant Pedestrian Destinations

Typical Second Level Street Diagram

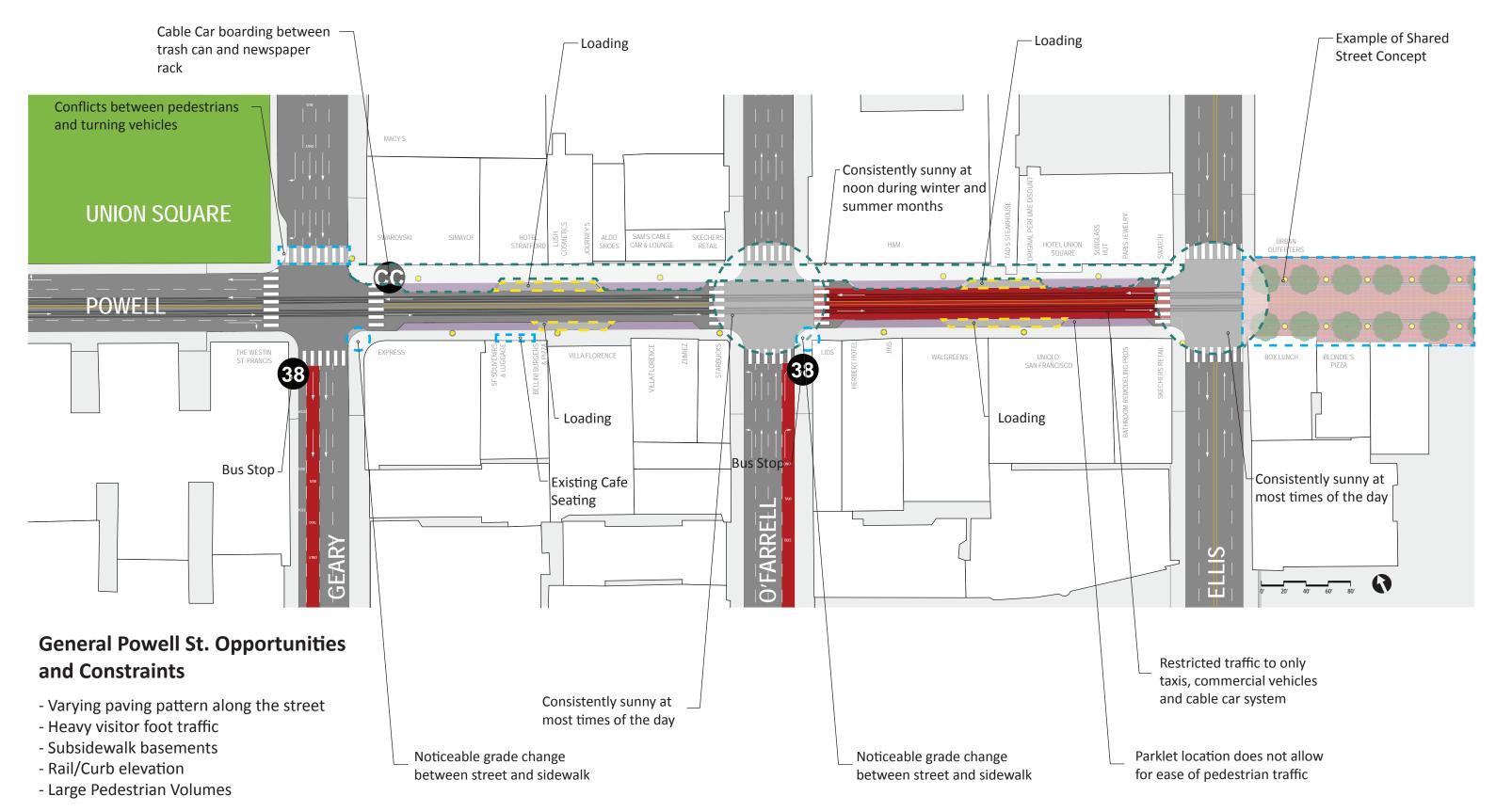


PROJECT CONSTRAINTS

- 1. SUB-SIDEWALK BASEMENTS
- 2. EXISTING CABLE CAR RAILS
- 3. CABLE CAR RIGHT OF WAY/ENVELOPE
- 4. ACCESSIBILITY
- 5. DRAINAGE
- 6. MAINTENANCE
- 7. VERTICAL ELEMENTS



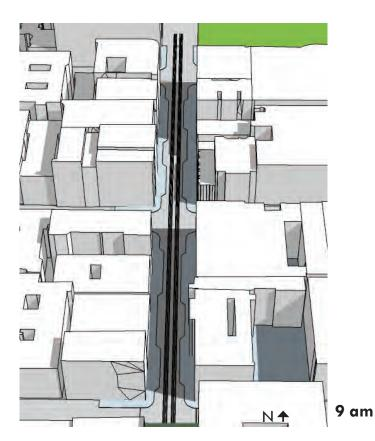
OPPORTUNITIES & CONSTRAINTS

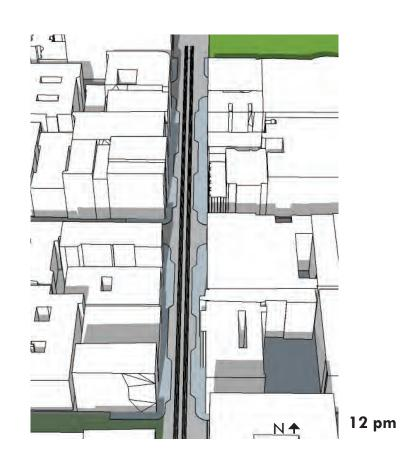


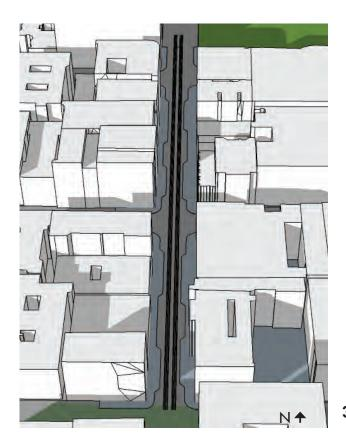


SUN-SHADE STUDY

Jan 15:



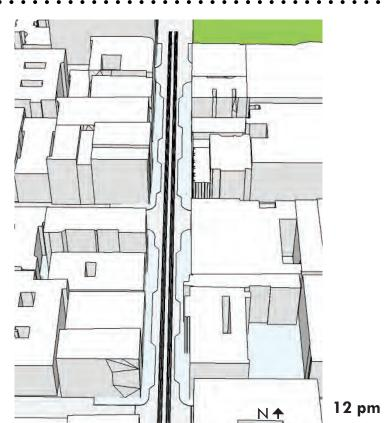


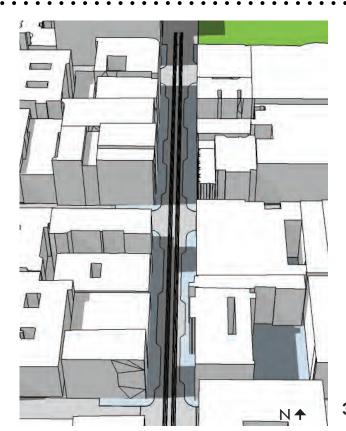


3 pm

July 15:







3 pm






TYPICAL STREETLIFE AND PAVING




CABLE CAR BOARDING AT O'FARRELL




EXISTING PARKLET



EXISTING CAFE ZONE




RED TRANSIT LANES



LOADING ZONES













EXISTING CONDITION: MARKET TO ELLIS



SECTION

