

POWELL STREETSCAPE IMPROVEMENT PROJECT

COMMUNITY MEETING 3
JULY 31,2017



MEETING AGENDA

INTRODUCTIONS

RECAP:

- PROCESS TO DATE
- PROJECT GOALS
- COMMUNITY MEETING TWO

PRESENT DESIGN ALTERNATIVES

GROUP DISCUSSION

FEEDBACK

NEXT STEPS



PROCESS TO DATE

1ST STAKEHOLDER MEETING - MAY 18TH

2ND STAKEHOLDER MEETING - JULY 10TH

MTA BOARD MEETING (PILOT REAUTHORIZATION) - JULY 18TH

3RD STAKEHOLDER MEETING - JULY 31ST

4TH STAKEHOLDER MEETING - AUGUST 28th

OPEN HOUSE - TBD

CONSTRUCTION START - EARLY 2021



PROJECT GOALS

- 1. CREATE AN ATTRACTIVE, INVITING PUBLIC SPACE BEFITTING THE STREET'S ICONIC STATUS AS THE VENUE FOR THE WORLD-FAMOUS SAN FRANCISCO CABLE CARS AND THE GATEWAY TO UNION SQUARE AND SAN FRANCISCO.
- 2. WIDEN THE SIDEWALKS, AS MUCH AS IS FEASIBLE WITHIN THE PHYSICAL CONSTRAINTS OF THE STREET, TO ACCOMMODATE THE LARGE NUMBER OF PEOPLE WALKING BETWEEN MARKET STREET AND UNION SQUARE.
- 3. IMPROVE UPON THE SAFETY ENHANCEMENTS FOR PEDESTRIANS, VEHICLES, AND THE CABLE CARS THAT HAVE BEEN PREVIOUSLY PILOTED ON THE STREET.
- 4. ENSURE THAT EVERY BUSINESS AND HOTEL ON POWELL STREET HAS SUFFICIENT ACCESS TO CARGO AND PASSENGER LOADING TO ACCOMMODATE THEIR NEEDS.



MEETING 2 RECAP

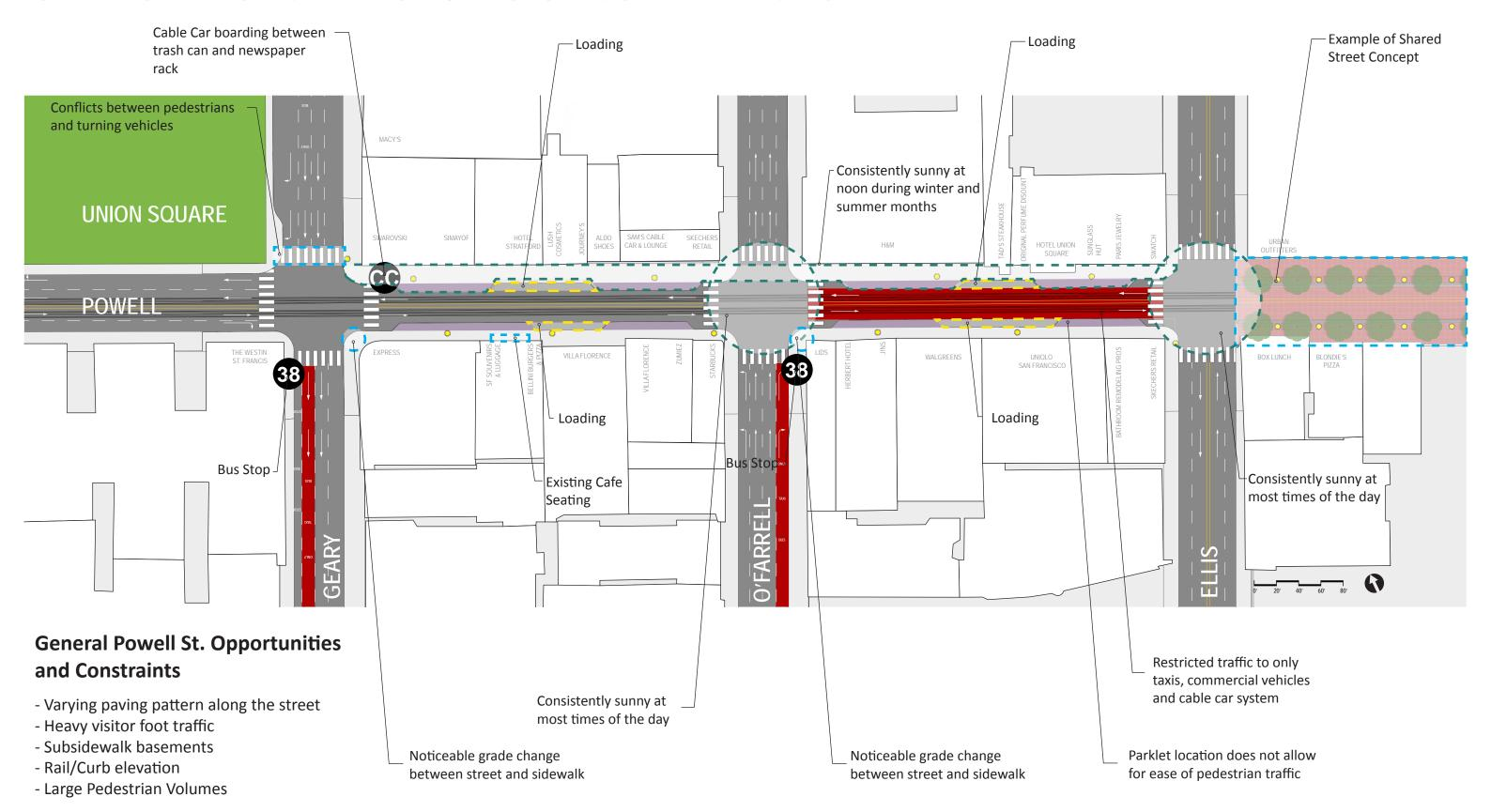
DESIGN CONSTRAINTS

EXISTING SECTIONS

DESIGN ACTIVITY RESULTS

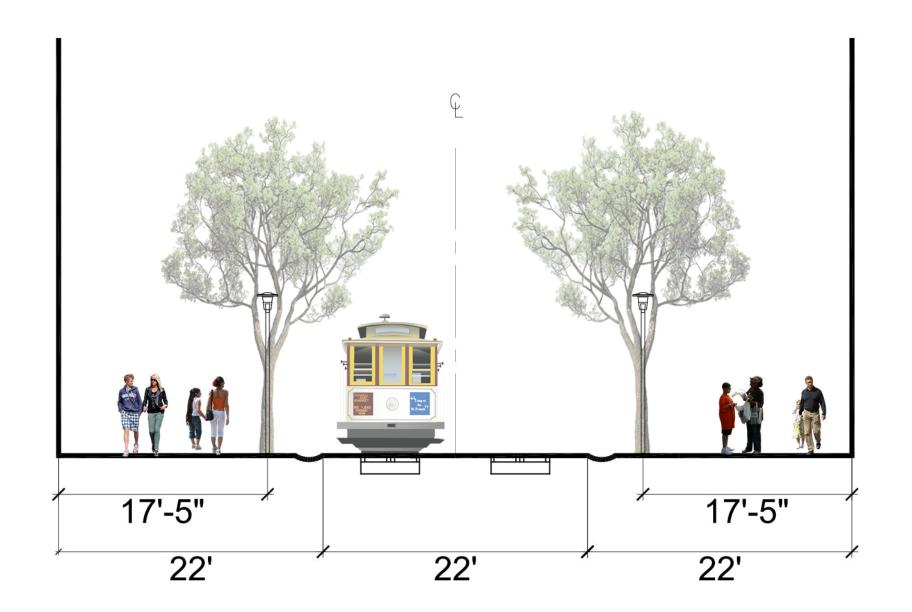


OPPORTUNITIES & CONSTRAINTS





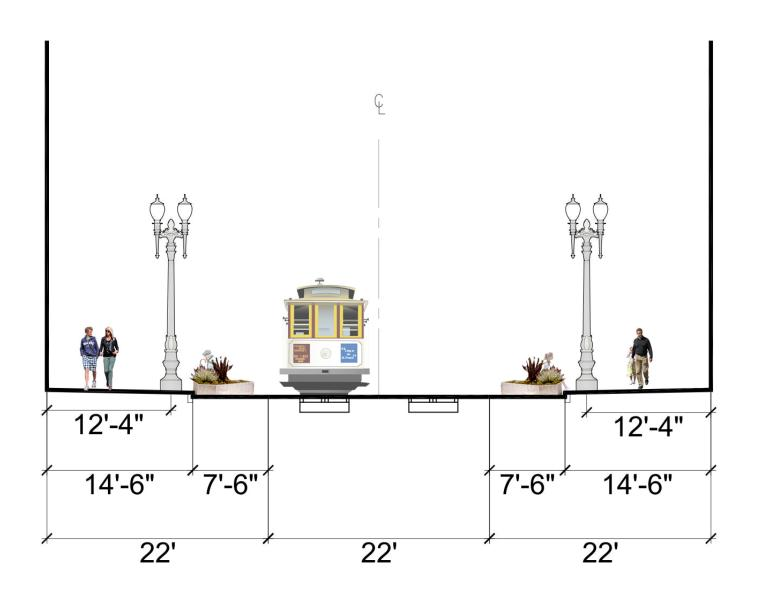
EXISTING CONDITION: MARKET TO ELLIS

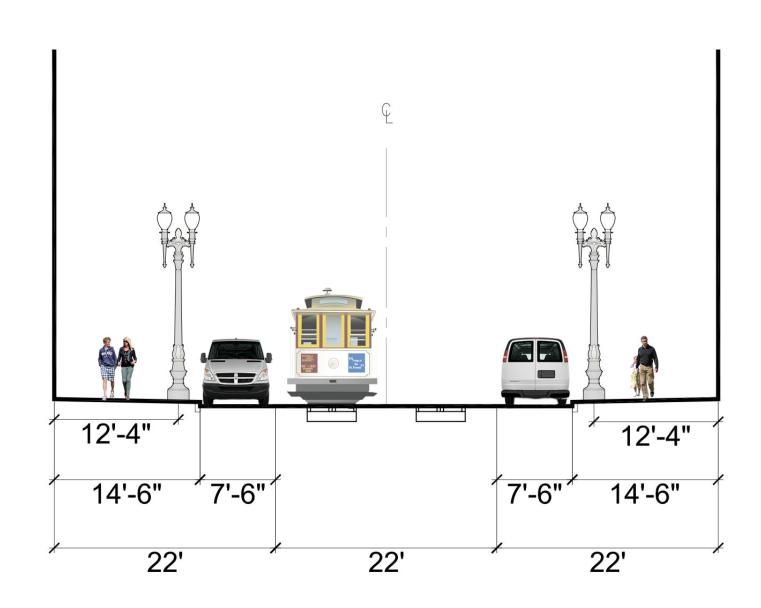


SECTION



EXISTING CONDITION: ELLIS TO GEARY





PARKLET

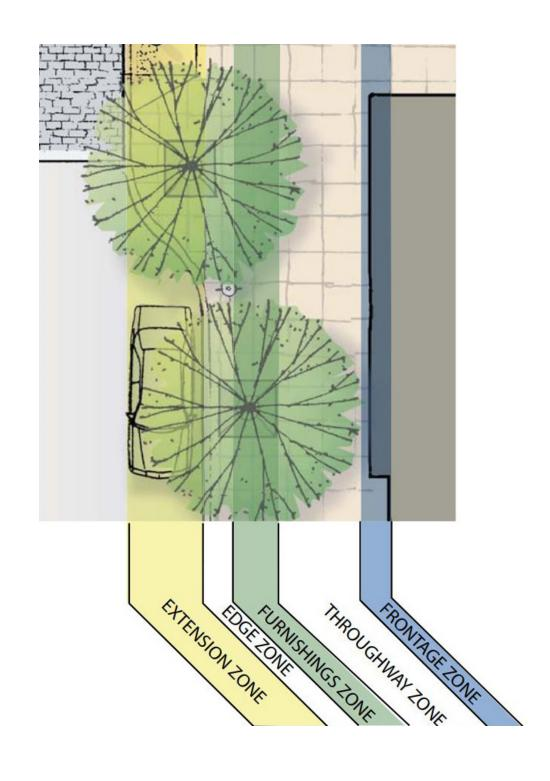
LOADING



MEETING 2 DESIGN ACTIVITY

A. THERE ARE **THREE PRIMARY ZONES TO INCLUDE** IN THE SIDEWALK:

- 1. **FRONTAGE**: OCCURS ALONG THE FACE OF THE BUILDING. MINIMUM 4' WIDE.
- 2. **THROUGHWAY**: PROVIDES UNOBSTRUCTED SPACE FOR PEDESTRIAN MOVEMENT. MINIMUM 9' WIDE.
- 3. **FURNISHINGS**: ACCOMMODATES NECESSARY FIXTURES AND FURNISHINGS. MINIMUM. 4' WIDE.
- B. THE HISTORIC GOLDEN TRIANGLE LIGHTS MAY BE MOVED.
 HOWEVER, TO AVOID BASEMENT CONFLICTS, THEY CAN ONLY BE
 MOVED AWAY FROM THE BUILDINGS RELATIVE TO THEIR EXISTING
 LOCATIONS.
- C. THE VEHICULAR CLEARANCE ZONE (TRACKWAY) MUST BE KEPT CLEAR OF ANY VERTICAL ELEMENTS OR PEDESTRIAN USES.



MEETING 2 DESIGN ACTIVITY







MEETING 2 DESIGN ACTIVITY TABLE SUMMARIES

TABLE 1

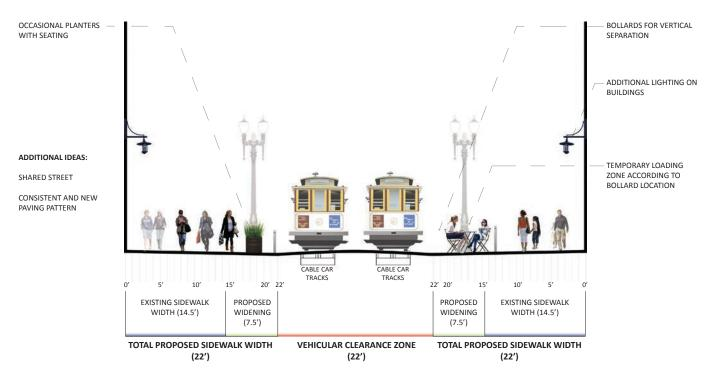


TABLE 2

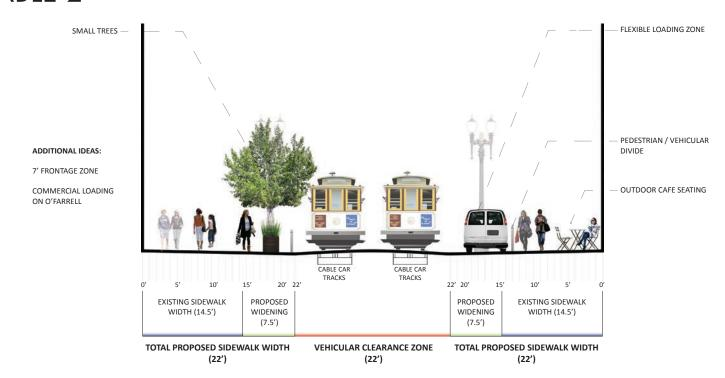


TABLE 3

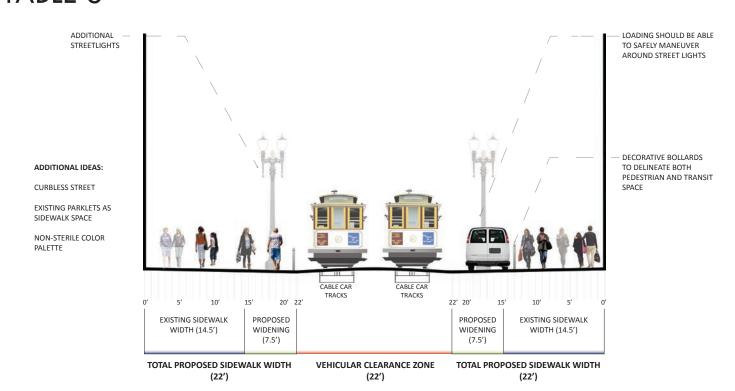
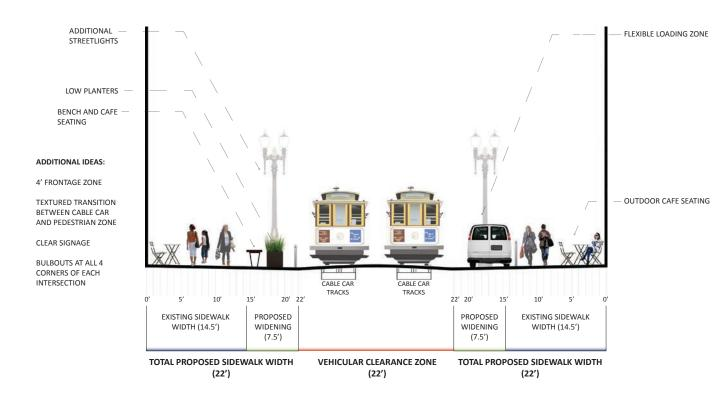


TABLE 4





ADDITIONAL COMMENTS

INCORPORATE SAFE SEATING / CONSIDER SAFETY NEAR TRACKS

RAISED PLANTERS TO ADD GREENERY

BULB-OUTS AT CROSS STREETS

MATERIAL SELECTION WITH PAVING AS IMPORTANT FACTOR

MAXIMIZE USABLE SPACE BY MINIMIZING VERTICAL ELEMENTS

CONSIDER LOADING RESTRICTIONS

