

The Great Highway

JOINT HEARING | REC PARK COMMISSION + SFMTA BOARD | JUNE 10, 2021

Today's Discussion

RPD and SFMTA seek early input on exploring next steps for the Great Highway

- **1. Current Conditions**
- 2. Open Space Opportunity
- 3. Transportation and Traffic Impacts
- 4. Future Opportunities

The Great Highway Today

Great Highway | SFMTAB + RPC | 6/10/2021

- 4-lane roadway of through-only traffic along Ocean Beach from Skyline Blvd to Land's End
- Must contend with climate change and sea-level rise impacts in the short- and long-term



Great Highway | SFMTAB + RPC | 6/10/2021

Dynamic Western Shoreline



Adapting for the Coastal Environment

CURRENT CONDITIONS

- Extension closes to cars in 2023 due to erosion
- Roadway closes for sand removal 27 days a year on average



Stretch of southbound lanes closed due to erosion. Mar 2012. Paul Chinn/The Chronicle

Car-Free During the COVID-19 Crisis



- Roadway closed to vehicles as emergency action in April 2020 from Lincoln Way to Sloat Blvd
- Created 17 acres

 (2 miles) of safe and accessible open space for active, all-ages recreation

adidas **Open Space Opportunity**

Rec & Park

Mission

- Recreation and beautiful parks
- Preserve the environment for everyone

Vision

- Inspiring a more livable city for all, connect us to play, nature, and each other
- Opportunity to create new parks

Strategies

- Keep today's parks safe, clean, & fun
- Build the great parks of tomorrow
- Develop more parks to address population growth





Unlocking Opportunities



Understand the Great Highway beyond traffic management

- Prioritize people
- Equitable access
- Inclusive coastal experiences
- Variety of recreation
- Climate adaptation
- Neighborhood needs
- Placemaking

Transforming Public Space


OPEN SPACE OPPORTUNITY



Great Highway | SFMTAB + RPC | 6/10/2021

Joining a Global Conversation

OPEN SPACE OPPORTUNITY



Great Highway | SFMTAB + RPC | 6/10/2021

Joining a Global Conversation

OPEN SPACE OPPORTUNITY



Connecting Westside Open Spaces

- The key connection to creating a continuous park network
- Integrates seamlessly with bike and pedestrian networks to expand safe access
- Completes a car-free route from the Ferry Building to the SF Zoo



Filling a Recreation Need

OPEN SPACE OPPORTUNITY



Great Highway's paved, linear space would be a unique venue in the area for **all sorts of activities**

Image: Image

Note: Additional open space amenities are available at SF State, including walking paths, passive spaces and a swimming pool

Weeks

Dav

Davs

Popular People Space

- 126,000 monthly visitors on average
- Protests, small gatherings, pop-up public art and music
- Community stewardship



Photo via Karl Mondon, Mercury News

Achieving our Citywide Goals

OPEN SPACE OPPORTUNITY



Pedestrian and

Bike Connections



Safe Streets to Run, **Roll and Stroll**



Free, Family-Friendly Recreation



Access to Nature

and the Coastline





Biodiversity, Climate Public Health and Stewardship








Transportation Network

Great Highway | SFMTAB + RPC | 6/10/2021

SFMTA

Strategic Plan Goals

- **Goal 1:** Create a safer transportation experience for everyone.
- **Goal 2**: Make transit and other sustainable modes of transportation the most attractive and preferred means of travel.
- **Goal 3:** Improve the quality of life and environment in San Francisco and the region.



TRANSPORTATION NETWORK



Great Highway | SFMTAB + RPC | 6/10/2021



TRANSPORTATION NETWORK



Problem

 Cut-Through Traffic On Lower Great Highway



Solution

28 Speed Cushions +
 1 Speed Table



TRANSPORTATION NETWORK

Problem

 Speeding on Lower Great Highway

Solution

 Deployment of San Francisco Police Department Traffic Division



Problem

• Double Parking

Solution

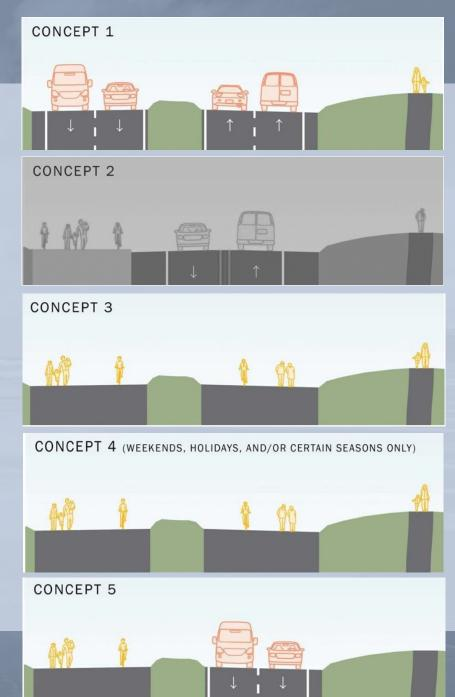
 Deployment of SFMTA Parking Control Officers



SFCTA D4 Mobility Study



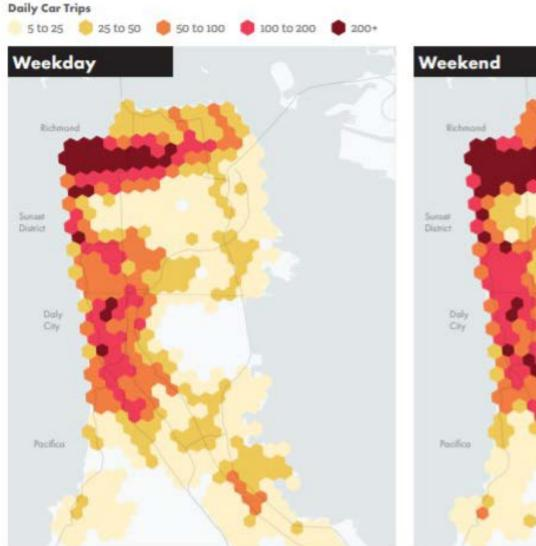
- Study of long-term future of Great Highway
 - 5 concepts considered
- Operational & capital costs analysis
- 2 town hall meetings & public survey
- Over 50% supported a full closure
 - Nearly 4,000 responses
 - 95% from San Francisco residents



Origins and Destinations of Trips

TRANSPORTATION NETWORK

Origins & destinations of Great Highway car trips (pre-COVID)



Pre-COVID, the Great Highway served:

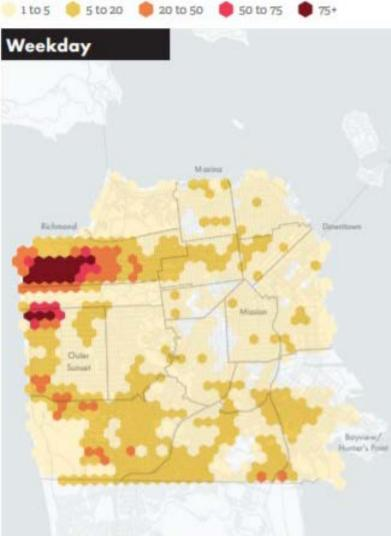
- 17,000 car trips per weekday
- 19,000 car trips per weekend

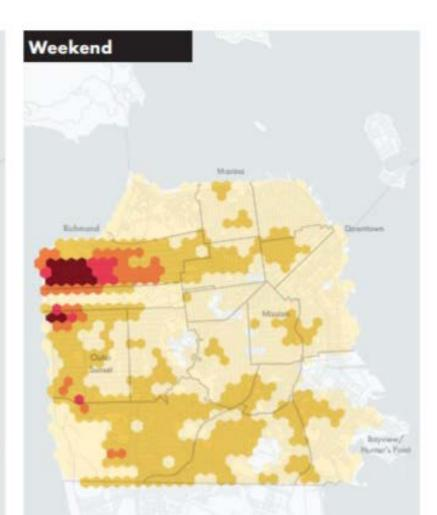
Where did Great Highway drivers live?

TRANSPORTATION NETWORK

Home locations of San Francisco Great Highway drivers

San Francisco Residents





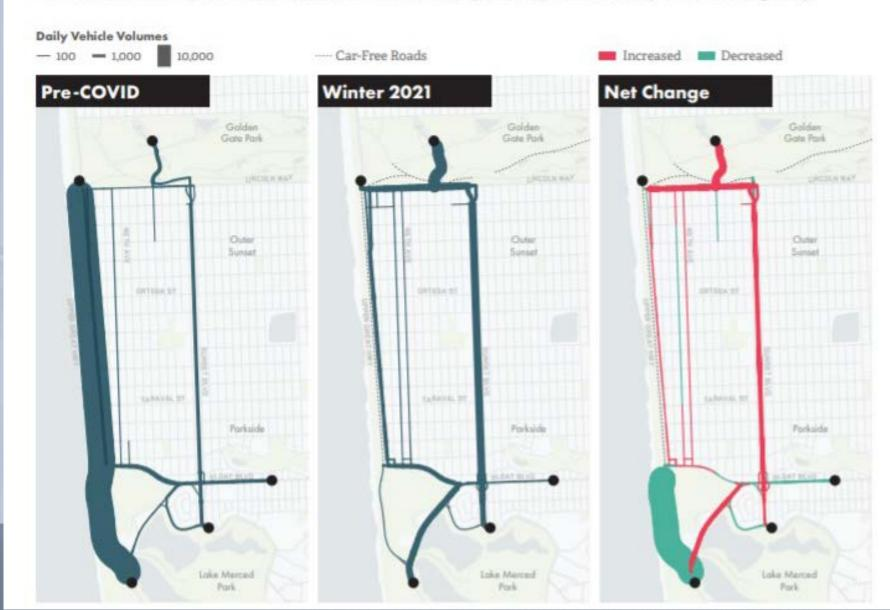
Pre-COVID, the Great Highway served:

- 7,800 residents per day
- 4 of 10 lived in the Richmond

Weekday Trip Diversions & Closure

TRANSPORTATION NETWORK

Vehicle volumes on north-south routes between roads primarily connected by the Great Highway



Weekday Pre-COVID Volumes

TRANSPORTATION NETWORK

Weekday Vehicle Volumes

Daily Vehicle Volumes — 1,000 10,000 50,000



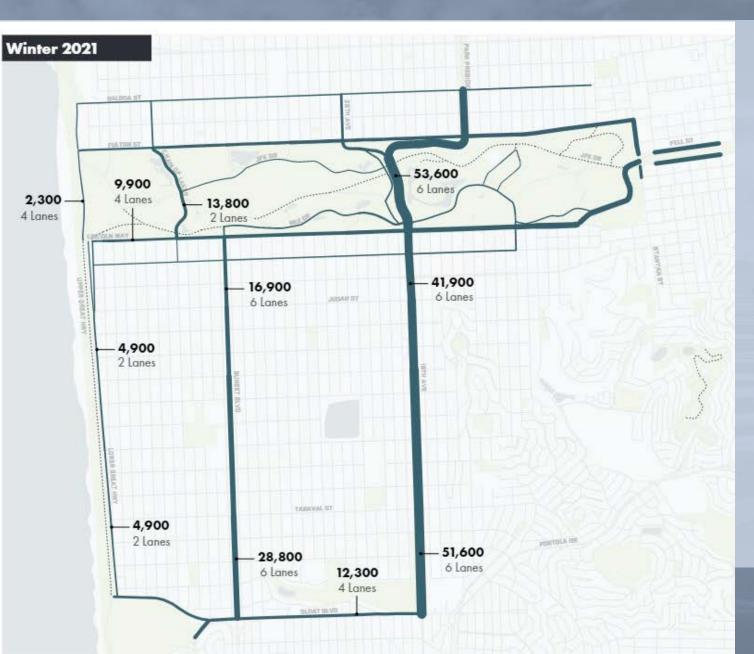
Weekday Winter 2021 Volumes

TRANSPORTATION NETWORK

Weekday Vehicle Volumes



······ Car-Free Roads



Change in Weekday Vehicle Volumes

TRANSPORTATION NETWORK

Weekday Vehicle Volumes



50,000

..... Car-Free Roads

Change from Pre-COVID to Winter 2021

Increased

Decreased



Change in Weekend Vehicle Volumes

TRANSPORTATION NETWORK

Weekend Vehicle Volumes

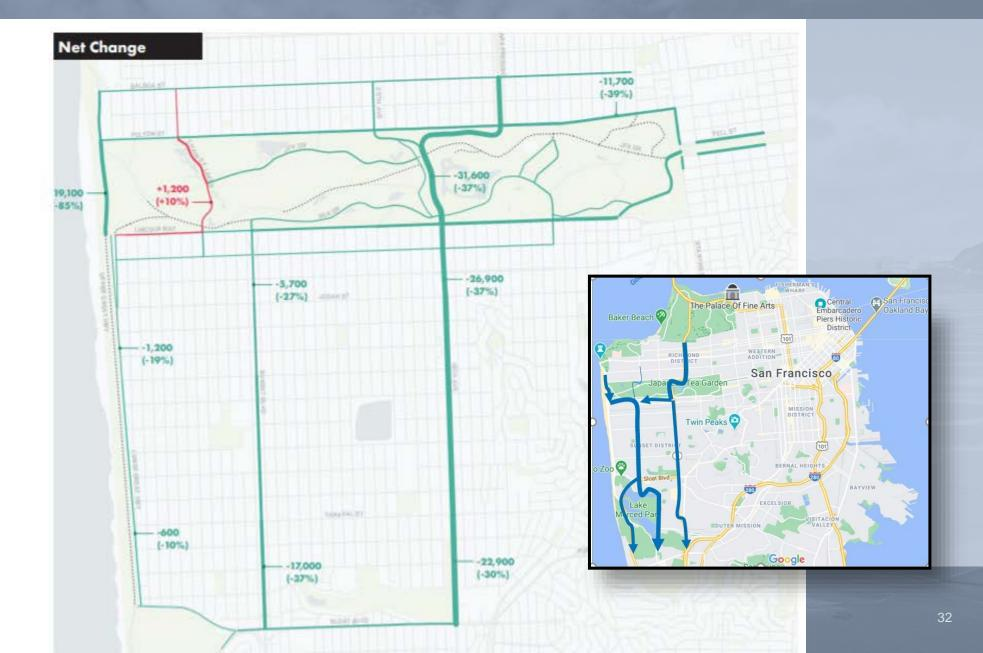


······ Car-Free Roads

Change from Pre-COVID

Increased

Decreased



Solutions / Improvements

TRANSPORTATION NETWORK



Future Opportunities

Great Highway | SFMTAB + RPC | 6/10/2021

FUTURE OPPORTUNITIES

Still Learning

- Ongoing analysis gives insight under unique pandemic conditions
- But do not know impacts and benefits with full activity
- As we re-emerge, will need to re-evaluate
 - The value the Great Highway would provide as open space
 - The **impacts** it would have, especially on circulation
 - Community opinions and concerns



Possibilities to Explore

FUTURE OPPORTUNITIES

Footprint

• Full or partial roadway, Great Highway Extension, evaluation area

Timing

• Full-time, seasonal, weekend

Duration

• Evaluation time, preparing for next steps

Evaluation Criteria

• Open space, street conditions, accessibility, and emergency response



Community Engagement



- Outreach for broad and diverse engagement using a multilingual approach
- Community meetings and open houses
- Focus groups to discuss stakeholder experiences, opportunities and challenges
- Partnership with disabled community
- SFMTA CAC and PROSAC
- Trying things out on the ground
- Site walks
- Surveys and online outreach

Moving Forward Together

FUTURE OPPORTUNITIES

SPRING 2021	SUMMER 2021		FALL 2021
Gather Information	Explore Possibilities	Prepare Recommendation	Move Forward • Propose pilot to Rec Park Commission & MTA Board
 Today's hearing D4 Mobility Great Highway Evaluation (June 22) Westside Operations Analysis 	 Community outreach Explore activations Explore joint stewardship (NPS, PUC, PW) Traffic interventions 	 MTA CAC and PROSAC 	
			Decide Propose pilot to
			Board of Supervisors <i>OR</i> Return to a 4-lane road after emergency

