

April 21, 2023 Engineering Public Hearing

https://sfmta.com/enghearing

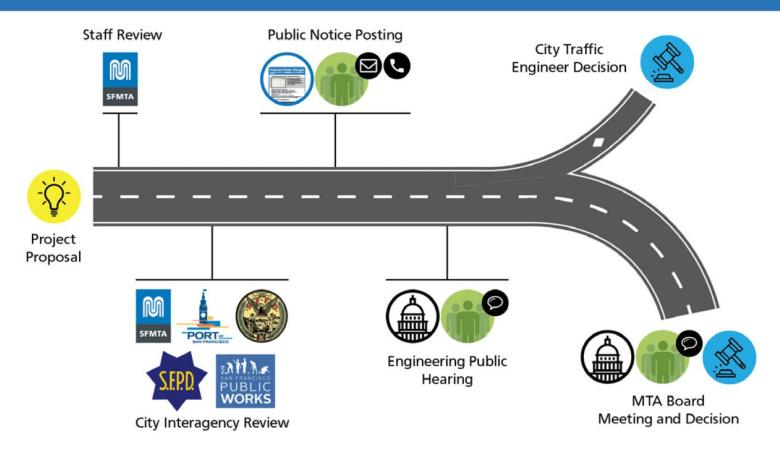
Conference Line: 1-415-523-2709

Conference ID: 396 848 05#

Please sign up to speak at SFMTA.com/ENGSpeakerCard

Proposed Street Changes

How does a proposed street change get approved?



https://www.sfmta.com/committees/engineering-public-hearings

Public Hearing Decision Posting

Results will be posted by 5 PM next Friday


https://www.sfmta.com/calendar/engineering-public-hearing-meeting-april-21-2023

Referenced Materials











April 21, 2023 Engineering Public Hearing

https://sfmta.com/enghearing

Conference Line: 1-415-523-2709

Conference ID: 396 848 05#

Please sign up to speak at SFMTA.com/ENGSpeakerCard

1. ESTABLISH - RESIDENTIAL PERMIT PARKING AREA DD

ESTABLISH - 2 HOUR PARKING, 8 AM TO 4 PM MONDAY THROUGH FRIDAY, EXCEPT AREA DD PERMITS 700 block of Eucalyptus Drive, north side, between 24th Avenue and 25th Avenue (including 3095 24th Avenue) (Supervisor District 4) (Requires approval by the SFMTA Board) Raynell Cooper, raynell.cooper@sfmta.com










Conference Line: 1-415-523-2709 (conference ID: 396 848 05#)

2. ESTABLISH - RESIDENTIAL PERMIT PARKING AREA Y (Eligibility only, no signs)
425 1st Street (Supervisor District 6) (Requires approval by the SFMTA Board) Gerry Porras, gerry.porras@sfmta.com





Conference Line: **1-415-523-2709** (conference ID: 396 848 05#)


3. ESTABLISH - RESIDENTIAL PERMIT PARKING AREA U (Eligibility only, no signs)
547-549 Natoma and 48-52 Russ Streets (Supervisor District 6) (Requires approval by the SFMTA Board)
Gerry Porras, gerry.porras@sfmta.com





Conference Line: 1-415-523-2709 (conference ID: 396 848 05#)

4. ESTABLISH - RESIDENTIAL PERMIT PARKING AREA L (Eligibility only, no signs) 324-328 Balboa Street (Supervisor District 1) (Requires approval by the SFMTA Board) Gerry Porras, gerry.porras@sfmta.com





Conference Line: **1-415-523-2709** (conference ID: 396 848 05#)

5. ESTABLISH - RESIDENTIAL PERMIT PARKING AREA U (Eligibility only, no signs) 977-979 Folsom Street (Supervisor District 6) (Requires approval by the SFMTA Board) Gerry Porras, gerry.porras@sfmta.com





Conference Line: 1-415-523-2709 (conference ID: 396 848 05#)

6. ESTABLISH - RESIDENTIAL PERMIT PARKING AREA J (Eligibility only, no signs)
1682-1686 Haight Street (Supervisor District 5) (Requires approval by the SFMTA Board) Gerry Porras, gerry.porras@sfmta.com





Conference Line: 1-415-523-2709 (conference ID: 396 848 05#)

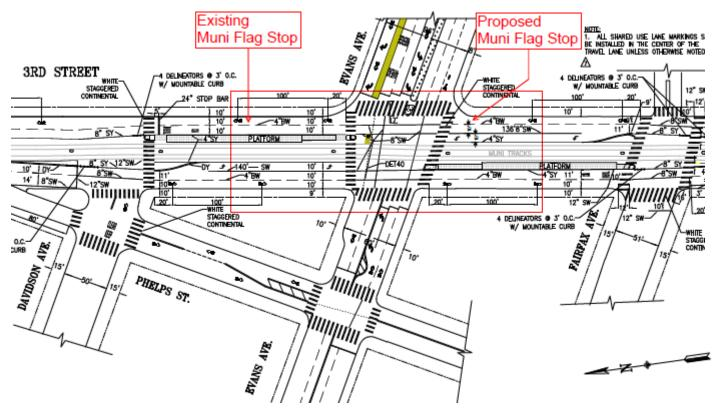
7(a). RESCIND – MUNI FLAG STOP

3rd Street, east side, 115 feet north of Evans Avenue

7(b). ESTABLISH - MUNI FLAG STOP

3rd Street, east side, south of Evans Avenue

(Supervisor District 10) (Approvable by the Transit Planning Manager) Hester Yu, hester.yu@sfmta.com





Conference Line: 1-415-523-2709 (conference ID: 396 848 05#)

8(a). RESCIND – GENERAL METERED PARKING, 2-HOUR TIME LIMIT, 7 AM TO 6 PM, MONDAY THROUGH SATURDAY

Leavenworth Street, east side, from 20 feet to 102 feet south of Turk Street (removes metered spaces #118, 120, 122, 124).

8(b). ESTABLISH – BUS ZONE

Leavenworth Street, east side, from Turk Street to 102 feet southerly

(Supervisor District 5) (Requires approval by the SFMTA Board) Sam Alexander, sam.alexander@sfmta.com



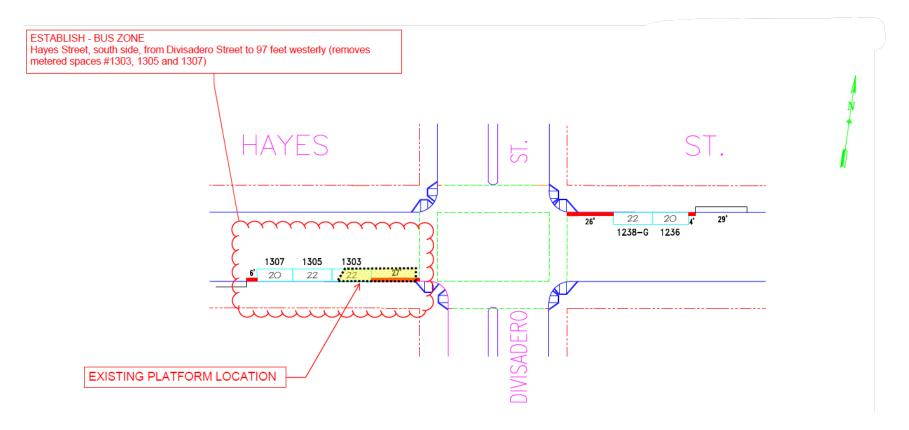
Leavenworth Street, from South Side Crosswalk at Turk Street



Conference Line: 1-415-523-2709 (conference ID: 396 848 05#)

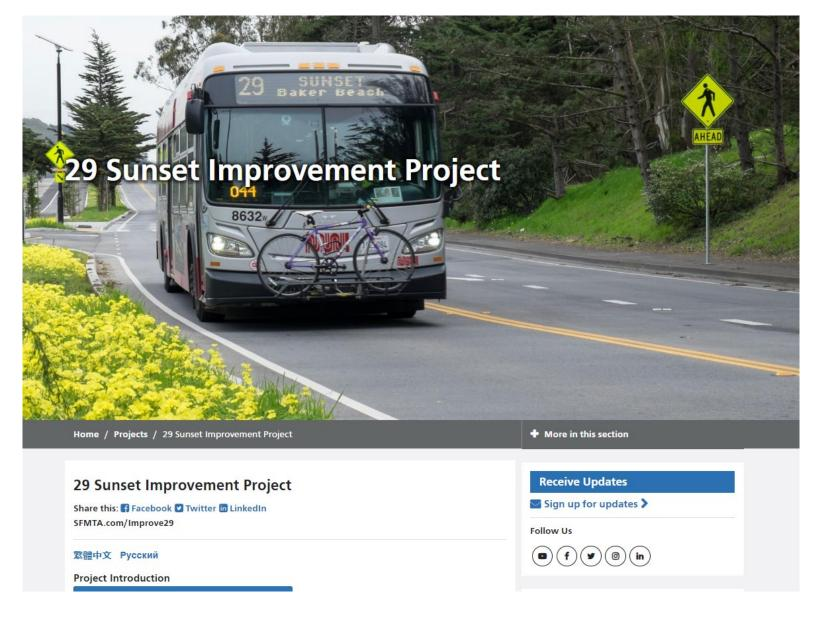
9. ESTABLISH – BUS ZONE

Hayes Street, south side, from Divisadero Street to 97 feet westerly (removes metered spaces #1303, 1305 and 1307) (Supervisor District 5) (Requires approval by the SFMTA Board) Sebastian Arias, sebastian.arias@sfmta.com





Conference Line: **1-415-523-2709** (conference ID: 396 848 05#)



https://www.sfmta.com/projects/29-sunset-improvement-project

10(a). ESTABLISH – BUS ZONE

A. 25th Avenue, west side, from California Street to 112 feet southerly

B. 25th Avenue, east side, from California Street to 100 feet northerly

C. 25th Avenue, west side, from Clement Street to 75 feet southerly (removes meters 401, 403, 405)

D. 25th Avenue, east side, from Clement Street to 80 feet northerly

E. Lincoln Way, north side, from 75 feet to 140 feet west of 19th Avenue (extends existing zone 65 feet)

F. Lincoln Way, north side, from 73 feet to 145 feet west of 21st Avenue (extends existing zone 72 feet)

G. Lincoln Way, north side, from 70 feet to 108 feet west of 25th Avenue (extends existing zone 38 feet)

H. Lincoln Way, south side, from 74 feet to 86 feet east of 25th Avenue (extends existing zone 12 feet)

I. Lincoln Way, north side, from 60 feet to 70 feet west of 27th Avenue (extends existing zone 10 feet)

J. Lincoln Way, south side, from 73 feet to 80 feet east of 27th Avenue (extends existing zone 7 feet)

K. Lincoln Way, north side, from 30th Avenue to 100 feet easterly

L. Lincoln Way, south side, from 72 feet to 80 feet east of 30th Avenue (extends existing zone 8 feet)

M. Lincoln Way, north side, from 34th Avenue to 100 feet easterly

N. Winston Drive, west side, from Buckingham Way to 100 feet northerly

10(b). ESTABLISH – PART-TIME BUS ZONE, 8 PM TO 12 AM, DAILY

25th Avenue, west side, from 20 feet to 78 feet north of California Street (29 Sunset nighttime terminal)



Conference Line: **1-415-523-2709** (conference ID: 396 848 05#)

10(c). RESCIND – BUS ZONE

- A. 25th Avenue, west side, from California Street to 78 feet northerly (stop relocation, space to convert to part-time bus zone)
- B. 25th Avenue, east side, from California Street to 80 feet southerly (stop relocation)
- C. 25th Avenue, west side, from Clement Street to 85 feet northerly (stop relocation)
- D. 25th Avenue east side, from Clement Street to 75 feet southerly (stop relocation)
- E. Lincoln Way, north side, from 23rd Avenue to 70 feet westerly (stop removal)
- F. Lincoln Way, south side, from 23rd Avenue to 75 feet westerly (stop removal)
- G. Lincoln Way, north side, from 29th Avenue to 75 feet westerly (stop consolidation)
- H. Lincoln Way, south side, from 31st Avenue to 60 feet westerly (stop consolidation)
- I. Lincoln Way, north side, from 33rd Avenue to 75 feet westerly (stop consolidation)
- J. Lincoln Way, south side, from 35th Avenue to 60 feet westerly (stop consolidation)
- K. Winston Drive, west side, from Buckingham Way to 85 feet southerly (stop relocation)
- L. Holloway Avenue, south side, from Junipero Serra Boulevard Service Road to 80 feet westerly (stop removal)

10(d). ESTABLISH - MUNI FLAG STOP

- A. Crossover Drive, west side, south of Fulton Street
- B. Sunset Boulevard, west side, south of Judah Street
- C. Sunset Boulevard, east side, north of Judah Street
- D. Sunset Boulevard, west side, south of Lawton Street
- E. Sunset Boulevard, east side, north of Lawton Street
- F. Sunset Boulevard, west side, south of Noriega Street
- G. Sunset Boulevard, east side, north of Noriega Street
- H. Sunset Boulevard, west side, south of Rivera Street
- I. Sunset Boulevard, east side, north of Rivera Street
- J. Sunset Boulevard, west side, south of Taraval Street
- K. Sunset Boulevard, east side, north of Taraval Street
- L. Sunset Boulevard, west side, south of Vicente Street
- M. Sunset Boulevard, east side, north of Vicente Street
- N. Sunset Boulevard, west side, south of Ocean Avenue



Conference Line: **1-415-523-2709** (conference ID: 396 848 05#)

10(e). RESCIND - MUNI FLAG STOP

- A. 25th Avenue, west side, south of Lake Street (stop removal)
- B. 25th Avenue, east side, south of Lake Street (stop removal)
- C. 25th Avenue, west side, north of Fulton Street (stop relocation)
- D. Sunset Boulevard, west side, south of Irving Street (stop removal)
- E. Sunset Boulevard, east side, south of Irving Street (stop removal)
- F. Sunset Boulevard, west side, north of Judah Street (stop relocation)
- G. Sunset Boulevard, east side, south of Judah Street (stop relocation)
- H. Sunset Boulevard, west side, north of Kirkham Street (stop removal)
- I. Sunset Boulevard, east side, south of Kirkham Street (stop removal)
- J. Sunset Boulevard, west side, north of Lawton Street (stop relocation)
- K. Sunset Boulevard, east side, south of Lawton Street (stop relocation)
- L. Sunset Boulevard, west side, north of Moraga Street (stop removal)
- M. Sunset Boulevard, east side, south of Moraga Street (stop removal)
- N. Sunset Boulevard, west side, north of Noriega Street (stop relocation)
- O. Sunset Boulevard, east side, south of Noriega Street (stop relocation)
- P. Sunset Boulevard, west side, north of Pacheco Street (stop removal)
- Q. Sunset Boulevard, east side, south of Pacheco Street (stop removal)
- R. Sunset Boulevard, east side, south of Rivera Street (stop relocation)
- S. Sunset Boulevard, west side, north of Santiago Street (stop removal)
- T. Sunset Boulevard, east side, south of Santiago Street (stop removal)
- U. Sunset Boulevard, west side, north of Taraval Street (stop relocation)
- V. Sunset Boulevard, east side, south of Taraval Street (stop relocation)
- W. Sunset Boulevard, west side, north of Ulloa Street (stop removal)
- X. Sunset Boulevard, east side, south of Ulloa Street (stop removal)
- Y. Sunset Boulevard, west side, north of Vicente Street (stop relocation)
- Z. Sunset Boulevard, east side, south of Vicente Street (stop relocation)



Conference Line: **1-415-523-2709** (conference ID: 396 848 05#)

10(e). RESCIND – MUNI FLAG STOP (cont'd)

AA. Sunset Boulevard, west side, north of Wawona Street (stop removal)

BB. Sunset Boulevard, east side, south of Wawona Street (stop removal)

CC. Sunset Boulevard, west side, north of Ocean Avenue (stop relocation)

DD. Sunset Boulevard, west side, 265 feet north of Lake Merced Boulevard (stop removal for 29 and 58)

EE. Sunset Boulevard, east side, 240 feet north of Lake Merced Boulevard (stop removal for 29 and 58)

FF. 19th Avenue, east side, south of Holloway Avenue (stop removal)

10(f). ESTABLISH – TOW AWAY, NO STOPPING ANY TIME ESTABLISH – SIDEWALK WIDENING

A. Lincoln Way, south side, from 21st Avenue to 142 feet westerly

B. Lincoln Way, south side, from 25th Avenue to 86 feet easterly

C. Lincoln Way, north side, from 25th Avenue to 108 feet westerly

D. Holloway Avenue, south side, from Junipero Serra Boulevard Service Road to Beverly Street

10(g). ESTABLISH – TOW AWAY, NO STOPPING ANY TIME

Winston Drive, west side, from Buckingham Way to 85 feet southerly

Holloway Avenue, south side, from Junipero Serra Boulevard Service Road to 80 feet westerly

10(h). ESTABLISH – RED ZONE

A. 25th Avenue, west side, from California Street to 20 feet northerly

B. 36th Avenue, east side, from Lincoln Way to 30 feet southerly

C. Lincoln Way, south side, from 23rd Avenue to 34 feet westerly

10(i). ESTABLISH – RIGHT LANE MUST TURN RIGHT EXCEPT MUNI

25th Avenue, southbound, at Fulton Street



Conference Line: **1-415-523-2709** (conference ID: 396 848 05#)

10(j). ESTABLISH – YELLOW COMMERCIAL LOADING ZONE, 30-MINUTE TIME LIMIT, 8 AM TO 6 PM, MONDAY THROUGH SATURDAY

25th Avenue, west side, from 20 feet to 40 feet north of Clement Street

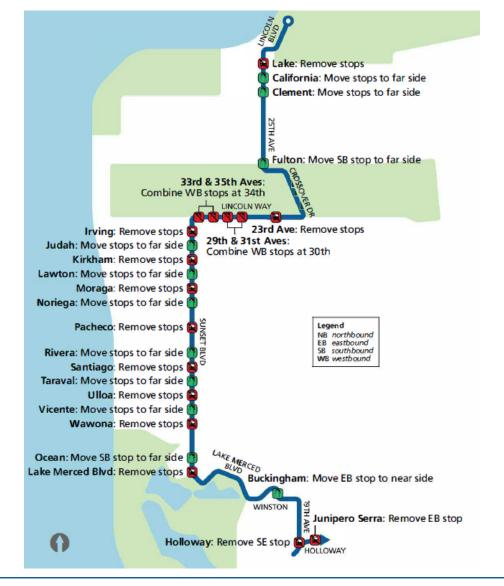
10(k). ESTABLISH – METERED YELLOW ZONE, 6-WHEEL COMMERCIAL LOADING, 30-MINUTE TIME LIMIT, 8 AM TO 6 PM, MONDAY THROUGH SATURDAY

Clement Street, south side, from 10 feet to 53 feet east of 25th Avenue (meters 2325, 2321)

(Supervisor Districts 1, 4, 7, 11) (Requires approval by the SFMTA Board) Hester Yu, hester.yu@sfmta.com



Conference Line: **1-415-523-2709** (conference ID: 396 848 05#)





Conference Line: 1-415-523-2709 (conference ID: 396 848 05#)

PUBLIC COMMENT



Conference Line: 1-415-523-2709 (conference ID: 396 848 05#)

Public Hearing Decision Posting

Results will be posted by 5 PM next Friday


https://www.sfmta.com/calendar/engineering-public-hearing-meeting-april-21-2023

Referenced Materials











Next Engineering Public Hearing May 5, 2023

https://sfmta.com/enghearing

Conference Line: 1-415-523-2709

Conference ID: 396 848 05#