

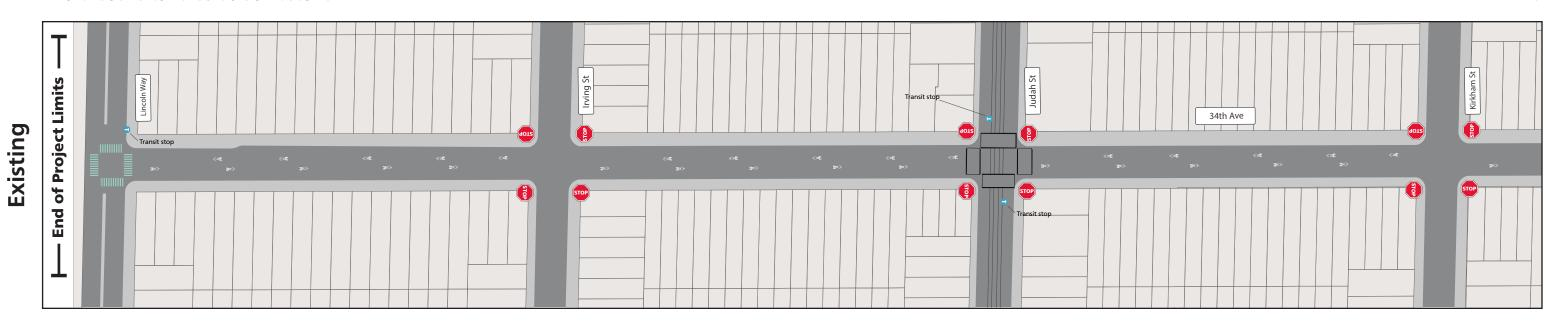
34th Avenue between Lincoln Way and Kirkham Street

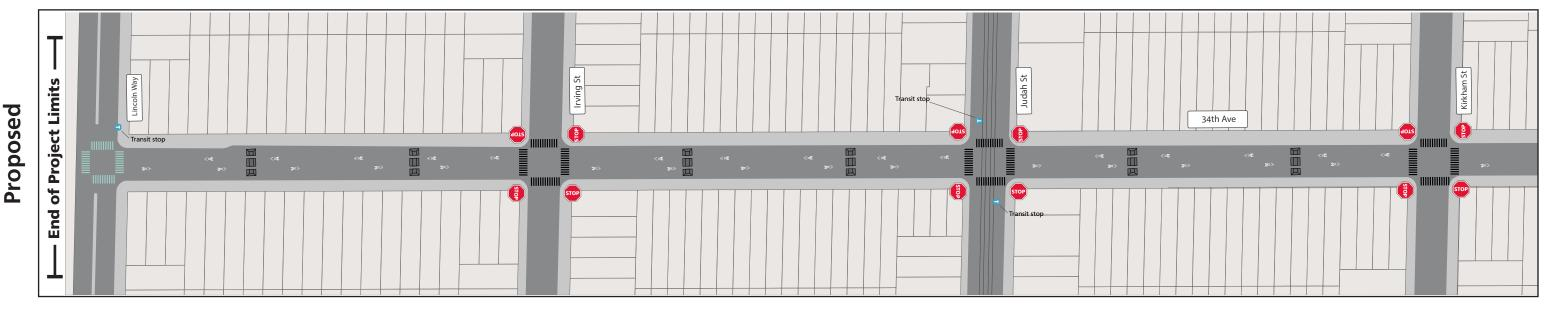




Northbound towards Golden Gate Park

Southbound towards Vicente Street --->





Legend

Design note: Traffic calming treatments shown in the "proposed" condition are in addition to existing conditions. All existing conditions will remain. Treatments shown in purple are supplemental treatments of the project.



Stop Sign



Existing Intersection Daylighting



Proposed Partial Traffic Diverter



Proposed Continental Crosswalk



Existing Continental crosswalks



Standard Crosswalk



Proposed Speed Cushion



Existing Speed Hump



Proposed Traffic Circle



Proposed Pedestrian Island



Proposed Painted Safety Zone

Corridorwide Intersection Daylighting



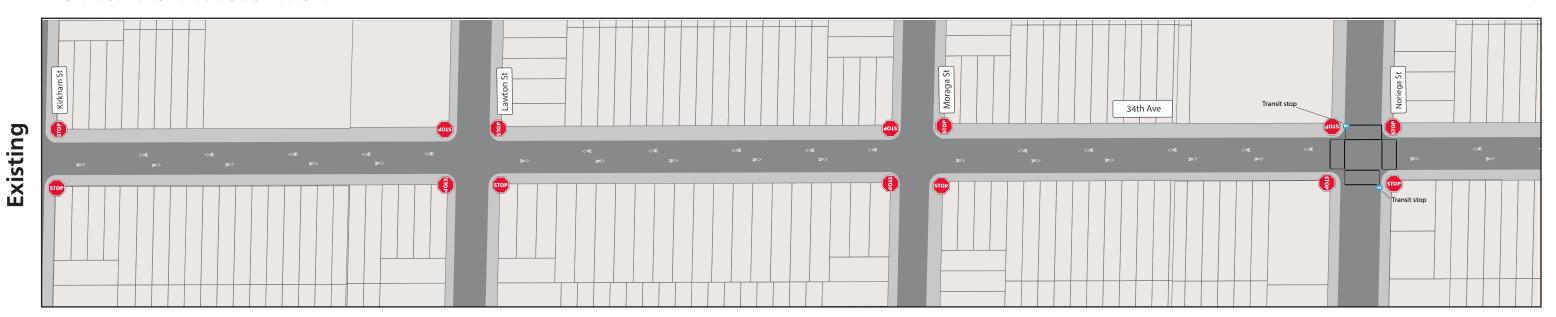
34th Avenue between Kirkham St and Noriega Street

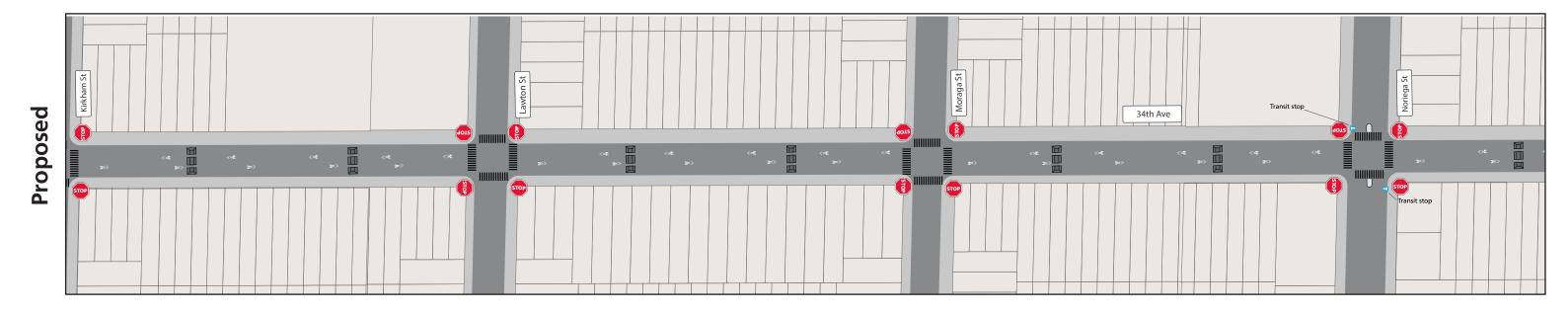




Northbound towards Golden Gate Park

Southbound towards Vicente Street —





Legend

Design note: Traffic calming treatments shown in the "proposed" condition are in addition to existing conditions. All existing conditions will remain. Treatments shown in purple are supplemental treatments of the project.



Stop Sign



Existing Intersection Daylighting



Proposed Partial Traffic Diverter



Proposed Continental Crosswalk



Existing Continental crosswalks





Standard Crosswalk



Proposed Speed Cushion



Existing Speed Hump



Proposed Traffic Circle



Proposed Pedestrian Island



Proposed Painted Safety Zone



Corridorwide Intersection Daylighting

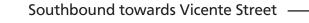


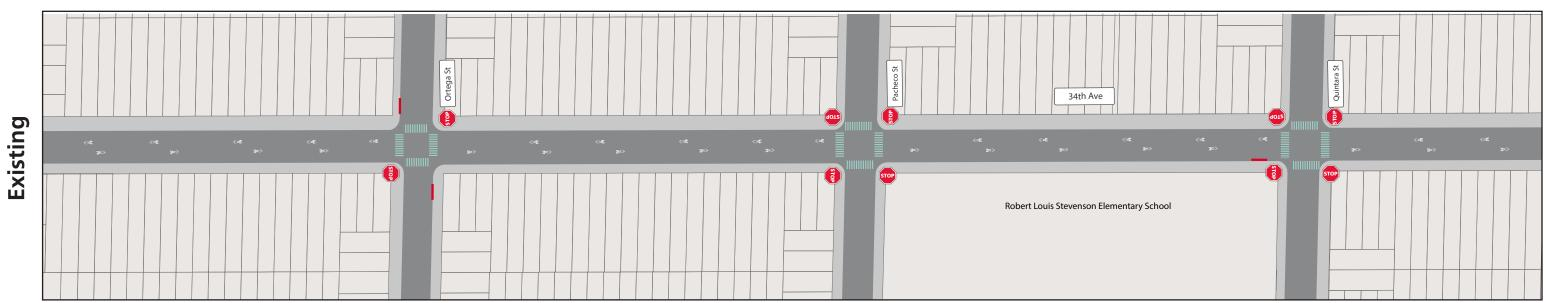
34th Avenue between Noriega Street and Quintara Street

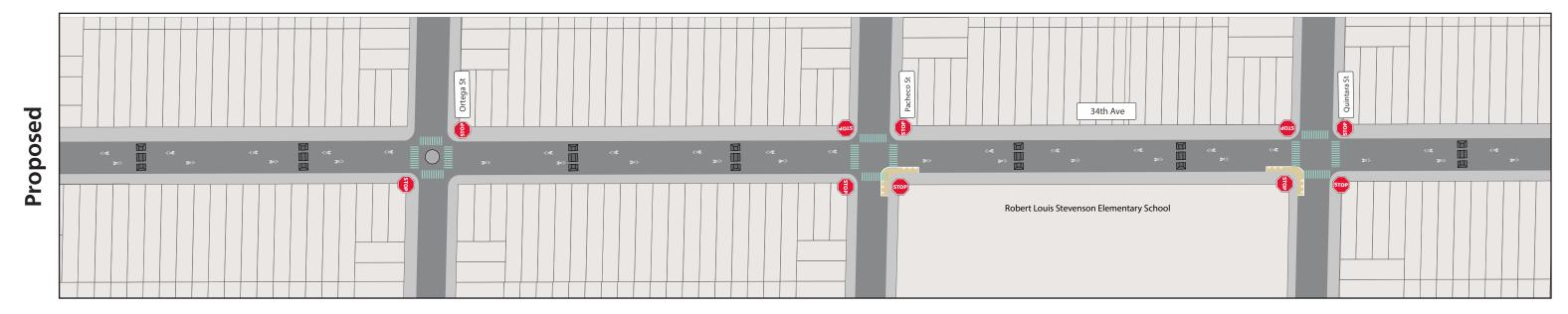




Northbound towards Golden Gate Park







Legend

Design note: Traffic calming treatments shown in the "proposed" condition are in addition to existing conditions. All existing conditions will remain. Treatments shown in purple are supplemental treatments of the project.



Stop Sign







Proposed Continental Crosswalk



Existing Continental crosswalks



Standard Crosswalk



Proposed Speed Cushion



Existing Speed Hump



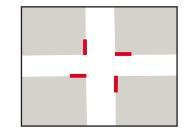
Proposed Traffic Circle



Proposed Pedestrian Island



Proposed Painted Safety Zone



Corridorwide Intersection Daylighting



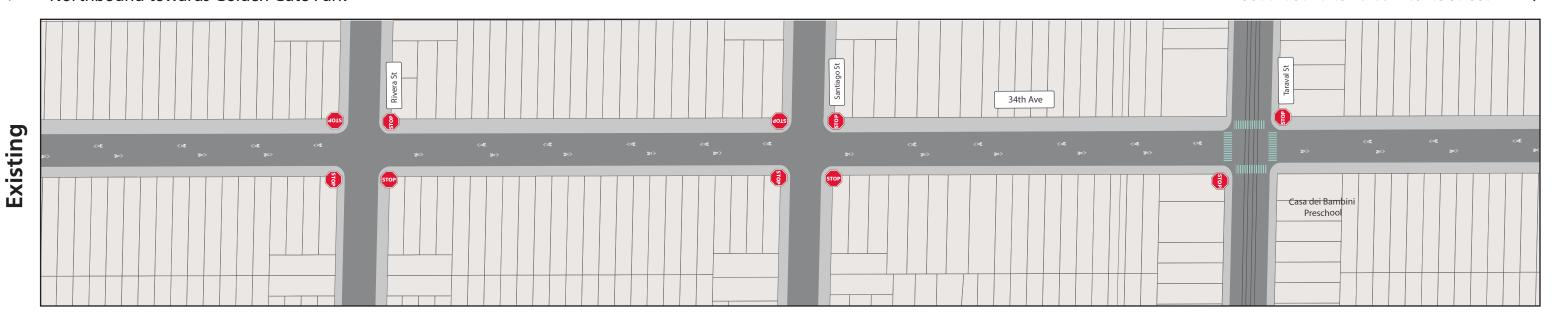
34th Avenue between Quintara Street and Taraval Street

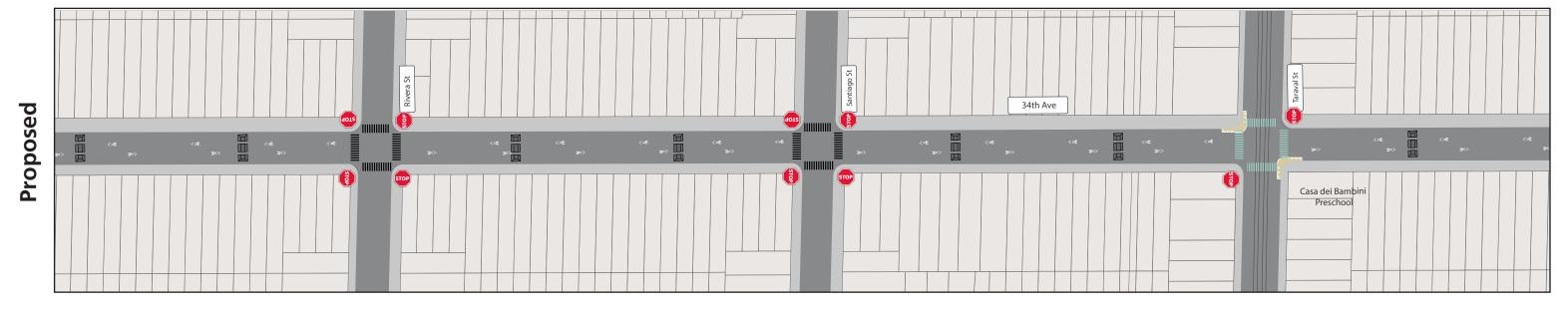




Northbound towards Golden Gate Park

Southbound towards Vicente Street —





Legend

Design note: Traffic calming treatments shown in the "proposed" condition are in addition to existing conditions. All existing conditions will remain. Treatments shown in purple are supplemental treatments of the project.



Stop Sign





Proposed Partial Traffic Diverter



Proposed Continental Crosswalk



Existing Continental crosswalks



Standard Crosswalk



Proposed Speed Cushion



Existing Speed Hump



Proposed Traffic Circle

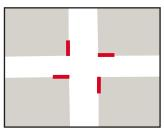


Proposed Pedestrian Island



Proposed Painted Safety Zone

Corridorwide Intersection Daylighting





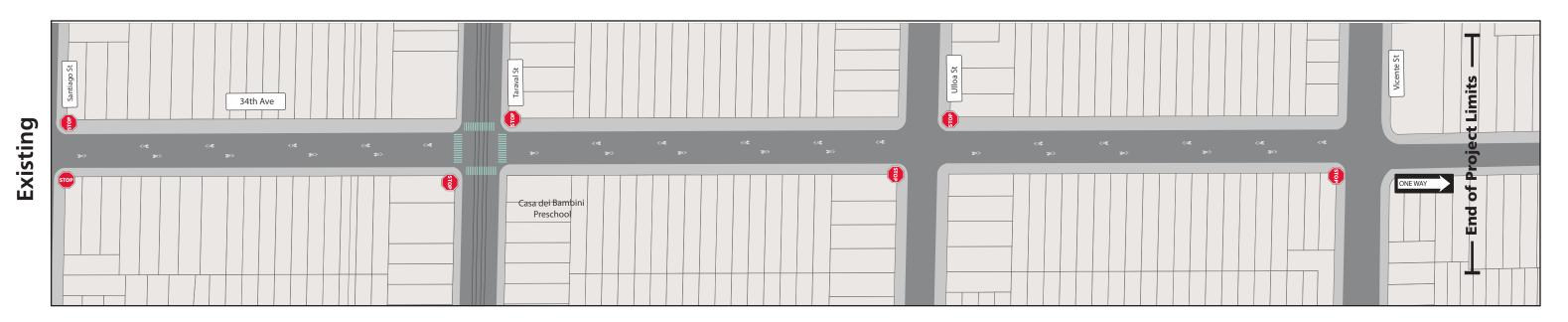
34th Avenue between Taraval Street and Vicente Street

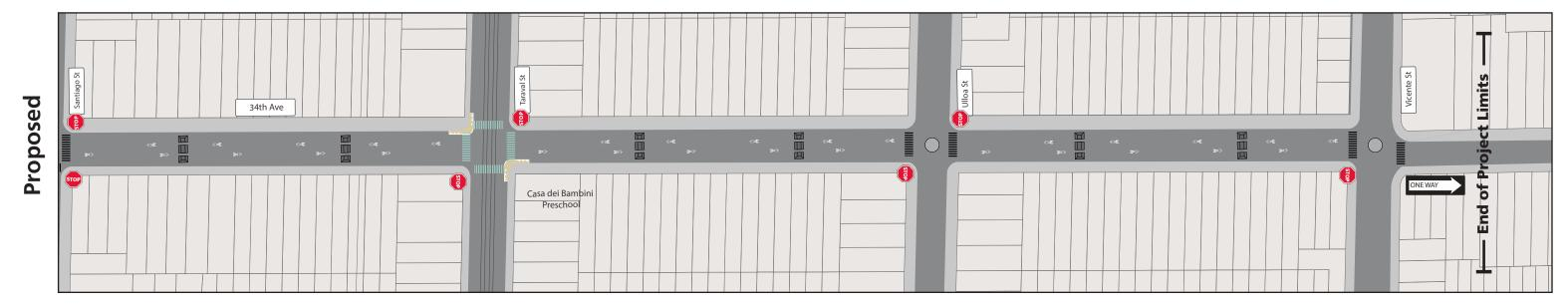




Northbound towards Golden Gate Park

Southbound towards Vicente Street --->





Legend

Design note: Traffic calming treatments shown in the "proposed" condition are in addition to existing conditions. All existing conditions will remain. Treatments shown in purple are supplemental treatments of the project.



Stop Sign



Existing Intersection Daylighting



Proposed Partial Traffic Diverter



Proposed Continental Crosswalk



Existing Continental crosswalks





Standard Crosswalk



Proposed Speed Cushion



Existing Speed Hump



Proposed Traffic Circle



Proposed Pedestrian Island



Proposed Painted Safety Zone

Corridorwide Intersection Daylighting

