

Existing

Proposed Kirkham Street Neighborway Design

Kirkham Street between La Playa Street and 43rd Avenue





Westbound towards Great Highway



of Project Limits Kirkham St Francis

Legend

Proposed

Design note: Traffic calming treatments shown in the "proposed" condition are in addition to existing conditions. All existing conditions will remain. Treatments shown in purple are supplemental treatments of the project.



Stop Sign



Existing Intersection Daylighting



Proposed Partial Traffic Diverter



Proposed Continental Crosswalk



Existing Continental crosswalks





Standard Crosswalk



Proposed Speed Cushion



Existing Speed Hump



Proposed Traffic Circle

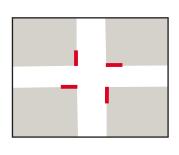


Proposed Pedestrian Island



Proposed Painted Safety Zone

Corridorwide Intersection Daylighting





Proposed Kirkham Street Neighborway Design

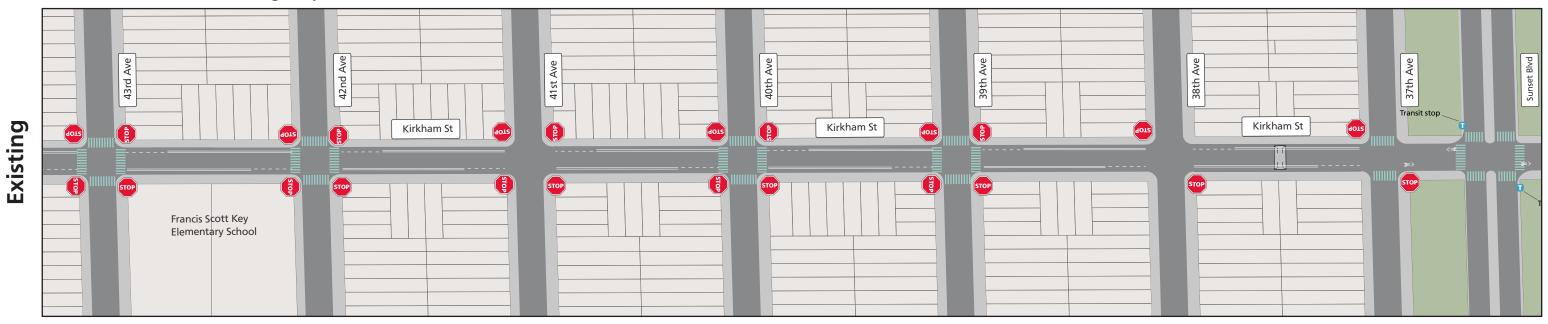
Kirkham Street between 43rd Avenue and Sunset Blvd

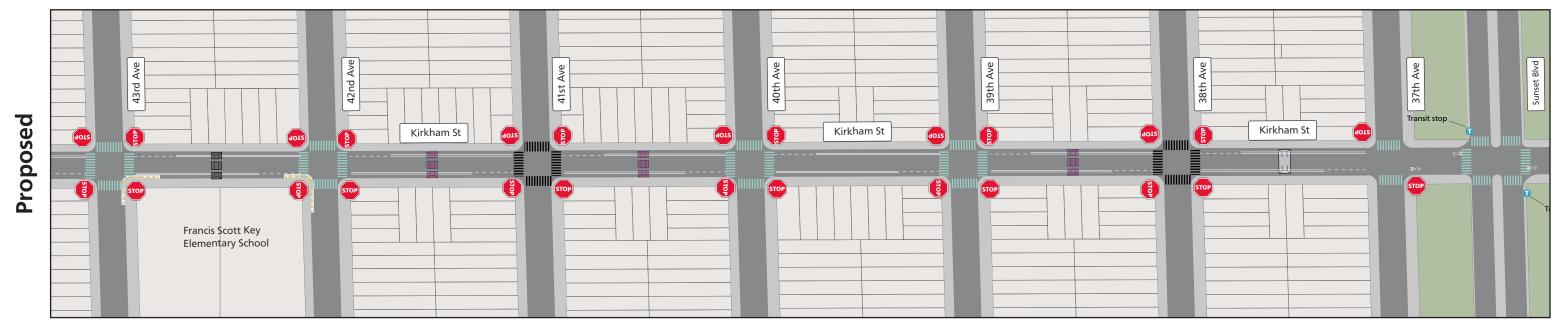




Westbound towards Great Highway







Legend

Design note: Traffic calming treatments shown in the "proposed" condition are in addition to existing conditions. All existing conditions will remain. Treatments shown in purple are supplemental treatments of the project.



Stop Sign



Existing Intersection Daylighting



Proposed Partial Traffic Diverter



Proposed Continental Crosswalk



Existing Continental crosswalks



Standard Crosswalk



Proposed Speed Cushion



Existing Speed Hump



Proposed Traffic Circle

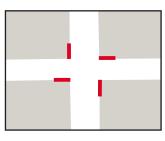


Proposed Pedestrian Island



Proposed Painted Safety Zone

Corridorwide Intersection Daylighting





Existing

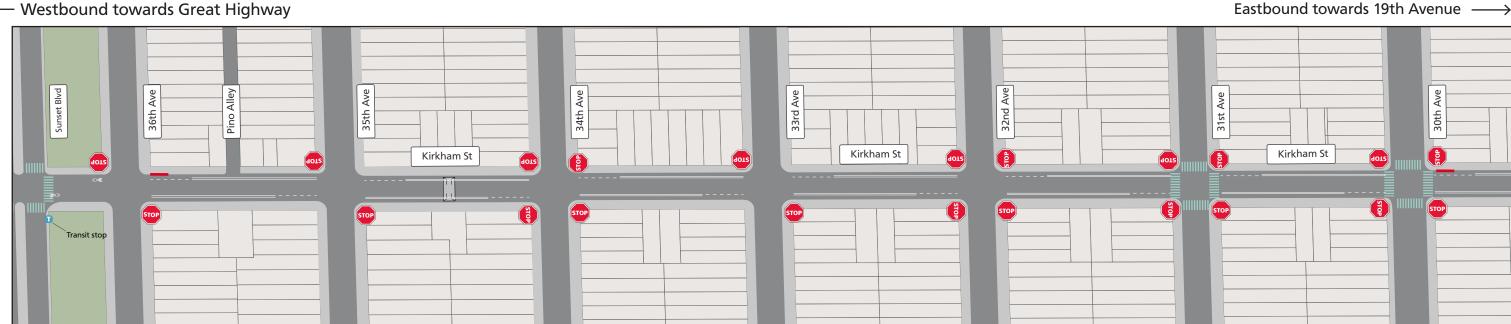
Proposed Kirkham Street Neighborway Design

Kirkham Street between Sunset Blvd and 30th Avenue





Westbound towards Great Highway





Legend

Proposed

Design note: Traffic calming treatments shown in the "proposed" condition are in addition to existing conditions. All existing conditions will remain. Treatments shown in purple are supplemental treatments of the project.



Stop Sign



Existing Intersection Daylighting



Proposed Partial Traffic Diverter



Proposed Continental Crosswalk



Existing Continental crosswalks



Standard Crosswalk



Proposed Speed Cushion



Existing Speed Hump



Proposed Traffic Circle

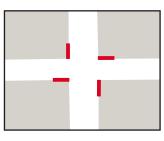


Proposed Pedestrian Island



Proposed Painted Safety Zone

Corridorwide Intersection Daylighting





Proposed Kirkham Street Neighborway Design

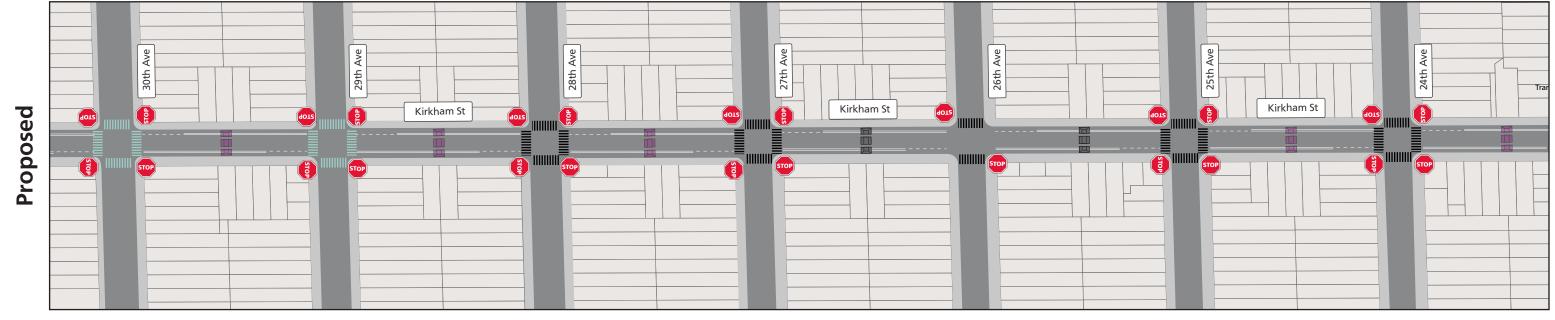
Kirkham Street between 30th Avenue and 24th Avenue





Westbound towards Great Highway





Legend

Design note: Traffic calming treatments shown in the "proposed" condition are in addition to existing conditions. All existing conditions will remain. Treatments shown in purple are supplemental treatments of the project.



Stop Sign



Existing Intersection Daylighting



Proposed Partial Traffic Diverter



Proposed Continental Crosswalk



Existing Continental crosswalks





Standard Crosswalk



Proposed Speed Cushion



Existing Speed Hump



Proposed Traffic Circle

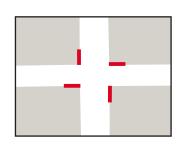


Proposed Pedestrian Island



Proposed Painted Safety Zone

Corridorwide Intersection Daylighting





Proposed Kirkham Street Neighborway Design

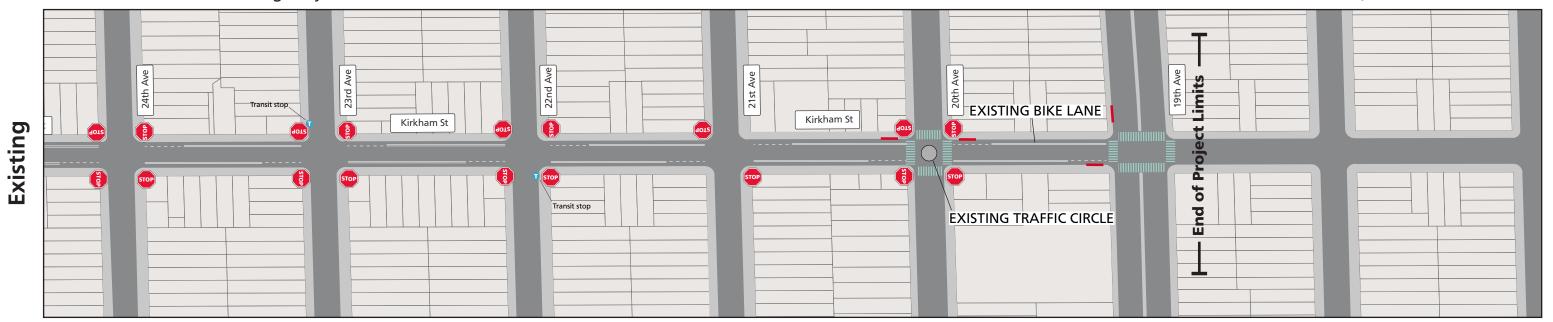
Kirkham Street between 24th Avenue and 19th Avenue

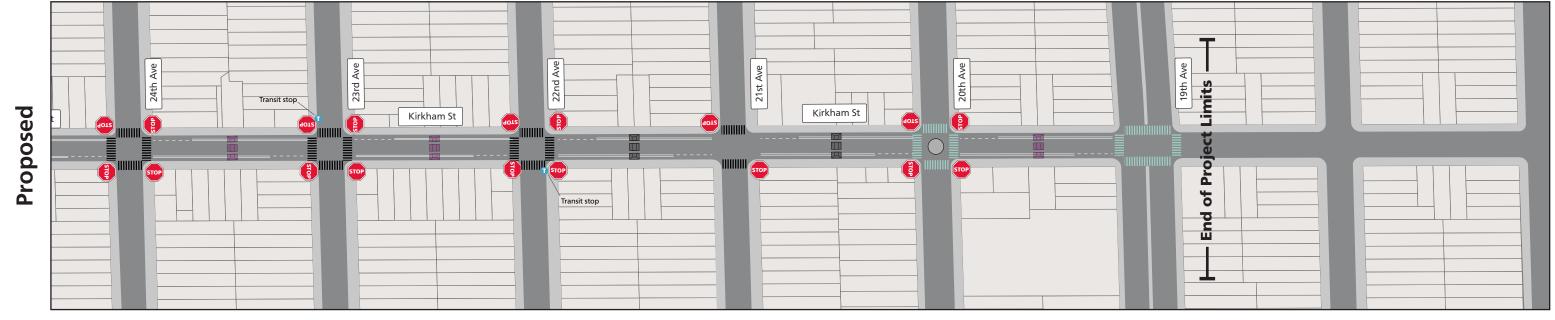




Westbound towards Great Highway

Project limit ends at 19th Ave





Legend

Design note: Traffic calming treatments shown in the "proposed" condition are in addition to existing conditions. All existing conditions will remain. Treatments shown in purple are supplemental treatments of the project.



Stop Sign



Existing Intersection Daylighting



Proposed Partial Traffic Diverter



Proposed Continental Crosswalk



Existing Continental crosswalks





Standard Crosswalk



Proposed Speed Cushion



Existing Speed Hump



Proposed Traffic Circle



Proposed Pedestrian Island



Proposed Painted Safety Zone

Corridorwide Intersection Daylighting

