

Existing

Proposed Ortega Street Neighborway Design

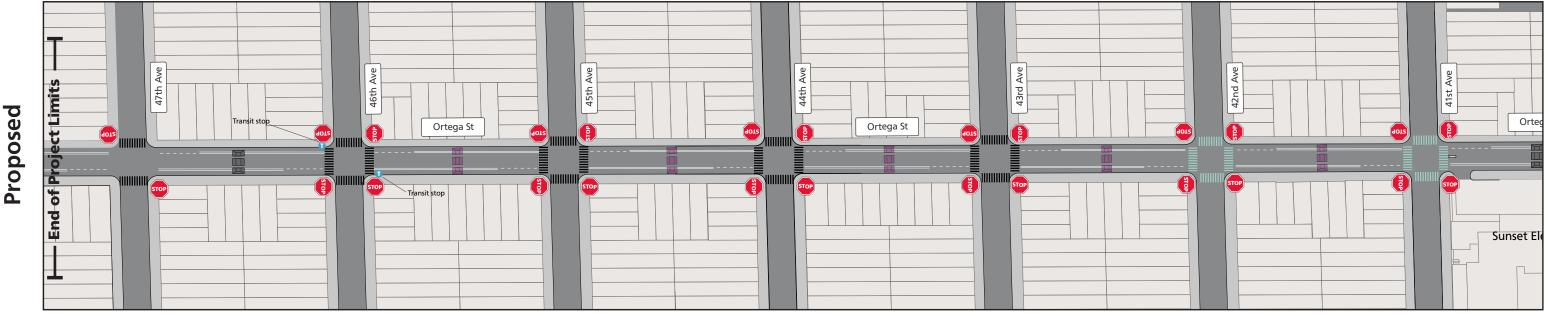
Ortega Street between 47th Avenue and 41st Avenue





Westbound towards Great Highway





Legend

Design note: Traffic calming treatments shown in the "proposed" condition are in addition to existing conditions. All existing conditions will remain. Treatments shown in purple are supplemental treatments of the project.



Stop Sign



Existing Intersection Daylighting



Proposed Partial Traffic Diverter



Proposed Continental Crosswalk



Existing Continental crosswalks



Standard Crosswalk



Proposed Speed Cushion



Existing Speed Hump



Proposed Traffic Circle

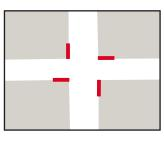


Proposed Pedestrian Island



Proposed Painted Safety Zone

Corridorwide Intersection Daylighting





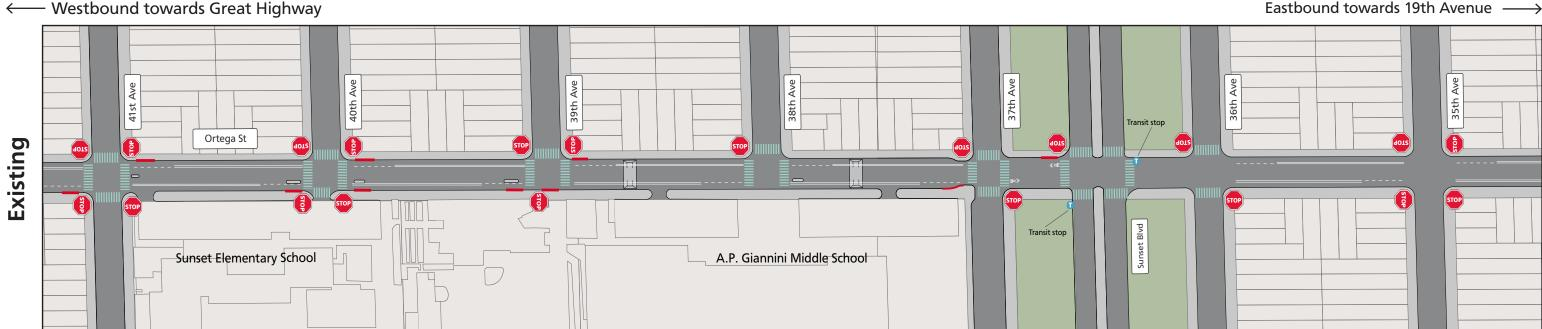
Proposed Ortega Street Neighborway Design

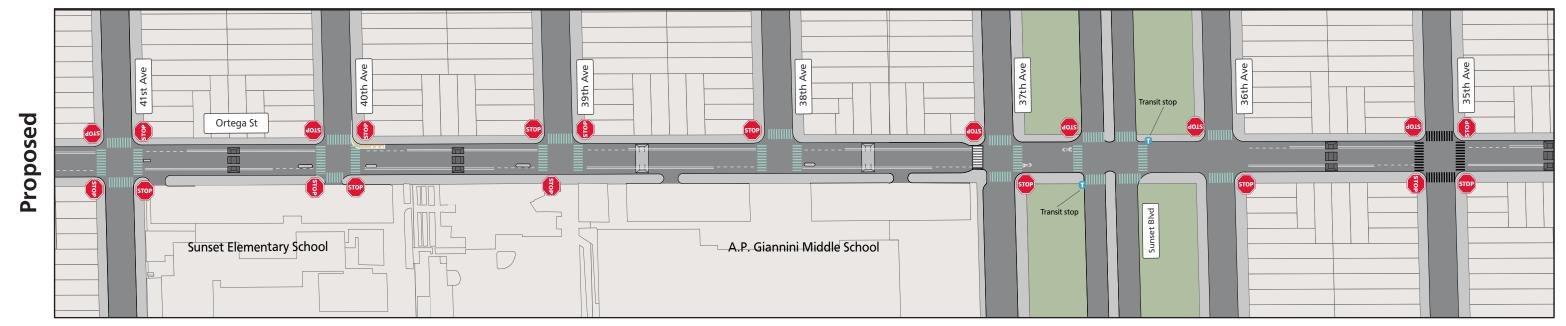
Ortega Street between 41st Avenue and 35th Avenue





Westbound towards Great Highway





Legend

Design note: Traffic calming treatments shown in the "proposed" condition are in addition to existing conditions. All existing conditions will remain. Treatments shown in purple are supplemental treatments of the project.



Stop Sign



Existing Intersection Daylighting



Proposed Partial Traffic Diverter



Proposed Continental Crosswalk



Existing Continental crosswalks





Standard Crosswalk



Proposed Speed Cushion



Existing Speed Hump



Proposed Traffic Circle

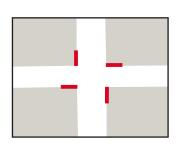


Proposed Pedestrian Island



Proposed Painted Safety Zone

Corridorwide Intersection Daylighting





Existing

Proposed Ortega Street Neighborway Design

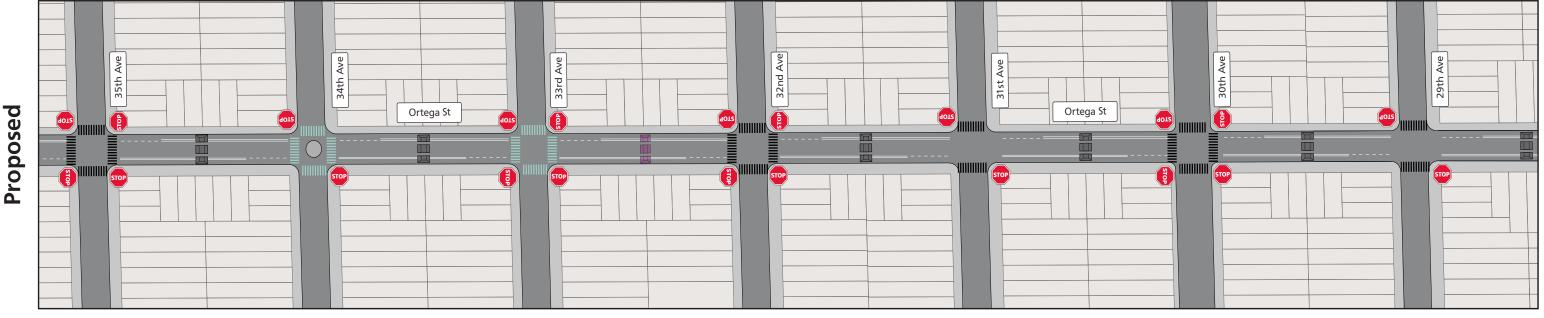
Ortega Street between 35th Avenue and 29th Avenue





Westbound towards Great Highway





Legend

Design note: Traffic calming treatments shown in the "proposed" condition are in addition to existing conditions. All existing conditions will remain. Treatments shown in purple are supplemental treatments of the project.



Stop Sign



Existing Intersection Daylighting



Proposed Partial Traffic Diverter



Proposed Continental Crosswalk



Existing Continental crosswalks



Standard Crosswalk



Proposed Speed Cushion



Existing Speed Hump



Proposed Traffic Circle

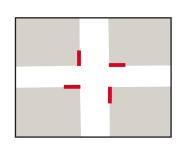


Proposed Pedestrian Island



Proposed Painted Safety Zone

Corridorwide Intersection Daylighting





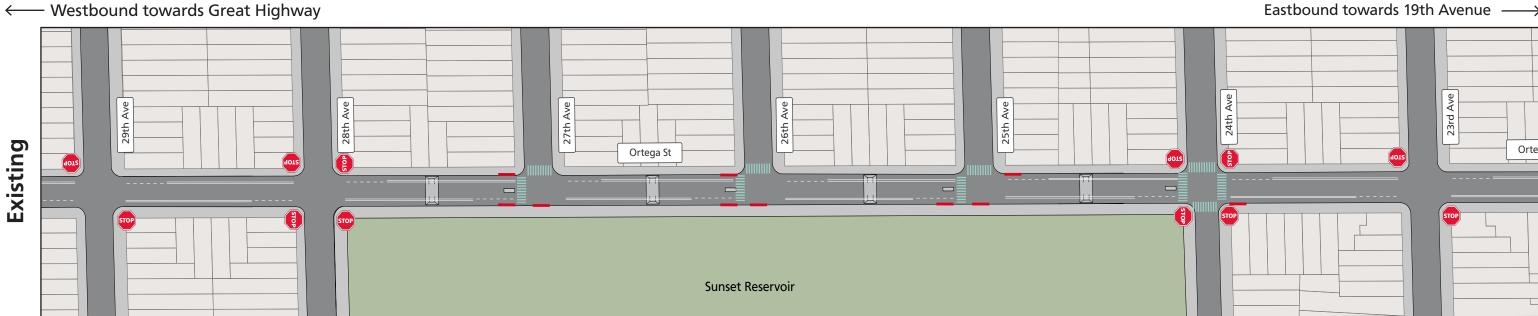
Proposed Ortega Street Neighborway Design

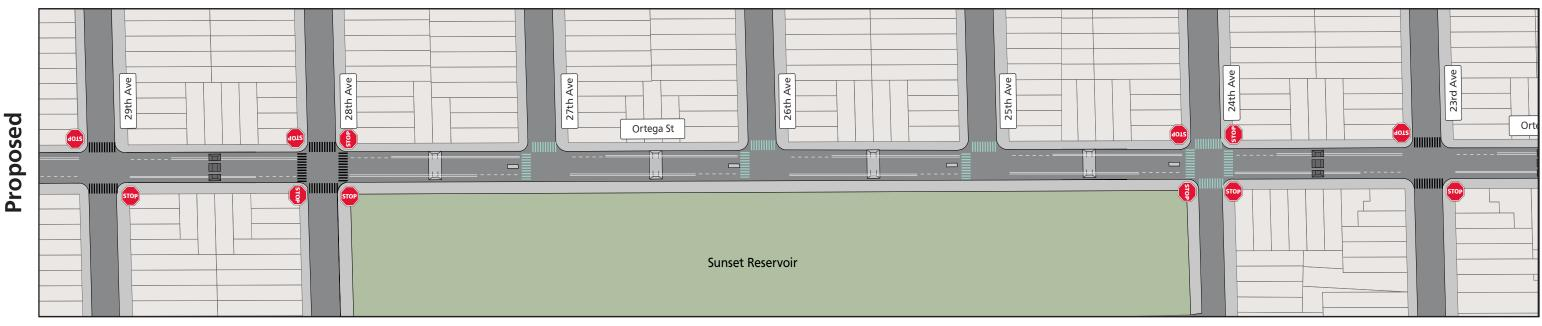
Ortega Street between 29th Avenue and 23rd Avenue





Westbound towards Great Highway





Legend

Design note: Traffic calming treatments shown in the "proposed" condition are in addition to existing conditions. All existing conditions will remain. Treatments shown in purple are supplemental treatments of the project.



Stop Sign



Existing Intersection Daylighting



Proposed Partial Traffic Diverter



Proposed Continental Crosswalk



Existing Continental crosswalks



Standard Crosswalk



Proposed Speed Cushion



Existing Speed Hump



Proposed Traffic Circle

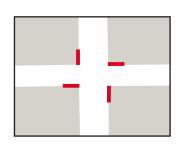


Proposed Pedestrian Island



Proposed Painted Safety Zone

Corridorwide Intersection Daylighting





Proposed Ortega Street Neighborway Design

Ortega Street between 23rd Avenue and 18th Avenue





Westbound towards Great Highway





Legend

Design note: Traffic calming treatments shown in the "proposed" condition are in addition to existing conditions. All existing conditions will remain. Treatments shown in purple are supplemental treatments of the project.



Stop Sign



Existing Intersection Daylighting



Proposed Partial Traffic Diverter



Proposed Continental Crosswalk



Existing Continental crosswalks



Standard Crosswalk



Proposed Speed Cushion



Existing Speed Hump



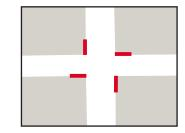
Proposed Traffic Circle



Proposed Pedestrian Island



Proposed Painted Safety Zone



Corridorwide Intersection Daylighting