HEARST AVENUE

between Ridgewood Avenue and Baden Street


District: 7 Length: 1.5 mi


Meets Vehicle Volume Target: Yes Meets Vehicle Speed Target: No

Slow Hearst is an east-west corridor that provides a safe and slow bike-friendly roadway through the Sunnyside neighborhood. The Slow Street provides space for neighbors and school children to gather outdoors, on a street tucked away from the busier roadways around it.

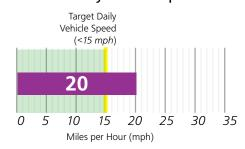
Traffic Safety

Average Daily Vehicle Volume (ADT) Target Daily Vehicle Volume (<1,000 ADT)





Median Daily Vehicle Speed







ROAD

CLOSED

TO THROUGH TRAFFIC

Collision History

