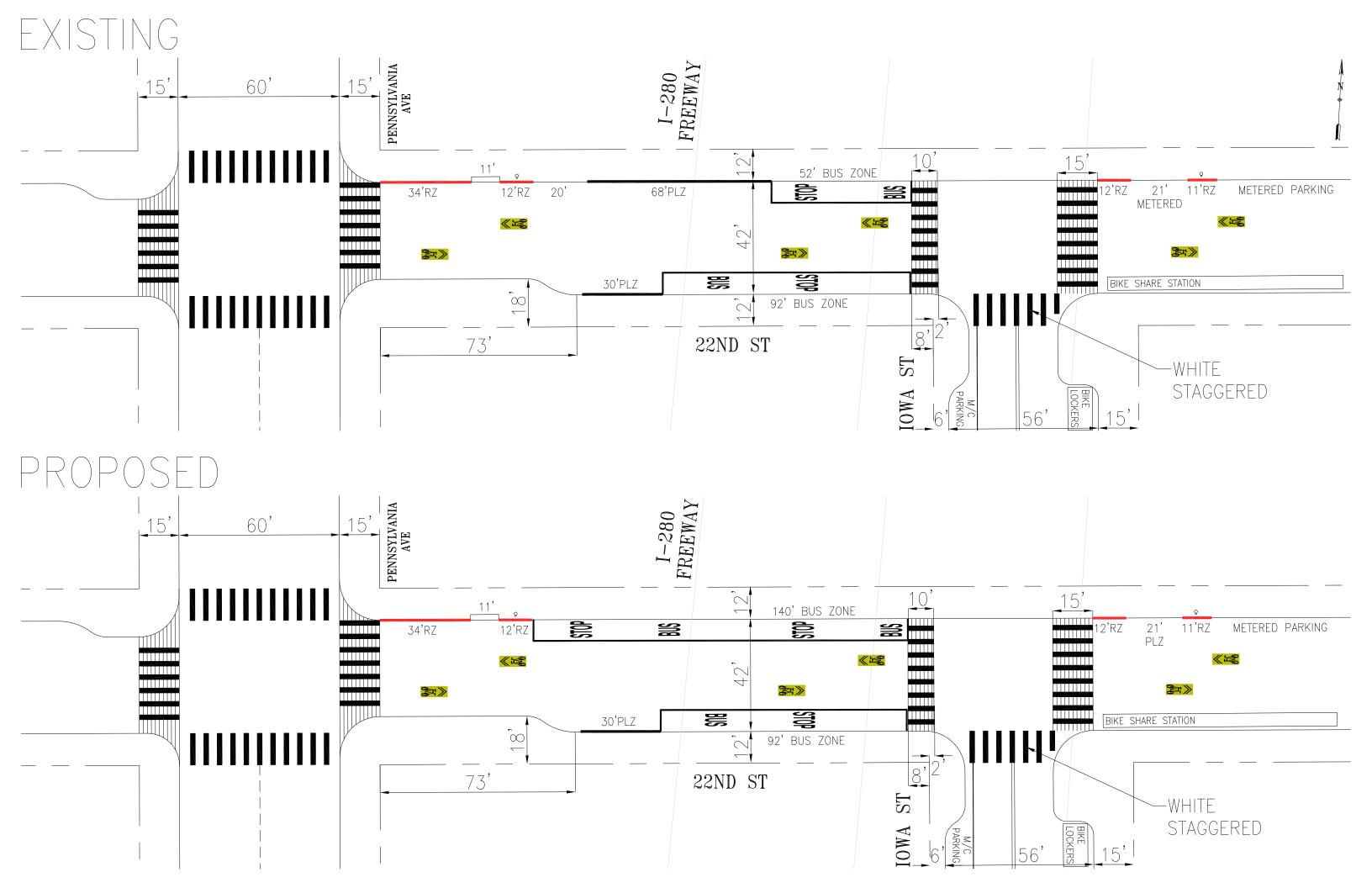
SFMTA - TASC SUMMARY SHEET

| PreStaff_Date: 5/16/2023 | Public Hearing | Consent | No objections: | | | | | | | | | | | |
|---|--|------------------------------|---|--|--|--|--|--|--|--|--|--|--|--|
| Requested_by: SFMTA | Public Hearing I | Regular | Item Held: | | | | | | | | | | | |
| Handled: Hester Yu | Informational / (| Other | Other: | | | | | | | | | | | |
| Section Head : CL/My Helas | PH - Regular | | | | | | | | | | | | | |
| Location: 48 Quintara/24th Street | t Eastern Terminal Rou | ıting | | | | | | | | | | | | |
| Subject: Bus Zones | | | | | | | | | | | | | | |
| PROPOSAL / REQUEST: ESTABLISH – BUS ZONE 22nd Street, north side, from 60 feet to 1 feet, removes 1 unmetered space and a | | | existing 52-foot bus zone by 88 | | | | | | | | | | | |
| ESTABLISH – PASSENGER LOADING ZONE, 7 AM TO 7 PM, MONDAY THROUGH SATURDAY 22nd Street, north side, from 12 feet to 33 feet east of Iowa Street (removes meter 18) | | | | | | | | | | | | | | |
| | | | | | | | | | | | | | | |
| ESTABLISH – RED ZONE 22nd Street, south side, from 10 feet to 2 | 20 feet west of Illinois Stre | eet (extends | existing red zone 10 feet) | | | | | | | | | | | |
| (Supervisor District 10) Proposal for new eastern terminal routing would permanently legislate the pilot rero Hester Yu, hester.yu@sfmta.com | | | nprove transit operations. This | | | | | | | | | | | |
| BACKGROUND INFORMATION / CO 48 Quintara/24th Street 24-hour service daily | OMMENTS | | | | | | | | | | | | | |
| Frequency: Weekdays: 15-30 minutes Weekends: 20-30 minutes | | | | | | | | | | | | | | |
| The 48 terminal routing was rerouted to uperational concern. The 48 Owl was reresidents. Upon further requests, a rerourouting has been working well and would | outed back to 3rd Steet o te to use Illinois, 23rd, and | n 9/7/2022 i d Indiana wa | n response to a request from | | | | | | | | | | | |
| | | | | | | | | | | | | | | |
| HEARING NOTIFICATION AND PR | OCESSING NOTES: | | MENTAL CLEARANCE BY: TA Attached Pending | | | | | | | | | | | |
| CHECK IF PREPARING SEPARATE | SFMTA BOARD CAL | ENDAR IT | EM FOR PROPOSAL: | | | | | | | | | | | |


48 Eastern Terminal Routing





PROPOSED

22nd St, north side, west of Iowa St – Bus Zone



22nd St, north side, east of Iowa St – Loading Zone



PROPOSED



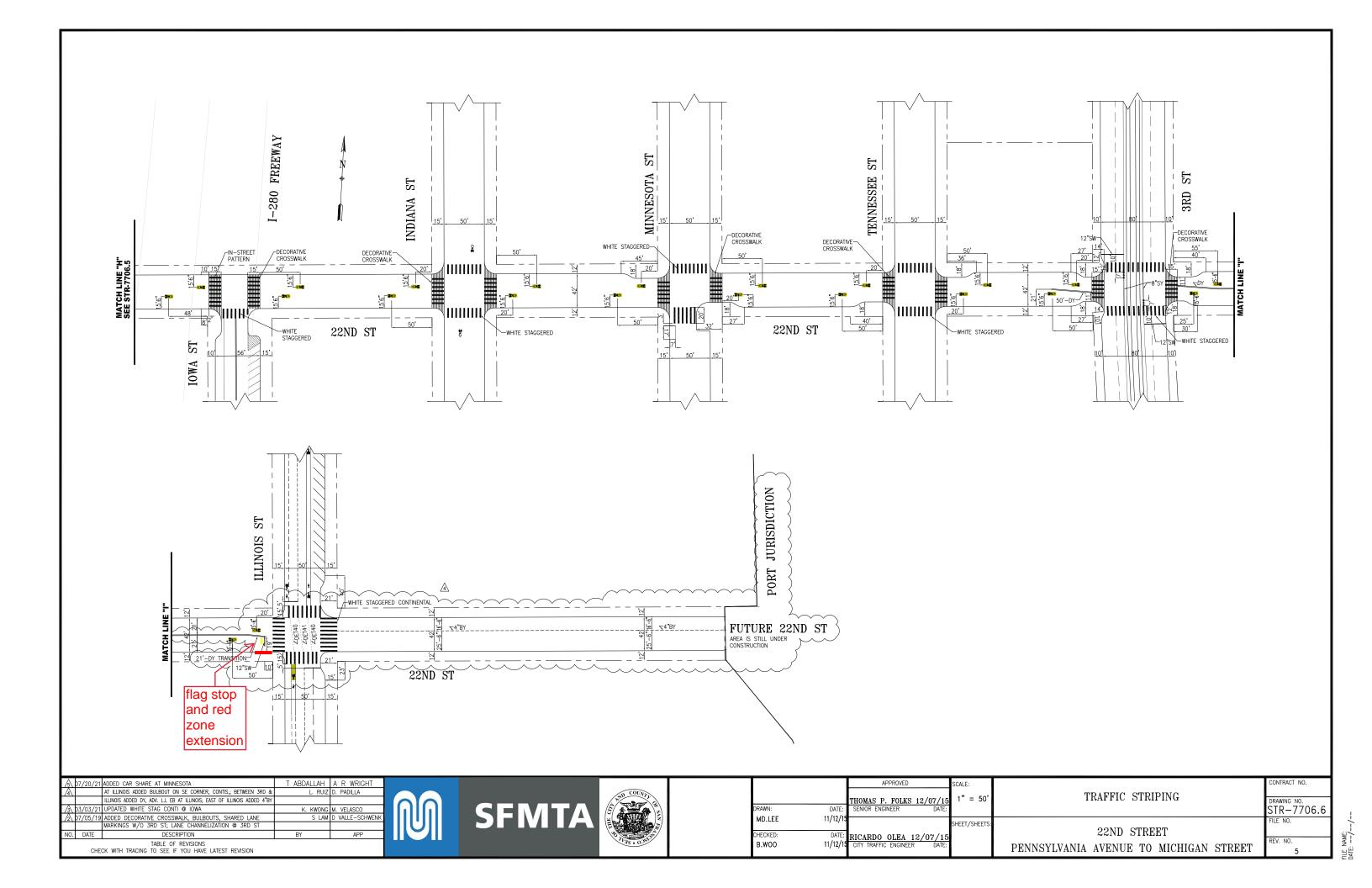
New Stop: 22nd St & Illinois, nearside, flagstop

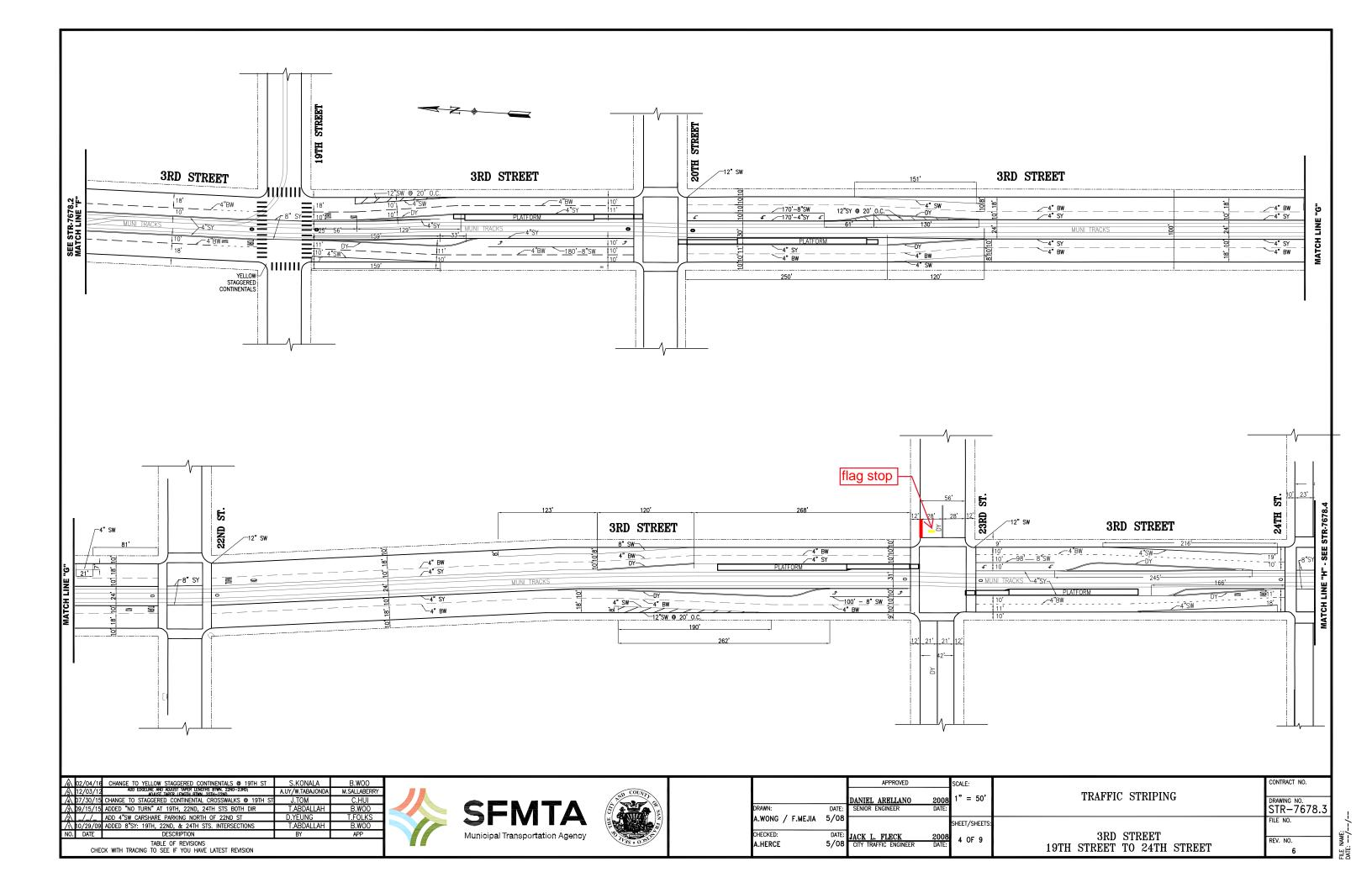


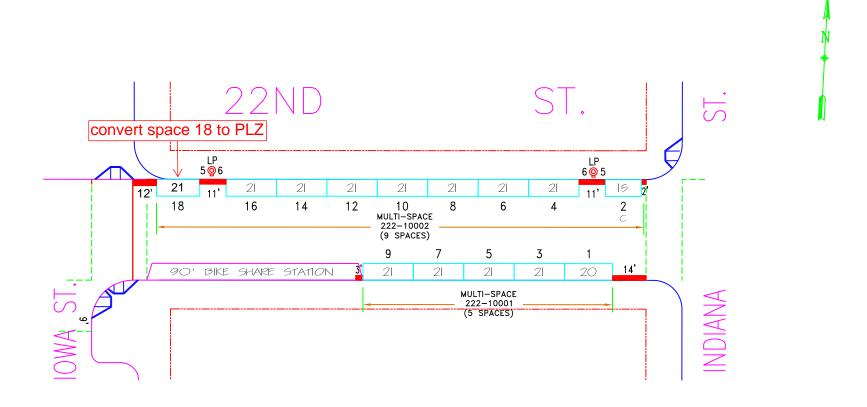


New Stop: 23rd St & 3rd St, nearside, flagstop





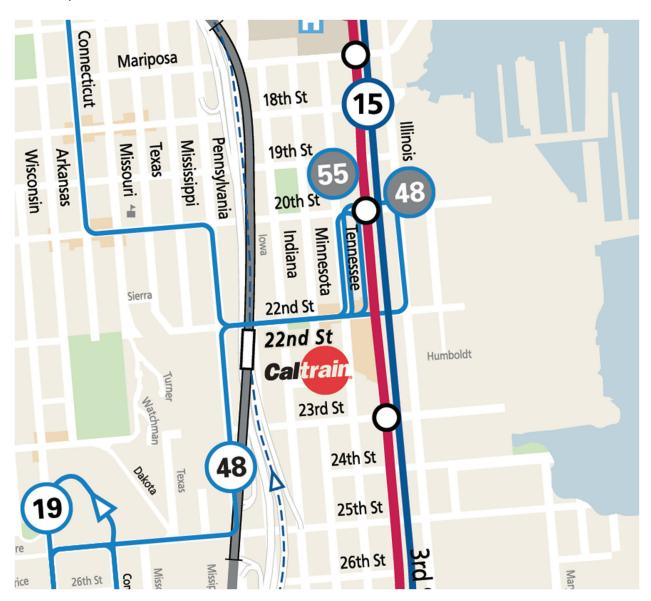




C - COMPACT CAR

| NO. * | Estal | | ION DES _,GMP(# | |)N 18)-B/S | BY S JB | DATE 1/29/19 | DIR/RES 18047-064 | | | | | | | | | | | SAN FRANCISCO MUNICIPAL TRANSPORTATION AGENCY CITY AND COUNTY OF SAN FRANCISCO PARKING METER SPACES |
|----------------|-------|-------|--------------------|-------|---------------|------------|-----------------|----------------------|----|------|-----|--------|--------|------|------|-------|-----|-------|---|
| ()/m-3/perdent | TOW- | -AWAY | METE | R CT. | (| GENE | ERAL | | LO | ADII | ٧G | | MET | ERE |) SF | PACE | S | | 22ND ST. (22S, 222) |
| SIDE | AM | РМ | SS | MS | GMP | MC | TIMES | DAYS | ML | MTL | 6-W | 15 MIN | 30 MIN | 1 HR | 2 HR | 10 HR | NTL | TOTAL | Wickers // ZZZ Toxxxy |
| ODD | | | | 1 | 5 | | 9A-6P | M-SA | | | | | | | | | 5 | 5 | INDIANA ST. TO IOWA ST. 3 |
| EVEN | | | | 1 | 9 | | 9A-6P | M-SA | | | | | | | | | 9 | 9 | SCALE: 1"=40' DATE: 12/14/18 BY: JB |

Muni map



Previous 48 eastern terminal routing changes:

Effective 7/9/2022



Map of 48 Quintara-24th St route with new routing on Tennessee (previously on 3rd St).



Home / Travel & Transit Updates / 48 Eastern Terminal Pilot Reroute

48 Eastern Terminal Pilot Reroute

All trips to Ocean Beach, until further notice

Share this:
☐ Facebook ☑ Twitter ☐ LinkedIn

Service Affected

Transit

Neighborhoods Affected

Potrero Hill

Route(s) Affected

48 Quintara / 24th Street

Stops Affected

22nd St & Iowa St (#13435)

20th St & 3rd St (#13411)

22nd St & 3rd St (#13432)

22nd St & Minnesota St (#13436)

48 Quintara/24th Street Route:

Due to community feedback, daytime 48 service will reroute as a pilot through the Dogpatch. This change **will not** affect 48 Owl service.

| Direction | Discontinued Stop Location | Added Stop Location |
|-------------------------------------|---|--|
| Inbound towards Potrero Hill | • 20th & Third | • 22nd & Iowa, terminal |
| Outbound towards Ocean Beach | 20th and Third 22nd & Third 22nd & Minnesota | 22nd & Illinois, near side - southwest corner 23rd & Third streets, near side - northeast corner 22nd & Iowa, terminal |

Ridership (2022 Fall):

48 Outbound:

| STOP_NAME | Stop ID | Avg. Vehicle Ons | Avg. Vehicle Offs | Avg. Vehicle Departing Load | Total Train Ons | Total Train Offs | Total Train Departing Load | Total Trips | Trip Samples |
|--------------------------------------|---------|------------------|-------------------|--------------------------------|-----------------|------------------|-------------------------------|-------------|--------------|
| 20th St&3rd St SE-FS/BZ | 3411 | 2 | 0 | 2 | 201 | 4 | 198 | 83 | 2,22 |
| 22nd St&3rd St NE-NS | 3432 | 1 | 0 | 3 | 70 | 2 | 270 | 83 | 2,22 |
| 22nd St&Minnesota St NE-NS | 3436 | 0 | 0 | 4 | 34 | 2 | 302 | 83 | 2,22 |
| 22nd St&Iowa St NE-FS/BZ | 3435 | 2 | 0 | 5 | 139 | 6 | 435 | 83 | 2,22 |
| Pennsylvania AVE & 23 ST NS NW | 7523 | 0 | 0 | 5 | 14 | 1 | 448 | 83 | 2,22 |
| Pennsylvania AVE&25 ST NS NW | 7524 | 0 | 0 | 6 | 38 | 2 | 485 | 83 | 2,22 |
| 25th St&Dakota St NW-FS/PS | 3507 | 1 | 0 | 6 | 47 | 9 | 522 | 83 | 2,22 |
| 25th St&Connecticut St NE-NS/PS | 3504 | 1 | 0 | 7 | 102 | 15 | 609 | 83 | 2,22 |
| 25th St&Wisconsin St NE-NS/PS | 3512 | 0 | 0 | 8 | 32 | 10 | 632 | 83 | 2,22 |
| 26th St&Wisconsin St NW-FS/SB | 3524 | 0 | 0 | 8 | 12 | 3 | 642 | 83 | 2,22 |
| 26th St&De Haro St NE-NS/SB | 3516 | 0 | 0 | 8 | 8 | 1 | 649 | 83 | 2,22 |
| 26th St&Rhode Island St NE-NS/SB | 3522 | 0 | 0 | 8 | 1 | 1 | 649 | 83 | 2,22 |
| Kansas St&26th St NE-FS/SB | 5229 | 0 | 0 | 8 | 6 | 1 | 653 | 83 | 2,22 |
| Kansas St&25th St SE-NS/PS | 5228 | 0 | 0 | 8 | 15 | 2 | 667 | 83 | 2,22 |
| Kansas St&23rd St IB SE-NS/BZ | 5227 | 1 | 0 | 9 | 76 | 14 | 728 | 83 | 2,22 |
| 23rd St&Vermont St NW-FS/BZ | 3455 | 0 | 0 | 9 | 4 | 3 | 729 | 83 | 2,22 |
| 23rd St&Utah St NE-NS/BZ | 3453 | 3 | 0 | 11 | 219 | 39 | 910 | 83 | 2,22 |
| 24th St&Potrero Ave NW-FS/BZ | 3480 | 4 | 1 | 14 | 308 | 81 | 1,137 | 83 | 2,22 |
| Summary (Sum of Ons/Offs, Max of Dep | . Load) | 47 | 49 | 18 | 3,751 | 3,717 | 1,489 | 5,336 | 144,51 |

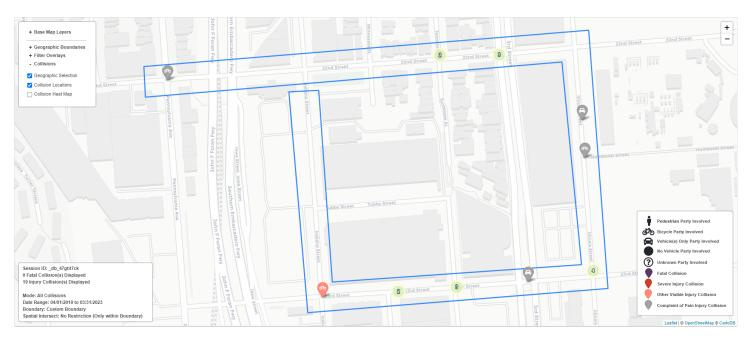
55 Inbound:

| 2022-10-01 to 2022-11-11 (2022 O | CT - CBL), W | EEKDAY, 55-16 | oth Street INBO | DUND | | | | | |
|---|--------------|------------------|-------------------|--------------------------------|-----------------|------------------|-------------------------------|-------------|--------------|
| STOP_NAME | Stop ID | Avg. Vehicle Ons | Avg. Vehicle Offs | Avg. Vehicle Departing Load | Total Train Ons | Total Train Offs | Total Train Departing Load | Total Trips | Trip Samples |
| 20th St&3rd St NW-FS/BZ | 3410 | 2 | 0 | 2 | 163 | 1 | 162 | 66 | 1,812 |
| 22nd St&Minnesota St NE-NS | 3436 | 1 | Ö | 3 | 60 | 2 | 222 | .66 | 1,812 |
| 22nd St&lowa St NE-FS/BZ | 3435 | 1 | 0 | 5 | 95 | 5 | 312 | 66 | 1,812 |
| Pennsivania St & 20th SE-NS/PS | 7849 | 0 | 0 | 5 | 6 | 2 | 317 | 66 | 1,812 |
| 20th St&Missouri St NE-NS/SB | 8064 | 1 | 0 | 5 | 49 | 30 | 335 | 66 | 1,812 |
| Connecticut St&19TH St SE-NS/PS | 4127 | 0 | 0 | 5 | 14 | 5 | 346 | 66 | 1,812 |
| Connecticut St&18TH St SE-NS/BZ | 4126 | 0 | 0 | 6 | 30 | 8 | 367 | 66 | 1,812 |
| Connecticut St&17TH St SE-NS/SB | 4123 | 0 | 0 | 6 | 13 | 9 | 372 | 66 | 1,812 |
| 16th Street & Wisconsin St NW-FS/BZ | 7769 | 1 | 0 | 6 | 64 | 18 | 419 | 56 | 1,812 |
| 16th Street & Rhode Island St NW-FS/BZ | 7770 | 1 | 0 | 7 | 81 | 17 | 483 | 66 | 1,812 |
| 16th St&Potrero Ave NW-FS/BZ | 3295 | 1 | 1 | 7 | 96 | 87 | 493 | 66 | 1,812 |
| 16th St&Bryant St N-MB/BZ | 3281 | 1 | 1 | 8 | 97 | 37 | 553 | 66 | 1,812 |
| 16th St&Folsom St NW-FS/BZ | 7289 | .0 | 1 | 8 | 27 | 75 | 504 | 66 | 1,812 |
| 16th St&Mission St NE-NS/BZ | 3291 | 0 | 4 | 1 | 4 | 284 | 75 | 66 | 1,812 |
| 16th St&Mission St SW-NS/BZ | 3293 | 0 | 0 | 1 | 0 | 0 | 66 | 66 | 1,812 |
| Summary (Sum of Ons/Offs, Max of Dep. L | oad) | 12 | 9 | 8 | 799 | 578 | 553 | 990 | 27,180 |

Geographic Extent: Custom Boundary Spatial Intersect: No Restriction (Only within Boundary) Data Range: 04/01/2019 to 03/31/2023

Pull Date: 5/10/2023

Geographic Extent



Geographic Extent: Custom Boundary

Spatial Intersect: No Restriction (Only within Boundary)

Data Range: 04/01/2019 to 03/31/2023

Pull Date: 5/10/2023

Collision/Party/Victim Table Showing 1 to 19 of 19 entries

Count of Fatal Collisions: 0

Count of Non-Fatal Injury Collisions: 19

Total Count of Fatal/Non-Fatal Injury Collisions: 19

| Case ID | Collision Date | Collision Time | Day of Week | Primary Road | Secondary Road | Distance | Direction | Party 1 Type | Party 1 Direction of Travel | Party 1 Movement Preceeding Crash | Party 2 Type | Party 2 Direction of Travel | Party 2 Movement Preceeding Crash | Vehicle Code Violation | Highest Degree of Injury | Type of Collision | Motor Vehicle Involved With | Hit and Run | Road Surface | Road Condition |
|-----------|-------------------|-------------------|----------------|-----------------|---------------------|----------|---------------|-----------------|-----------------------------------|--|-----------------|-----------------------------------|--|------------------------------|----------------------------------|----------------------|--------------------------------------|-------------|-----------------|--|
| 230204915 | 03/23/2023 | 18:24 | Thursday | 03RD ST | 23RD ST | 0 | Not Stated | Driver | North | Proceeding Straight | Driver | North | Stopped | CVC 21703 | Injury (Complaint of Pain) | Rear End | Other Motor Vehicle | No | Dry | No Unusi Condition Not State |
| 230147434 | 03/01/2023 | 15:28 | Wednesday | 22ND ST | PENNSYLVANIA AVE | 0 | Not Stated | Driver | West | Making Left Turn | Bicyclist | East | Proceeding Straight | CVC 21800(a) | Injury (Complaint of Pain) | Broadside | Bicycle | No | Dry | No Unusi Condition Not State |
| 230006363 | 01/03/2023 | 15:19 | Tuesday | 23RD ST | TENNESSEE ST | 0 | Not Stated | Driver | West | Proceeding Straight | Driver | East | Proceeding Straight | CVC 21660 | Injury (Complaint of Pain) | Sideswipe | Other Motor Vehicle | No | Dry | No Unusi Condition Not State |
| 220806327 | 11/23/2022 | 10:40 | Wednesday | ILLINOIS ST | HUMBOLDT ST | 156 | North | Driver | East | Making U Turn | Other | South | Proceeding Straight | CVC 21801(a) | Injury (Complaint of Pain) | Broadside | Other Object | No | Dry | No Unusi Condition Not State |
| 220552865 | 08/17/2022 | 14:04 | Wednesday | 03RD ST | 22ND ST | 0 | Not Stated | Driver | North | Making Left Turn | Other | North | Proceeding Straight | CVC 22101(d) | Injury (Complaint of Pain) | Broadside | Train | No | Dry | No Unusi Condition Not State |
| 220361735 | 06/02/2022 | 16:05 | Thursday | ILLINOIS ST | 23RD ST | 0 | Not Stated | Driver | East | Proceeding Straight | Driver | North | Proceeding Straight | CVC 21802(a) | Injury (Complaint of Pain) | Broadside | Other Motor Vehicle | No | Dry | No Unusi Condition Not State |
| 220330649 | 05/20/2022 | 17:08 | Friday | ILLINOIS ST | HUMBOLDT ST | 0 | Not Stated | Bicyclist | South | Proceeding Straight | | | | CVC Unknown | Injury (Complaint of Pain) | Other | Not Stated | No | Dry | No Unusi Condition Not State |
| 220065313 | 01/29/2022 | 21:28 | Saturday | INDIANA ST | 23RD ST | 0 | Not Stated | Bicyclist | East | Proceeding Straight | Driver | South | Proceeding Straight | CVC 22450(a) | Injury (Other Visible) | Broadside | Bicycle | No | Dry | No Unusi Condition Not State |
| 210792225 | 12/01/2021 | 08:03 | Wednesday | ILLINOIS ST | 23RD ST | 0 | Not Stated | Bicyclist | North | Proceeding Straight | Driver | East | Entering Traffic | CVC 21650 | Injury (Complaint of Pain) | Broadside | Bicycle | No | Dry | Obstruction Roadway Constructor Repair Zone |
| 210627713 | 09/27/2021 | 10:32 | Monday | 23RD ST | MINNESOTA ST | 0 | Not Stated | Driver | East | Making Right Turn | Driver | West | Proceeding Straight | CVC 22100(a) | Injury (Complaint of Pain) | Head-On | Other Motor Vehicle | Felony | Dry | No Unusi Condition Not State |
| 210558679 | 08/31/2021 | 09:32 | Tuesday | ILLINOIS ST | 23RD ST | 0 | Not Stated | Driver | East | Proceeding Straight | Other | North | Proceeding Straight | CVC 21802(a) | Injury (Complaint of Pain) | Not Stated | Pedestrian | No | Not Stated | No Unusi Condition Not State |
| 200639449 | 10/23/2020 | 06:28 | Friday | 23RD ST | TENNESSEE ST | 13 | West | Driver | West | Making Left Turn | Driver | South | Making Right Turn | CVC 21801(a) | Injury (Other Visible) | Sideswipe | Other Motor Vehicle | Felony | Dry | No Unusi Condition Not State |

Geographic Extent: Custom Boundary Spatial Intersect: No Restriction (Only within Boundary) Data Range: 04/01/2019 to 03/31/2023 Pull Date: 5/10/2023

| Case ID | Collision Date | Collision Time | Day of Week | Primary Road | Secondary Road | Distance | Direction | Party 1 Type | Party 1 Direction of Travel | Party 1 Movement Preceeding Crash | Party 2 Type | Party 2 Direction of Travel | Party 2 Movement Preceeding Crash | Vehicle Code Violation | Highest Degree of Injury | Type of Collision | Motor Vehicle Involved With | Hit and Run | Road Surface | Road Condition |
|-----------|-------------------|-------------------|----------------|-----------------|-------------------|----------|---------------|-----------------|-----------------------------------|--|-------------------|-----------------------------------|--|------------------------------|----------------------------------|------------------------|--------------------------------------|-------------|-----------------|------------------------------------|
| 200545272 | 09/10/2020 | 14:43 | Thursday | TENNESSEE ST | 23RD ST | 0 | Not Stated | Driver | South | Making Left Turn | Driver | East | Proceeding Straight | CVC 21802(a) | Injury (Complaint of Pain) | Sideswipe | Other Motor Vehicle | No | Dry | No Unusu Condition Not State |
| 200330277 | 06/01/2020 | 21:32 | Monday | 22ND ST | 03RD ST | 82 | West | Driver | West | Proceeding Straight | Parked Vehicle | East | Parked | CVC 21658(a) | Injury (Complaint of Pain) | Sideswipe | Parked Motor Vehicle | Misdemeanor | Dry | No Unusu Condition Not State |
| 200066143 | 01/27/2020 | 08:14 | Monday | 03RD ST | 22ND ST | 0 | Not Stated | Driver | East | Proceeding Straight | Driver | South | Proceeding Straight | CVC Unknown | Injury (Complaint of Pain) | Broadside | Train | No | Dry | No Unusu Condition Not State |
| 190702879 | 09/19/2019 | 23:31 | Thursday | 23RD ST | MINNESOTA ST | 86 | East | Pedestrian | North | Stopped | Driver | East | Proceeding Straight | CVC 21954(a) | Injury (Complaint of Pain) | Vehicle/ Pedestrian | Pedestrian | No | Dry | No Unusu Condition Not State |
| 190644544 | 08/30/2019 | 14:32 | Friday | ILLINOIS ST | 23RD ST | 97 | North | Bicyclist | South | Proceeding Straight | | | | CVC Unknown | Injury (Complaint of Pain) | Other | Not Stated | No | Dry | Constructor Repair Zone/Not Stated |
| 190353159 | 05/17/2019 | 11:24 | Friday | TENNESSEE ST | 22ND ST | 32 | North | Driver | South | Passing Other Vehicle | Driver | South | Merging | CVC 22107 | Injury (Complaint of Pain) | Sideswipe | Other Motor Vehicle | No | Dry | No Unusu Condition Not State |
| 190316072 | 05/03/2019 | 18:44 | Friday | TENNESSEE ST | 22ND ST | 0 | Not Stated | Other | North | Entering Traffic | Driver | East | Proceeding Straight | CVC 23103(a) | Injury (Complaint of Pain) | Broadside | Other Motor Vehicle | No | Dry | Not State Not State |

Geographic Extent: Custom Boundary

Spatial Intersect: No Restriction (Only within Boundary)

Data Range: 04/01/2019 to 03/31/2023

Pull Date: 5/10/2023

Metadata Information

Collision Filters

Database Source: TransBASESF.org
Database Pull Date: 5/10/2023
Collision Level: Injury Collisions
Boundary: Custom Boundary
Collision Dates: 04/01/2019 to 03/31/2023
Collision Month Filter(s): No Restrictions
Collision Distance: Any Distance
Collision Severity Filter(s): No Restrictions
Primary Collision Factor Filter(s): No Restrictions
Collision Type Filter(s): No Restrictions
Intersection/Midblock: No Restriction (Only within Boundary)

Party Filters

Party Involved Type: No Restrictions
Party Involved Gender: No Restrictions
Party Involved Gender: No Restrictions
Party Involved Age: No Restrictions
Party Involved Age: No Restriction
Party Involved Sobriety: No Restrictions
Party Involved Direction of Travel: No Restrictions
Party Involved Direction of Travel: No Restrictions
Party Involved Safety Equipment 1: No Restrictions
Party Involved Safety Equipment 2: No Restrictions
Party Involved Insurance: No Restrictions
Party Involved Other Associated Factors: No Restrictions

Party Involved Movement Preceding Collision: No Restrictions Party Involved Vehicle Type: No Restrictions Party Involved Race: No Restrictions Party Involved Special Info: No Restrictions Party Involved Autonomous Vehicle: No Restrictions

Victim Filters

Victim Involved Role: No Restrictions
Victim Involved Degree of Injury: No Restrictions
Victim Involved Age: No Restriction
Victim Involved Seating Position: No Restrictions
Victim Involved Safety Equipment: No Restrictions
Victim Involved Ejected: No Restrictions

Environmental Filters

Neaest Traffic Control: No Restriction Intersecting Speed Limit: No Restriction Intersecting Network: No Restriction Intersecting Street Class: No Restriction Weather Description: No Restrictions Lighting Description: No Restrictions