

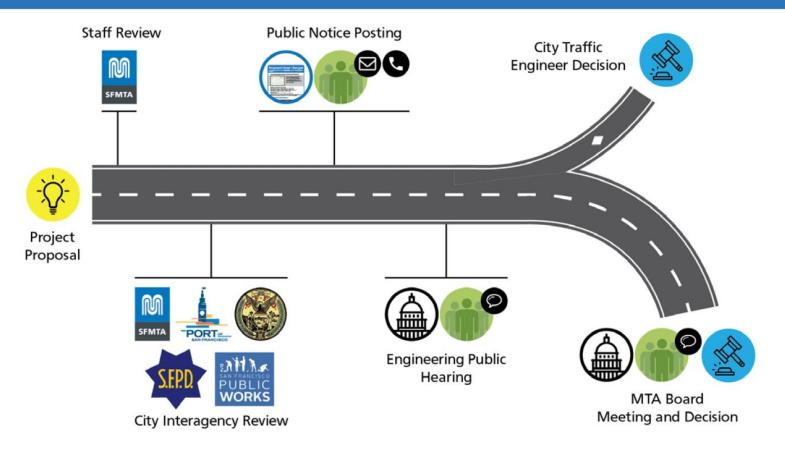
# September 1, 2023 Engineering Public Hearing

https://sfmta.com/enghearing Conference Line: 1-415-523-2709 Conference ID: 396 848 05#

Please sign up to speak at <u>SFMTA.com/ENGSpeakerCard</u>

### **Proposed Street Changes**

How does a proposed street change get approved?



https://www.sfmta.com/committees/engineering-public-hearings

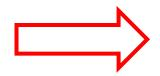


### **Public Hearing Decision Posting**

Results will be posted by 5 PM next Friday

sfmta.com/engineering

Select Meeting from List of Past Meetings





М SFMTA



# September 1, 2023 Engineering Public Hearing

https://sfmta.com/enghearing Conference Line: 1-415-523-2709 Conference ID: 396 848 05#

Please sign up to speak at <u>SFMTA.com/ENGSpeakerCard</u>

1. ESTABLISH - RESIDENTIAL PERMIT PARKING AREA I (Eligibility only, no signs) 235 Valencia Street (Supervisor District 9) (Requires approval by the SFMTA Board) Gerry Porras, gerry.porras@sfmta.com



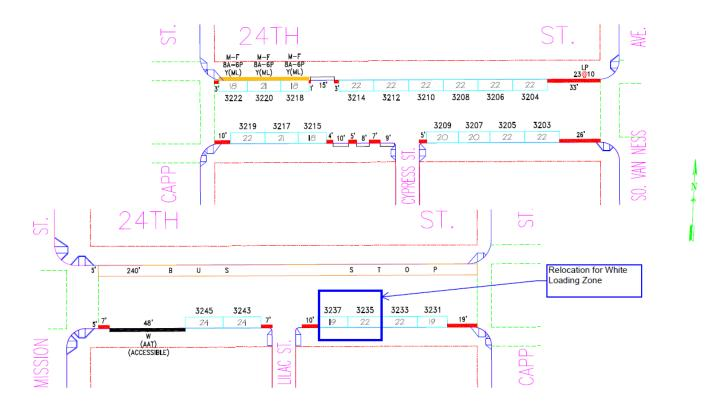


Conference Line: 1-415-523-2709 (conference ID: 396 848 05#)



#### 2. RESCIND – GENERAL METERED PARKING

ESTABLISH – WHITE ZONE, PASSENGER LOADING, AT ALL TIMES 24th Street, south side, from 10 feet to 51 feet east of Lilac Street (removes 2 general metered parking spaces) (Supervisor District 9) (Approvable by the City Traffic Engineer) Amy Chun, amy.chun@sfmta.com






Conference Line: 1-415-523-2709 (conference ID: 396 848 05#)



#### **3. ESTABLISH – STOP Signs**

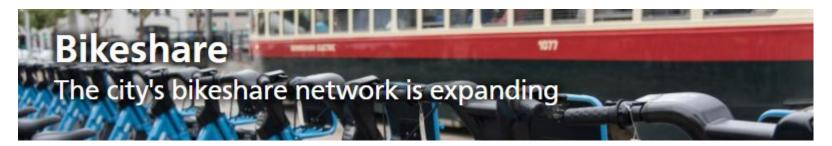
Tennessee Street, northbound and southbound, at 25th Street (Supervisor District 10) (Approvable by the City Traffic Engineer) Michael Tsai, michael.tsai@sfmta.com






Conference Line: **1-415-523-2709** (conference ID: 396 848 05#) To comment on an item, press \*5 to raise hand and \*6 to unmute when prompted.





### https://www.sfmta.com/getting-around/bike/bike-share



#### **Quick Links**

Overview | Equity | Bikeshare's Purpose | System Planning and Station Siting | Bay Area Bike Share Pilot | Stationless Bikeshare | Bikeshare Data



<u>17th Street, between Potrero Avenue and Mississippi Street – 17th Street Ouick Build</u> 4(a).ESTABLISH – CLASS IV BIKEWAY

17th Street, eastbound and westbound, between Potrero Avenue and Mississippi Street (Approvable by the City Traffic Engineer)

#### 4(b).ESTABLISH – STOP SIGNS

17th Street, eastbound and westbound at Carolina Street, making this intersection an all- way stop (Approvable by the City Traffic Engineer)

#### 4(c).ESTABLISH – NO PARKING ANY TIME

- A. 17th Street, south side, between Potrero Avenue and San Bruno Street (delineator- protected bikeway)
- B. 17th Street, south side, between Vermont Street and Arkansas Street (delineator- protected bikeway)
- C. 17th Street, north side, between Arkansas Street and Connecticut Street (delineator- protected bikeway)
- D. 17th Street, south side, between Connecticut Street and Missouri Street (delineator- protected bikeway)
- E. 17th Street, north side, between Missouri Street and Mississippi Street (delineator- protected bikeway)
- F. 17th Street, north side, from Rhode Island Street to 38 feet easterly (daylighting and hydrant)



Conference Line: 1-415-523-2709 (conference ID: 396 848 05#)



G. 17th Street, north side, from De Haro Street to 30 feet westerly (hydrant)
H. 17th Street, north side, from De Haro Street to 61 feet easterly (daylighting and hydrant)
I. 17th Street, north side, from Carolina Street to 36 feet westerly (hydrant)
J. 17th Street, north side, from Wisconsin Street to 36 feet westerly (hydrant)
K. 17th Street, north side, from Wisconsin Street to 34 feet easterly (daylighting and hydrant)
L. 17th Street, north side, from Arkansas Street to 40 feet westerly (hydrant)
M. 17th Street, south side, from Connecticut Street to 35 feet westerly (daylighting and hydrant)
N. 17th Street, north side, from Missouri Street to 36 feet westerly (hydrant)
O. 17th Street, south side, from Texas Street to 33 feet westerly (daylighting and hydrant)
(Requires approval by the SFMTA Board)

#### 4(d).ESTABLISH – RED ZONES

A. 17th Street, north side, from Potrero Avenue to 20 feet easterly

- B. Kansas Street, east side, from 17th Street to 10 feet southerly
- C. De Haro Street, west side, from 17th Street to 10 feet northerly
- D. Carolina Street, west side, from 17th Street to 10 feet northerly
- E. 17th Street, south side, from Arkansas Street to 10 feet easterly
- F. 17th Street north side, from Connecticut Street to 20 feet easterly
- G. Connecticut Street, east side, from 10 feet to 20 feet south of 17th Street (expands existing 10foot flag stop red zone to 20 feet)
- H. Texas Street, east side, from 17th Street to 10 feet southerly
- I. 17th Street, south side, from Mississippi Street to 10 feet westerly



Conference Line: 1-415-523-2709 (conference ID: 396 848 05#)



- J. 17th Street, north side, from Mississippi Street to 10 feet easterly
- K. Mississippi Street, west side, from 17th Street to 10 feet northerly (Approvable by the City Traffic Engineer)

4(e).RESCIND – YELLOW ZONE, COMMERCIAL LOADING, 30-MINUTE TIME LIMIT, 8 AM TO 6 PM, MONDAY THROUGH FRIDAY 17th Street, south side, from 13 feet to 37 feet east of Vermont Street (24-foot yellow zone) (Approvable by the City Traffic Engineer)

4(f).ESTABLISH – YELLOW ZONE, COMMERCIAL LOADING, 30-MINUTE TIME LIMIT, 8 AM TO 6 PM, MONDAY THROUGH FRIDAY Vermont Street, east side, from 10 feet to 50 feet south of 17th Street (40-foot yellow zone) (Approvable by the City Traffic Engineer)

4(g).RESCIND – YELLOW METERED LOADING ZONE, 30-MINUTE TIME LIMIT, 7 AM TO 1 PM, MONDAY THROUGH SATURDAY, 7 PM TO 9 AM DAILY 17th Street, south side, from 20 feet to 112 feet west of Rhode Island Street (4 yellow metered stalls) (Approvable by the City Traffic Engineer)

4(h).ESTABLISH – YELLOW METERED LOADING ZONE, 30-MINUTE TIME LIMIT, 7 AM TO 1 PM, MONDAY THROUGH SATURDAY, 7 PM TO 9 AM, DAILY Rhode Island Street, west side, from 4 feet to 23 feet south of 17th Street (converting stall #402



Conference Line: 1-415-523-2709 (conference ID: 396 848 05#)



to a yellow meter)

Rhode Island Street, west side, from 55 feet to 73 feet south of 17th Street (converting stall 406 to a yellow meter) (Approvable by the City Traffic Engineer)

4(i).ESTABLISH – YELLOW ZONE, COMMERCIAL LOADING, 30-MINUTE TIME LIMIT, 7 AM TO 1 PM, MONDAY THROUGH SATURDAY, 7 PM TO 9 AM, DAILY Kansas Street, east side, from 10 feet to 56 feet south of 17th Street (46-foot yellow zone) (Approvable by the City Traffic Engineer)

4(j).RESCIND – GREEN METERED PARKING ZONE, 10 MINUTE TIME LIMIT, 9 AM TO 6 PM, MONDAY THROUGH SATURDAY 17th Street, south side, from 42 feet to 82 feet east of De Haro Street (two green metered stalls #1713 and #1715) (Approvable by the City Traffic Engineer)

4(k).ESTABLISH – GENERAL METERED LOADING ZONE, 5 MINUTE TIME LIMIT, 9 AM TO 6 PM, MONDAY THROUGH SATURDAY De Haro Street, east side, from 20 feet to 61 feet south of 17th Street (converting stalls #403 and #405) (Approvable by the City Traffic Engineer)

4(I).RESCIND – YELLOW LOADING ZONE, 30-MINUTE TIME LIMIT, 8 AM TO 6 PM, MONDAY THROUGH FRIDAY 17th Street, north side, from 20 feet to 57 feet east of Carolina Street (37-foot yellow zone)



Conference Line: 1-415-523-2709 (conference ID: 396 848 05#)



(Approvable by the City Traffic Engineer)

4(m).ESTABLISH – YELLOW LOADING ZONE, 30-MINUTE TIME LIMIT, 8 AM TO 6 PM, MONDAY THROUGH FRIDAY 17th Street, north side, from 10 feet to 71 feet east of Carolina Street (61-foot yellow zone) (Approvable by the City Traffic Engineer)

4(n).RESCIND – NO PARKING, EXCEPT BICYCLES RESCIND – BIKE SHARE STATION 17th Street, south side, from 10 feet to 86 feet west of Arkansas Street (72-foot bike share station plus red zone) (Approvable by the City Traffic Engineer)

4(o).ESTABLISH – NO PARKING, EXCEPT BICYCLES ESTABLISH – BIKE SHARE STATION 17th Street, north side, from 40 feet to 115 feet west of Arkansas Street (72-foot bike share station plus red zone) (Approvable by the City Traffic Engineer)

4(p).ESTABLISH – YELLOW ZONE, COMMERCIAL LOADING, 30-MINUTE TIME LIMIT, 8 AM TO 6 PM, MONDAY THROUGH FRIDAY Connecticut Street, east side, from 20 feet to 60 feet south of 17th Street (40-foot yellow zone) (Approvable by the City Traffic Engineer)

4(q).RESCIND – WHITE ZONE, PASSENGER LOADING, 5 PM TO 1 AM, DAILY



Conference Line: 1-415-523-2709 (conference ID: 396 848 05#)



17th Street, south side, from 34 feet to 75 feet east of Missouri Street (41-foot white zone) (Approvable by the City Traffic Engineer)

4(r).ESTABLISH – DUAL-USE ZONE: YELLOW ZONE, COMMERCIAL LOADING,30- MINUTE LIMIT, NOON TO 6 PM, DAILY AND GENERAL LOADING ZONE, 6 PM TO 1 AM, DAILY 17th Street, south side, from 38 feet to 79 feet east of Missouri Street (41-foot combo white/yellow zone) (Approvable by the City Traffic Engineer)

4(s).ESTABLISH – YELLOW ZONE, COMMERCIAL LOADING, 3 PM TO 6 PM 17th Street, south side, from 79 feet to 99 feet east of Missouri Street (20-foot yellow zone) (Approvable by the City Traffic Engineer)

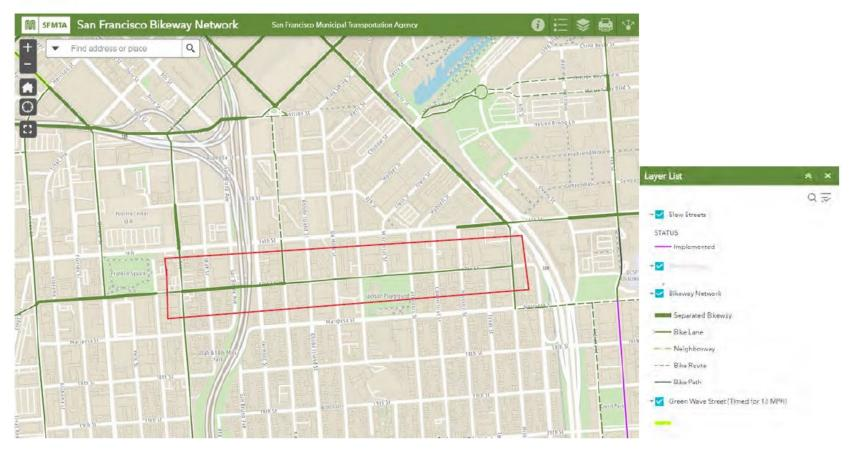
(Supervisor Districts 9 & 10) Laura Stonehill, laura.stonehill@sfmta.com



Conference Line: 1-415-523-2709 (conference ID: 396 848 05#)



#### **Bike Map**





Conference Line: 1-415-523-2709 (conference ID: 396 848 05#)



### **PUBLIC COMMENT**



Conference Line: 1-415-523-2709 (conference ID: 396 848 05#)




### **Public Hearing Decision Posting**

Results will be posted by 5 PM next Friday

sfmta.com/engineering

Select Meeting from List of Past Meetings





М SFMTA



### Next Engineering Public Hearing September 22, 2023

https://sfmta.com/enghearing Conference Line: 1-415-523-2709 Conference ID: 396 848 05#