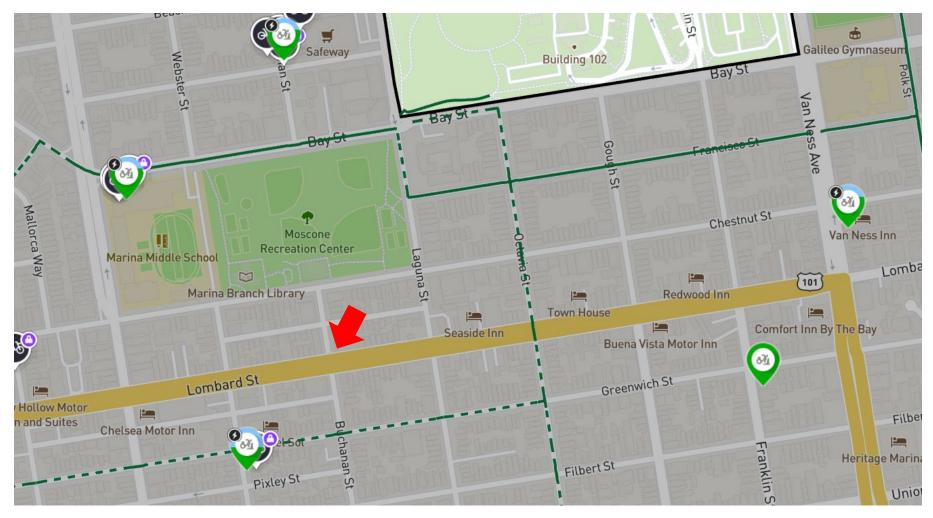
SFMTA - TASC SUMMARY SHEET						
<b>PreStaff_Date:</b> 8/15/2023	Public Hearing Consent	No objections:				
Requested_by: SFMTA	X Public Hearing Regular	Item Held:				
Handled: Laura Stonehill (646-4320)	☐ Informational / Other	Other:				
Section Head : M. Sallaberry MS	PH - Regular					
Location: Buchanan Street at Lombard Street						
Subject: Bike Share Station						
PROPOSAL / REQUEST: ESTABLISH – NO STOPPING EXCEPT BICYCLES ESTABLISH – BIKE SHARE STATION Buchanan Street, east side, from 22 feet to 85 feet north of Lombard Street (63-foot station) (Supervisor District 2) Proposal for a Bay Wheels bike share station in the parking lane on the east side of Buchanan Street, north of Lombard, adjacent to 3322 Buchanan. Laura Stonehill, laura.stonehill@sfmta.com						
BACKGROUND INFORMATION / CC Stations with bicycles are 6 feet wide and the station. Stations are solar powered vi No excavation is necessary. - no bike lane - no MUNI lines Grid B20 23-dock station	d 4 feet tall with a 7.8 foot tall kiosk ar					

CHECK IF PREPARING SEPARATE SFMTA BOARD CALENDAR ITEM FOR PROPOSAL:

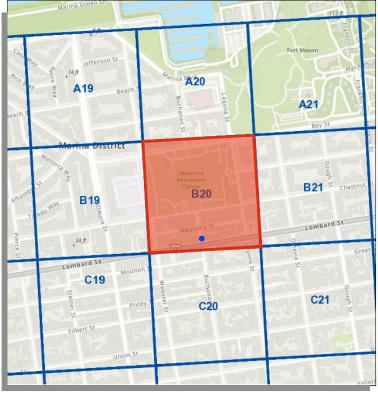
Existing station map (green pins are stations)



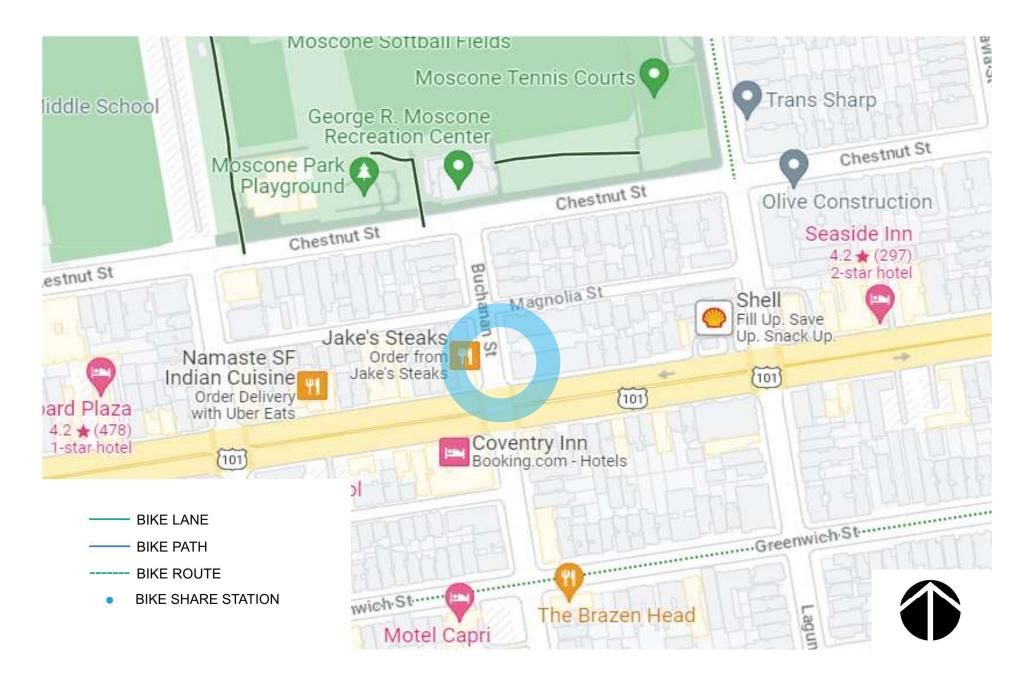




Stand Pipe Parking Meters O PM +0+ Fire Hydrants (High Pressure) O Tree With Grate/Well Fire Hydrants (Low Pressure) +0+ Proposed Red Curb R/C Street Light with Arm 0 Proposed Blue Curb  $\odot$ Street Light B/C Proposed Yellow Curb Utility Pole Y/C Signal Pole Proposed Green Curb  $O \rightarrow I >$ G/C Proposed White Curb ABBREVIATIONS W/C TC = TRASH CAN TYP. = TYPICAL UC = UTILITY CABINET V = UTILITY VALVE UV = UTILITY VALVE BS = BUS SHELTER BR = BIKE RACK CC = TRAFFIC SIGNAL CONTROLLER CABINET DI = TRAFFIC SIGNAL CL DI = DRAINAGE INLET DW = DRIVEWAY LF = LINFAD = LINEAR FEET = MAIL BOX = MANHOLE R/C = EXISTING RED CURBMB B/C = EXISTING BLUE CURBMH Y/C = EXISTING YELLOW CURB

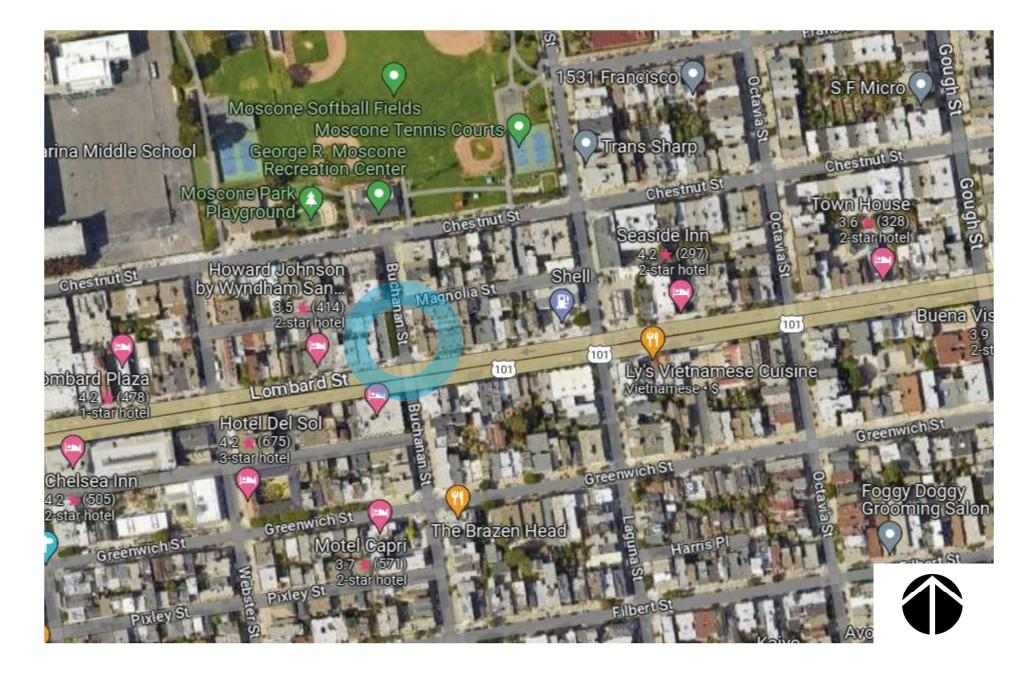


Station Site and Plan



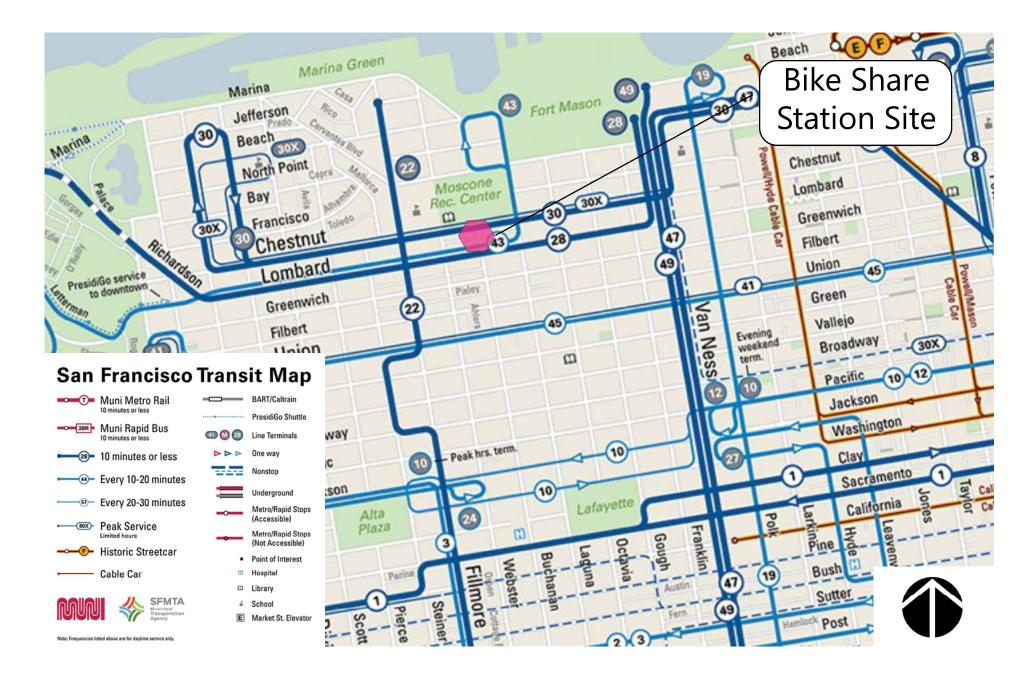


Bay Wheels Bike Facilities Map



baywheels


Bay Wheels Aerial Map





Bay Wheels San Francisco Transit Map

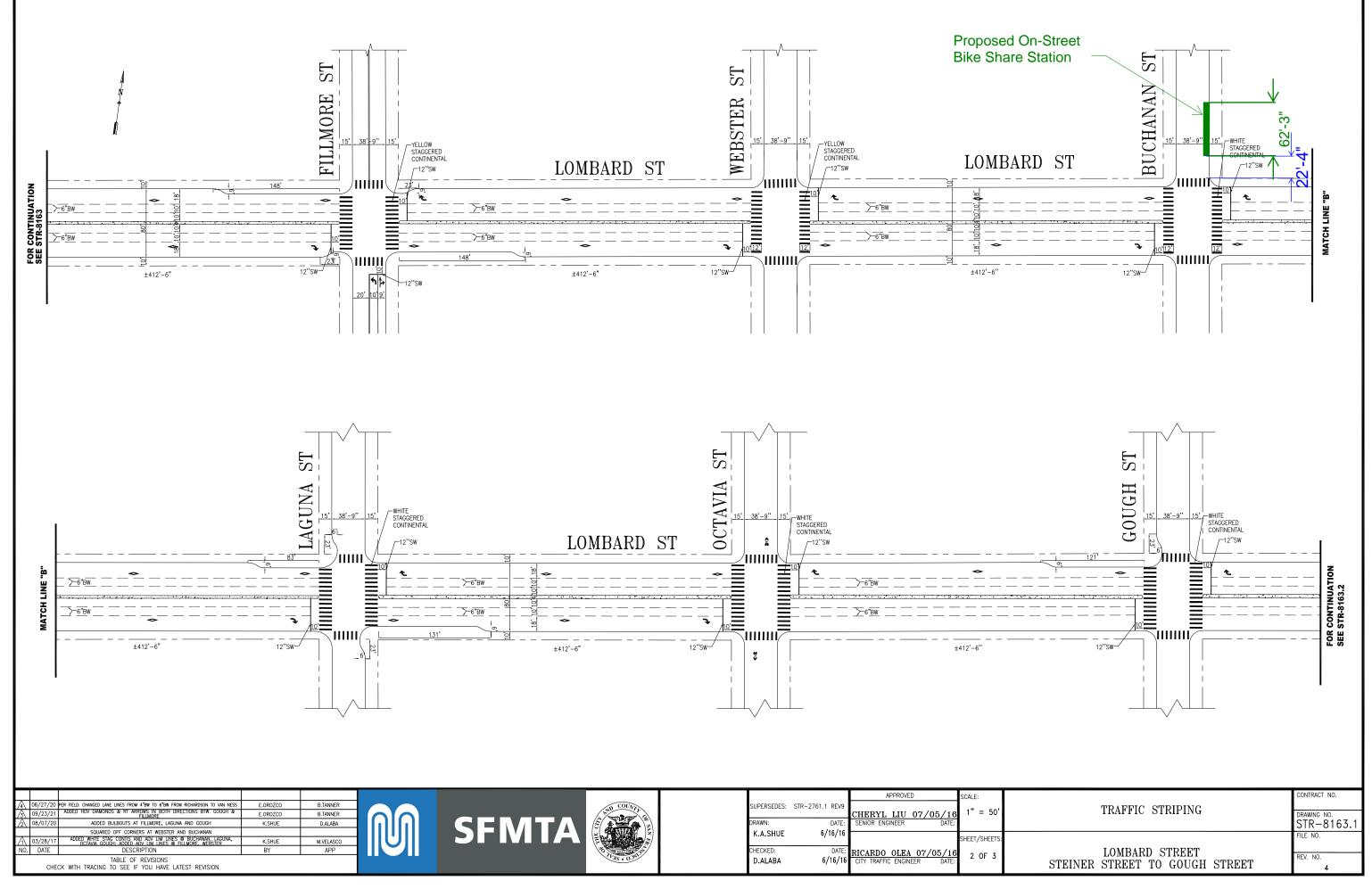




south **bay**wheels

Bay Wheels Photo Array

EAST



FILE NAME: DATE:



DEC 22 2015

# SAN FRANCISCO PLANNING DEPARTMENT

		Notice of Exemption		
	11.	Approval Date:	December 18, 2015	CA 94103-2479
POSTED OT		Case No.: Project Title: Zoning: Block/Lot: Lot Size: Lead Agency:	2015-005492ENV, SFMTA Bay Area Bicycle Share Project	Reception:
			Citywide in San Francisco, primarily within the	415.558.6378
			public right-of-way	
			Not applicable, primarily in the public right of way	415.558.6409
	- 11		Not applicable, primarily in the public right of way	Planning
	11		Not applicable, primarily in the public right of way	Information: 415.558.6377
			San Francisco Planning Department 2015-060	410.000.0077
	1	Project Sponsor:	Heath Maddox, San Francisco Municipal Transportation Agency	
			415-701-4789	
	0		heath.maddox@sfmta.com ENDORSED	
	F	Staff Contact:	Debra Dwyer FTIED	
			415-575-9031 SAN FRANCISCO County Clerk	
			debra.dwyer@sfgov.org	
To:		County Clerk, City and County of San Francisco		
		City Hall Room 168	by: FANNY WONG	
		1 Dr. Carlton B. Go		
		San Francisco, CA		

Pursuant to the California Environmental Quality Act (CEQA), the Guidelines of the Secretary for Resources, and San Francisco requirements, this Notice of Exemption is transmitted to you for filing. At the end of the posting period, please return this Notice to the Staff Contact with a notation of the period it was posted.

Attached fee: \$60 filing fee

# **PROJECT DESCRIPTION:**

The San Francisco Municipal Transportation Agency (SFMTA) proposes to implement a city-wide bicycle sharing system in San Francisco as part of the regional Bay Area Bicycle Share (BABS) system described in detail below. The current regional bicycle share system in San Francisco is a pilot project managed by the Bay Area Air Quality Management District (BAAQMD). The regional BABS system will transfer to the Metropolitan Transportation Commission (MTC) for program oversight at the end of 2015. As part of a BABS pilot project initiated on August 29, 2013, the system operator installed approximately 35 bicycle share stations with input from the SFMTA, comprising 350 bicycles within the public right-of-way, located generally in the northeast section of the City. The proposed project would maintain and upgrade the existing 35 pilot bicycle share stations, and expand the BABS system within San Francisco to comprise a total of approximately 450 stations and 4,500 bicycles across the City and County of San Francisco (San Francisco).

## CASE NO. 2015-005492ENV

SFMTA Bay Area Bicycle Share Project

Citywide in San Francisco, primarily within the public right-of-way

### **DETERMINATION:**

The City and County of San Francisco decided to carry out or approve the project on December 18, 2015. The San Francisco Board of Supervisors (BOS) approved a coordination agreement with the Metropolitan Transportation Commission (MTC), other local partners in the East and South Bay, and the bicycle share operator to carry out the Bay Area Bicycle Share Program, which would be overseen in San Francisco by the San Francisco Municipal Transportation Agency (SFMTA) on December 8, 2015. The agreement was provided to Mayor Lee for his signature and becomes effective upon signing or when ten days have passed. A copy of documents related to this action may be examined at the San Francisco Board of Supervisors, City Hall, 1 Carlton B. Goodlett Place Room 244, San Francisco, CA, 94102 in File Number 151144.

1. An Exemption from Environmental Review has been prepared pursuant to the provisions of CEQA under:

\_\_\_\_Ministerial (Sec. 21080(b)(1); 15268)

\_\_\_\_Declared Emergency (Sec. 21080(b)(3); 15269(a))

Emergency Project (Sec. 21080(b)(4); 15269(b)(c))

X Categorical Exemption, Class 3, Section 15303

\_\_Statutory Exemption, State code number: \_\_\_

Community Plan Exemption (Sec. 21083.3; 15183)

2. This project in its approved form has been determined to be exempt from environmental review because it would result in the installation of up to 450 bicycle sharing stations throughout San Francisco, primarily within the public right-of-way and on some parcels. The proposed individual stations are portable, modular, and would be solar and battery powered, and would thus not involve excavation or utility connections. The bicycle sharing station equipment is small in scale and massing relative to surrounding buildings or sites. Bicycle facilities and infrastructure are common sights within the urban environment. There would be no potential for significant environmental impacts at either a project or cumulative level. Therefore, the proposed project would be exempt from environmental review under Class 3.

John Rahaim **Planning Director** 

300\$

By Sarah B. Jones **Environmental Review Officer** 

December 22, 2015 Date

cc: Heath Maddox, SFMTA Interested parties