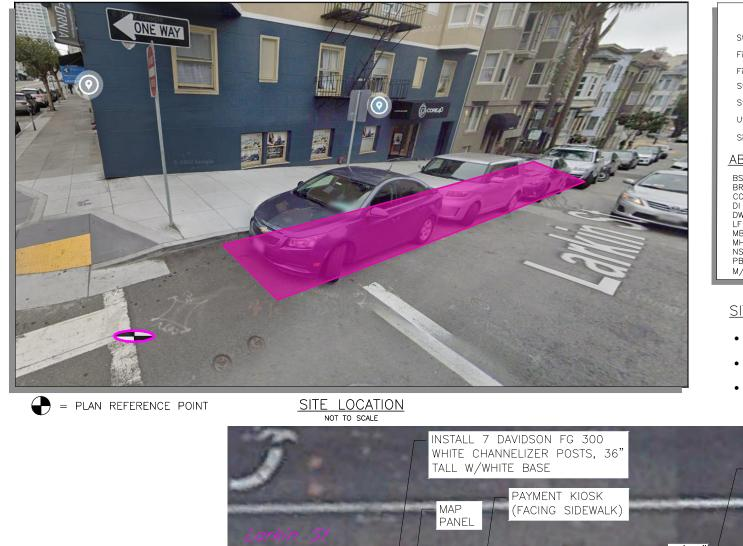
SFMTA - TASC SUMMARY SHEET

JEINTA - TASC SUMMAR			
PreStaff_Date: 9/5/2023	Consent No ol	bjections:	
Requested_by: SFMTA	Regular Item	Held:	
Handled: Laura Stonehill (646-4320)	Other Other	r:	
Section Head : M. Sallaberry MS PH - Regular			
Location: Larkin Street at California Street			
Subject: Bike Share Station			
PROPOSAL / REQUEST: ESTABLISH – NO STOPPING EXCEPT BICYCLES ESTABLISH – BIKE SHARE STATION Larkin Street, east side, from California Street to 70 feet southerly (62-foot station with red zones) (Supervisor District 3)			
Proposal for a Bay Wheels bike share station in the parking lane on the east side of Larkin, south of California, adjacent to Core 40 gym.			
Laura Stonehill, laura.stonehill@sfmta.com			
 BACKGROUND INFORMATION / COMMENTS Stations with bicycles are 6 feet wide and 4 feet tall with a 7.8 foot tall kiosk and map panel at the southern end of the station. Stations are solar powered via a panel system that extends vertically from the kiosk. No excavation is necessary. - no bike facilities - no Muni 			
Grid F23-3 23-dock station			
HEARING NOTIFICATION AND PROCESSING NOTES:		TAL CLEARANCE BY: Attached Pending	
CHECK IF PREPARING SEPARATE SFMTA BOARD CALENDAR ITEM FOR PROPOSAL:			

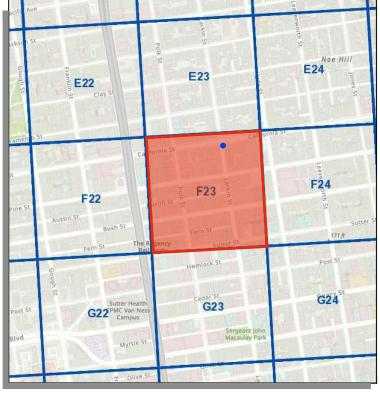


Stand Pipe	⟨→ ^{SP}	Parking Meters	O PM
Fire Hydrants (High Pressure)	+0+	Tree With Grate/Well	Õ
Fire Hydrants (Low Pressure) Street Light with Arm	+0+ •0	Proposed Red Curb	R/C
Street Light	\odot	Proposed Blue Curb —	B/C
Utility Pole		Proposed Yellow Curb —	Y/C
Signal Pole		Proposed Green Curb —	G/C
ABBREVIATIONS		Proposed White Curb —	W/C
BS = BUS SHELTER BR = BIKE RACK CC = TRAFFIC SIGNAL CONTROLLER DI = DRAINAGE INLET DW = DRIVEWAY LF = LINEAR FEET MB = MAIL BOX MH = MANHOLE NS = NEWSPAPER STAND PB = PULL BOX M/C = MOTORCYCLE	CABINET	$\begin{array}{rcl} TC &=& TRASH\;CAN\\ TYP. &=& TYPICAL\\ UC &=& UTILITY\;CABINET\\ V &=& UTILITY\;VALVE\\ UV &=& UTILITY\;VAULT\\ R/C &=& EXISTING\;RED\;CUF\\ B/C &=& EXISTING\;BLUE\;CU\\ Y/C &=& EXISTING\;GELV\\ G/C &=& EXISTING\;GFEEN\;C\\ W/C &=& EXISTING\;WHITE\;C\\ \end{array}$	IRB CURB CURB

<u>SITE NOTES</u>

- ON-STREET SITE
- ADJACENT TO 1390 LARKIN ST (CORE 40)
- ON STREET PARKING

	\mathbf{V}	NOT TO SCALE			
			STALL 7 DAVIDSON FG 300 HITE CHANNELIZER POSTS, 36" LL W/WHITE BASE PAYMENT KIOSK (FACING SIDEWALK)	INSTALL 75 L.F. OF 6" THERMOPLASTIC STRIPE	
		Larkin St	4'-6"	62'-3" 60'-3" 14'-9"	TES (23 DOCKS)
		FACE OF CURB	0, 11, 0 0, 11, 0	BACK OF SIDEWALK	PR/C 5' 70'-3"
				The Barry	
				SITE PLAN	0 5 10 EN DIMENSIONS TAKE PRECEDENCE OVER SCALED MEASUREMENTS
CADD FILE	REVISIONS NO. DATE DESCRIPTION BY		BY: CMV D BY: CMV	■	STATION TYPE: Standard On-Stre STATION ID: SF-F23-3
		185 Berry Street	D BY: CMV 7/27/23	baywheels	PLATES: 6 DOCKS: 23
\square		San Francisco, CA 94107 PROJECT			KIOSKS: 1



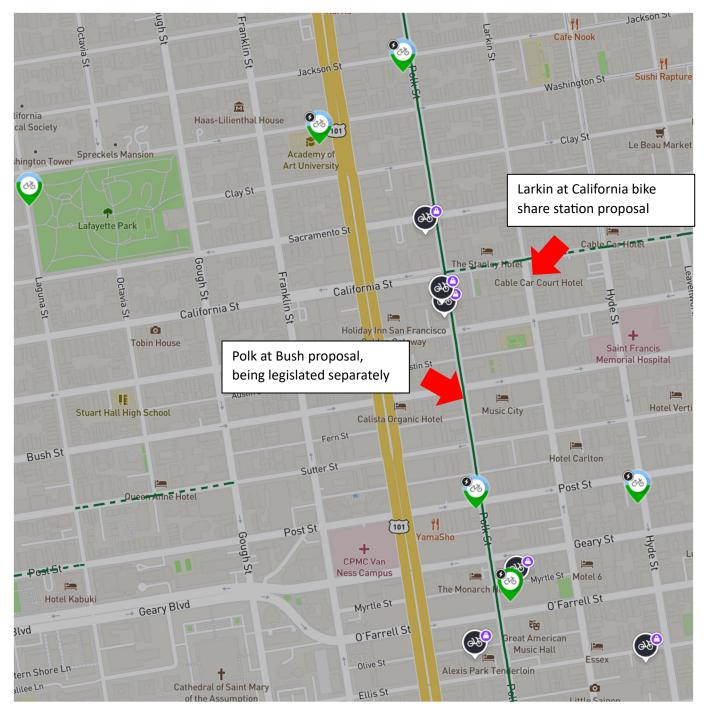
VICINITY MAP

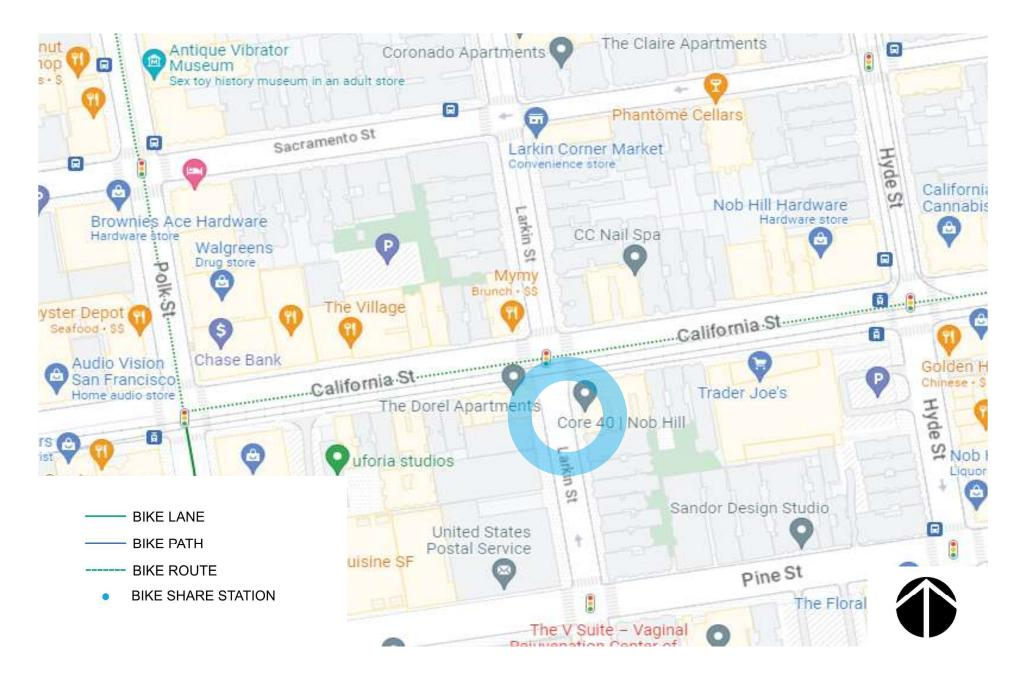


ENTS

-Street Station Site and Plan SF-F23-3 LARKIN ST AT CALIFORNIA ST

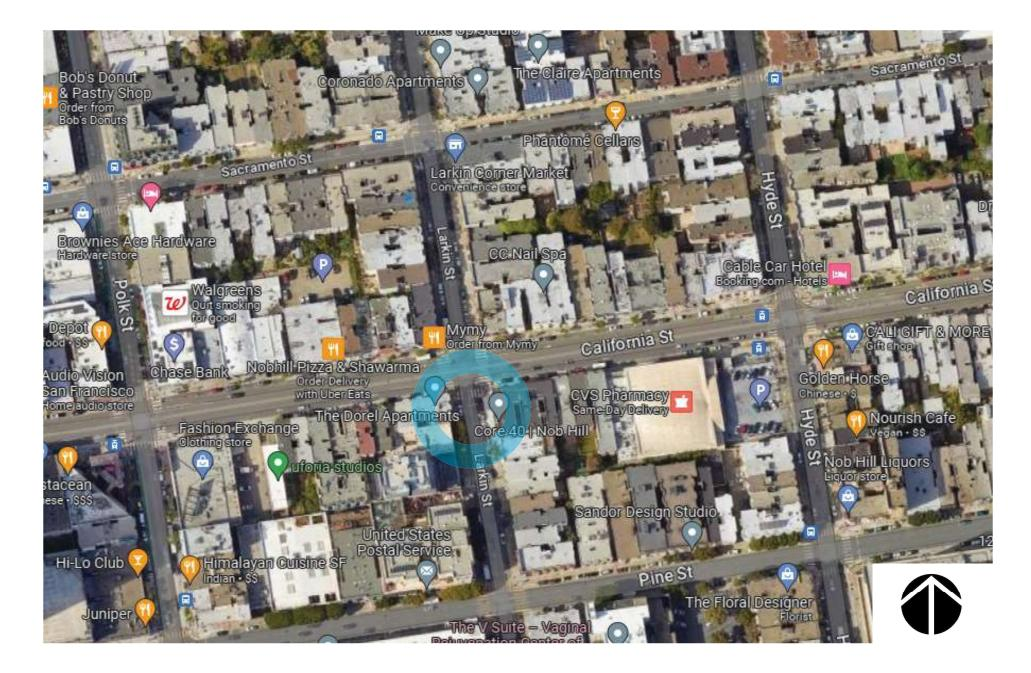
Existing station map (green pins are stations)





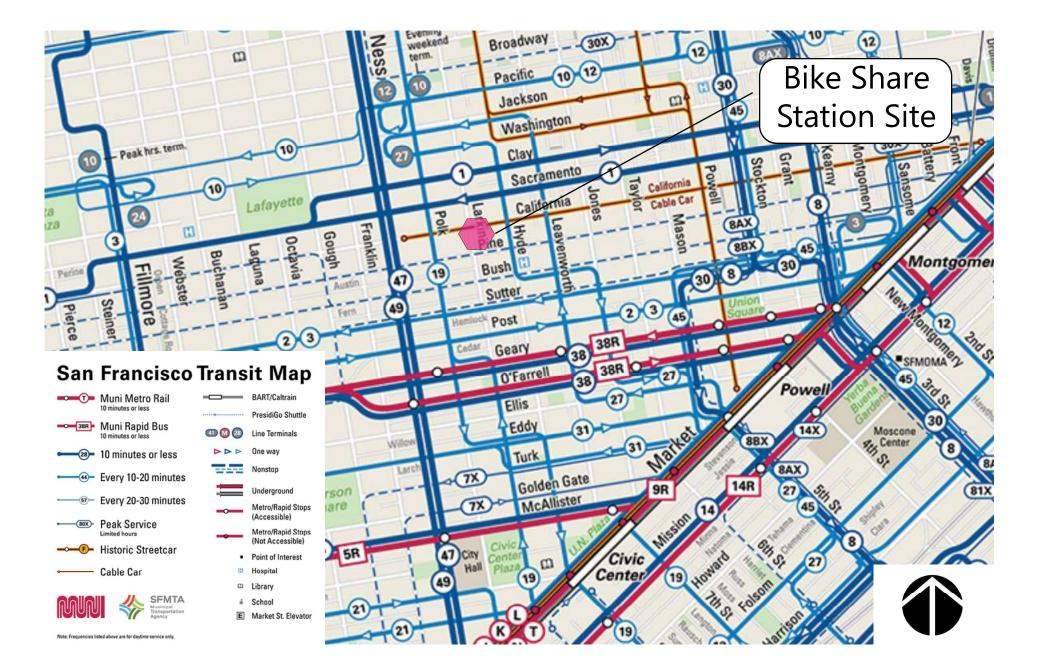


Bay Wheels Bike Facilities Map



baywheels

Bay Wheels Aerial Map

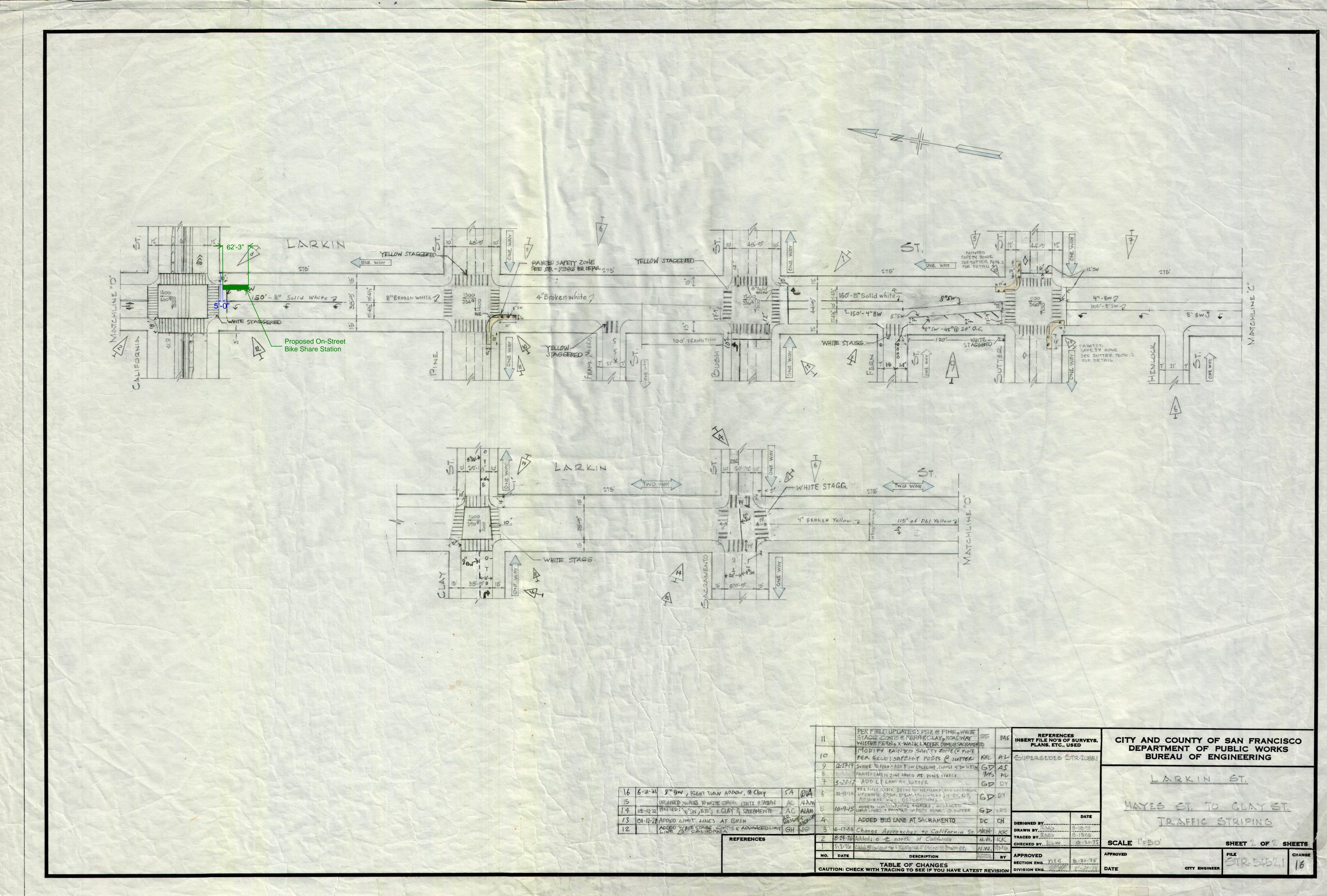




Bay Wheels San Francisco Transit Map









DEC 22 2015

SAN FRANCISCO PLANNING DEPARTMENT

		Notice of Exemption			
	11.	Approval Date:	December 18, 2015	CA 94103-2479	
3		Case No.:	2015-005492ENV, SFMTA Bay Area Bicycle Share Project	Reception:	
2		Project Title:	Citywide in San Francisco, primarily within the	415.558.6378	
5			public right-of-way	Fax:	
		Zoning:	Not applicable, primarily in the public right of way	415.558.6409	
	- 11	Block/Lot:	Not applicable, primarily in the public right of way	Planning	
	11	Lot Size:	Not applicable, primarily in the public right of way	Information: 415.558.6377	
		Lead Agency:	San Francisco Planning Department 2015-060	410.000.0077	
A	1	Project Sponsor:	Heath Maddox, San Francisco Municipal Transportation Agency		
OSTEL			415-701-4789		
SC	0		heath.maddox@sfmta.com ENDORSED		
P	F	Staff Contact:	Debra Dwyer FTIED		
			415-575-9031 SAN FRANCISCO County Clerk		
			debra.dwyer@sfgov.org		
To:		County Clerk, City	and County of San Francisco		
		City Hall Room 168	by: FANNY WONG		
		1 Dr. Carlton B. Go			
		San Francisco, CA			

Pursuant to the California Environmental Quality Act (CEQA), the Guidelines of the Secretary for Resources, and San Francisco requirements, this Notice of Exemption is transmitted to you for filing. At the end of the posting period, please return this Notice to the Staff Contact with a notation of the period it was posted.

Attached fee: \$60 filing fee

PROJECT DESCRIPTION:

The San Francisco Municipal Transportation Agency (SFMTA) proposes to implement a city-wide bicycle sharing system in San Francisco as part of the regional Bay Area Bicycle Share (BABS) system described in detail below. The current regional bicycle share system in San Francisco is a pilot project managed by the Bay Area Air Quality Management District (BAAQMD). The regional BABS system will transfer to the Metropolitan Transportation Commission (MTC) for program oversight at the end of 2015. As part of a BABS pilot project initiated on August 29, 2013, the system operator installed approximately 35 bicycle share stations with input from the SFMTA, comprising 350 bicycles within the public right-of-way, located generally in the northeast section of the City. The proposed project would maintain and upgrade the existing 35 pilot bicycle share stations, and expand the BABS system within San Francisco to comprise a total of approximately 450 stations and 4,500 bicycles across the City and County of San Francisco (San Francisco).

CASE NO. 2015-005492ENV

SFMTA Bay Area Bicycle Share Project

Citywide in San Francisco, primarily within the public right-of-way

DETERMINATION:

The City and County of San Francisco decided to carry out or approve the project on December 18, 2015. The San Francisco Board of Supervisors (BOS) approved a coordination agreement with the Metropolitan Transportation Commission (MTC), other local partners in the East and South Bay, and the bicycle share operator to carry out the Bay Area Bicycle Share Program, which would be overseen in San Francisco by the San Francisco Municipal Transportation Agency (SFMTA) on December 8, 2015. The agreement was provided to Mayor Lee for his signature and becomes effective upon signing or when ten days have passed. A copy of documents related to this action may be examined at the San Francisco Board of Supervisors, City Hall, 1 Carlton B. Goodlett Place Room 244, San Francisco, CA, 94102 in File Number 151144.

1. An Exemption from Environmental Review has been prepared pursuant to the provisions of CEQA under:

____Ministerial (Sec. 21080(b)(1); 15268)

____Declared Emergency (Sec. 21080(b)(3); 15269(a))

Emergency Project (Sec. 21080(b)(4); 15269(b)(c))

X Categorical Exemption, Class 3, Section 15303

__Statutory Exemption, State code number: ___

Community Plan Exemption (Sec. 21083.3; 15183)

2. This project in its approved form has been determined to be exempt from environmental review because it would result in the installation of up to 450 bicycle sharing stations throughout San Francisco, primarily within the public right-of-way and on some parcels. The proposed individual stations are portable, modular, and would be solar and battery powered, and would thus not involve excavation or utility connections. The bicycle sharing station equipment is small in scale and massing relative to surrounding buildings or sites. Bicycle facilities and infrastructure are common sights within the urban environment. There would be no potential for significant environmental impacts at either a project or cumulative level. Therefore, the proposed project would be exempt from environmental review under Class 3.

John Rahaim **Planning Director**

300\$

By Sarah B. Jones **Environmental Review Officer**

December 22, 2015 Date

cc: Heath Maddox, SFMTA Interested parties