

Existing

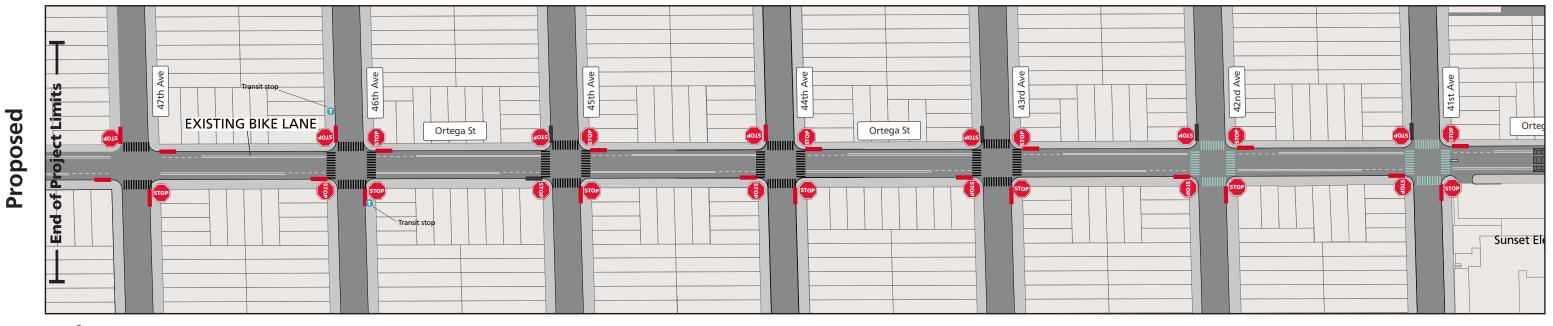
Proposed Ortega Street Neighborway Design

Ortega Street between 47th Avenue and 41st Avenue



← Westbound towards Great Highway





Legend



Stop Sign



Intersection Daylighting



Existing Driveway/Ramp at Intersection Approach



Proposed Continental Crosswalk



Existing Continental crosswalks





Proposed Painted Safety Zone



Proposed Speed Cushion



Existing Speed Hump





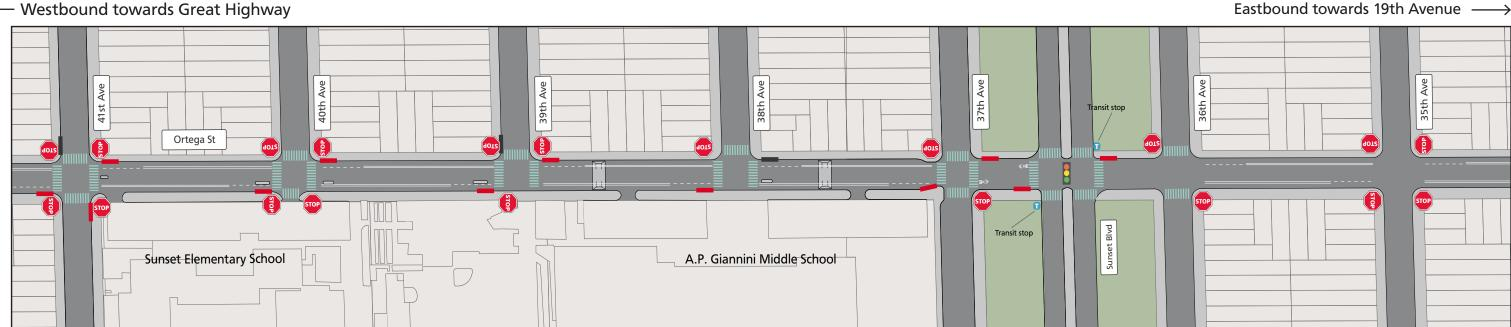
Existing

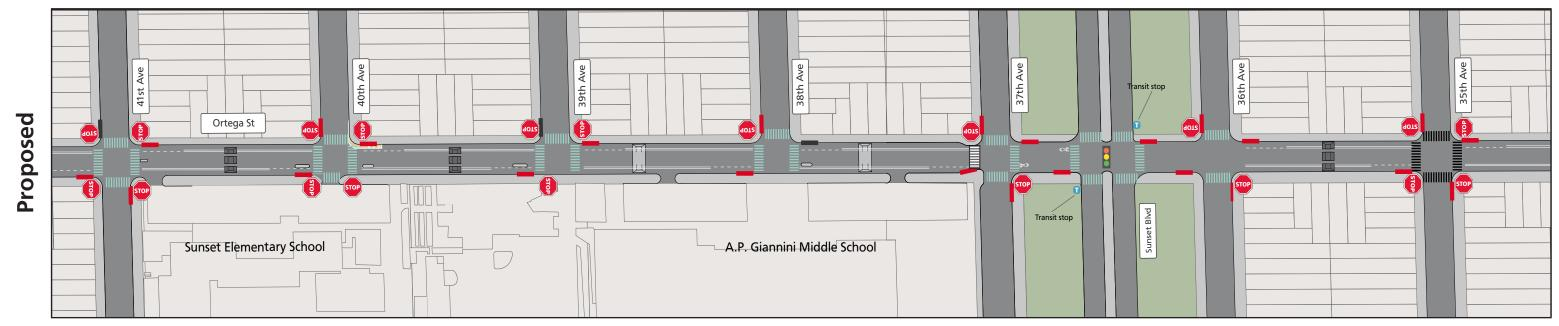
Proposed Ortega Street Neighborway Design

Ortega Street between 41st Avenue and 35th Avenue









Legend



Intersection Daylighting

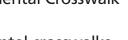
Existing Driveway/Ramp at Intersection Approach



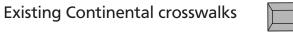
Proposed

Painted Safety Zone

Proposed Continental Crosswalk



Proposed Speed Cushion



Existing Speed Hump



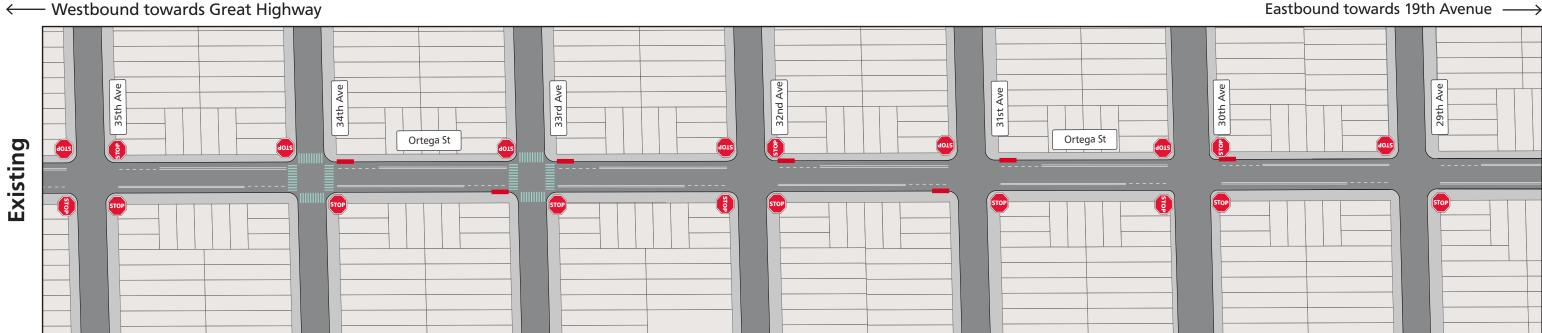


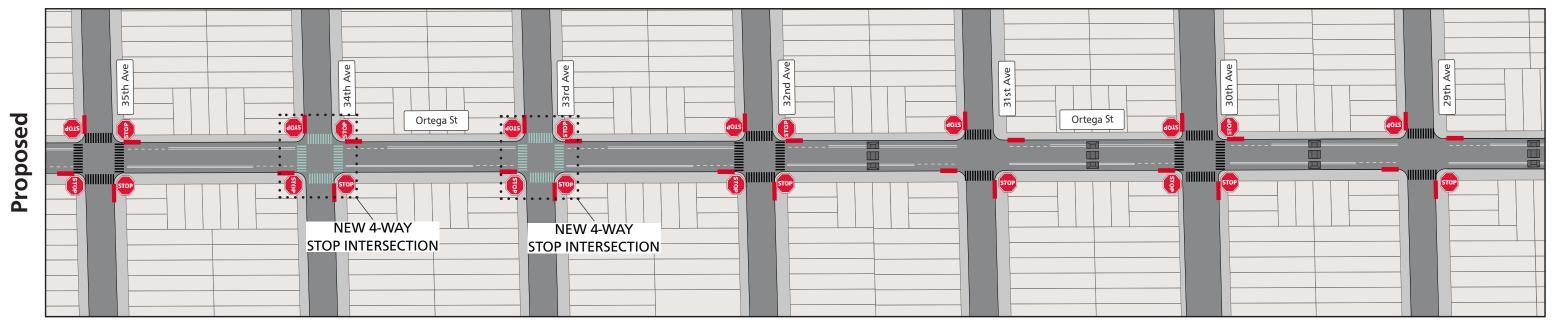
Proposed Ortega Street Neighborway Design

Ortega Street between 35th Avenue and 29th Avenue









Legend



Intersection Daylighting

Existing Driveway/Ramp at Intersection Approach



Proposed Continental Crosswalk



Proposed Speed Cushion

Existing Speed Hump



Existing Continental crosswalks







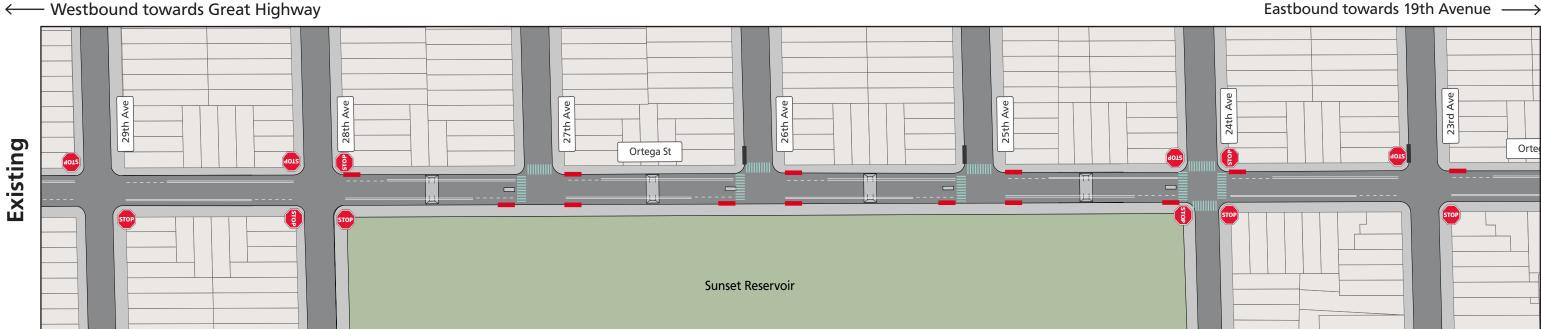


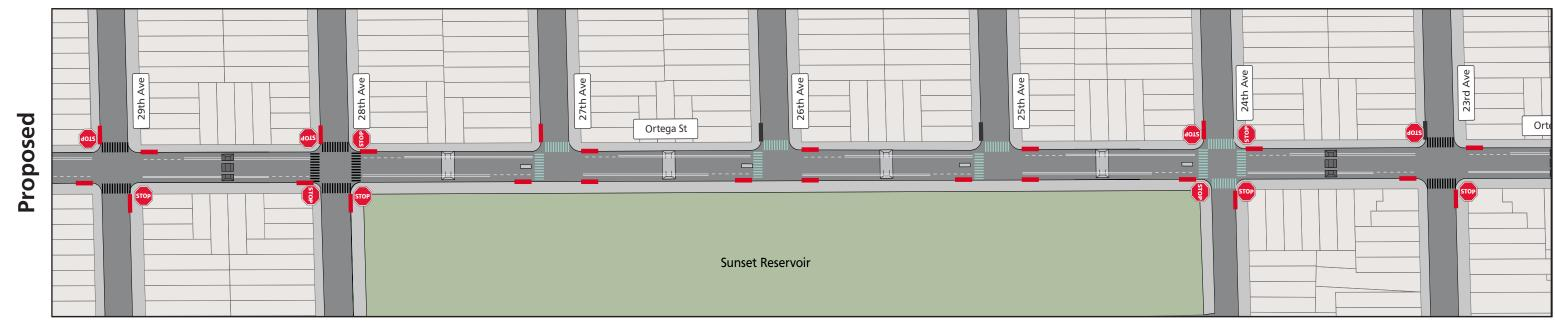
Proposed Ortega Street Neighborway Design

Ortega Street between 29th Avenue and 23rd Avenue









Legend



Intersection Daylighting

Existing Driveway/Ramp at Intersection Approach



Proposed Continental Crosswalk



Existing Continental crosswalks



Proposed Painted Safety Zone



Proposed Speed Cushion



Existing Speed Hump





Proposed Ortega Street Neighborway Design

Ortega Street between 23rd Avenue and 19th Avenue









Legend



Intersection Daylighting

Existing Driveway/Ramp at Intersection Approach



Proposed Continental Crosswalk





Existing Continental crosswalks



Proposed Painted Safety Zone



Proposed Speed Cushion



Existing Speed Hump

