

Through Vision Zero SF we commit to working together to prioritize street safety and eliminate traffic deaths in San Francisco.


## VISION ZERO PROGRAM UPDATE 2023 QUARTER #4

SFMTA Board of Directors Vision Zero Committee | November 28, 2023

## **QUICK-BUILD PROGRAM**

Progress Update

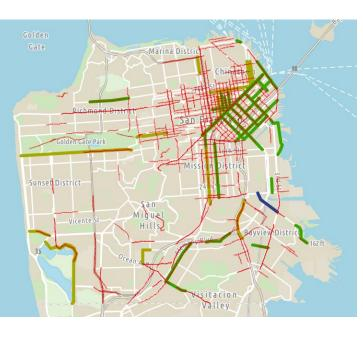
#### **QUICK-BUILD PROGRAM**



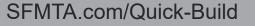








- **32 corridor projects** completed since 2019
- **50 miles** of traffic safety improvements for people walking and biking





### **QUICK-BUILD CORRIDOR PROJECTS**

#	PROJECT	PLANNING/DESIGN PHASE	CONSTRUCTION PHASE	CURRENT STATUS
1	Valencia St.	Mar 2022 – Apr 2023	Apr 2023 – Aug 2023	PILOT INSTALLED
2	Bayshore Blvd.	Oct 2021 – Mar 2023	Aug 2023 – Sep 2023	INSTALLED
3	Hyde St.	Sep 2022 – Fall 2023	Fall 2023	Construction in progress
4	Lake Merced Blvd.	Jul 2021 – Jan 2023	Sep 2023 – Winter 2023	Construction in progress
5	Lincoln Way	Sep 2022 – May 2023	January 2024	Preparing for construction
6	Sloat Blvd.	Sep 2022 – Jul 2023	Winter 2023/Spring 2024	Preparing for construction
7	Guerrero St.	Jul 2023 – Sep 2023	Summer 2024	Preparing for construction
8	17 <sup>th</sup> St.	May 2022 – Fall 2024	Winter 2023/Spring 2024	Preparing for legislation
9	Frida Kahlo Way	Jan 2023 – Fall 2023	Winter 2023/Spring 2024	Planning/design in progress
10	Oak St.	Aug 2023 – Spring 2024	Summer 2024	Planning/design in progress
11	Sutter St.	Aug 2023 – Spring 2024	Fall 2024	Planning/design in progress
12	3 <sup>rd</sup> /Townsend St.	Aug 2023 – Spring 2024	Fall 2024	Planning/design in progress
13	Beach St.	Oct 2023 – Summer 2024	Mid 2024	Planning/design in progress
14	Clarendon Ave.	Sep 2023 – Spring 2024	Following paving in 2024	Planning/design in progress
15	Alemany Blvd.	Jan 2024 – Summer 2024	Late 2024	Preparing for planning/design
16	Cesar Chavez St.	Jan 2024 – Summer 2024	Late 2024	Preparing for planning/design
17	Larkin St.	Early 2024 – Fall 2024	Late 2024	Preparing for planning/design

#### **RECENTLY COMPLETED: BAYSHORE BLVD.**

#### **Pedestrian Safety**

• Painted safety zones, continental crosswalks

#### **Bicycle Safety & Connectivity**

• Parking protected bike lane

#### **Traffic Calming**

• Turn calming treatments, center median

#### Parking and Loading

• Reconfigured on-street zones



### **CONSTRUCTION IN PROGRESS: LAKE MERCED BLVD.**

#### Segment 1 –

- Between Skyline and Winston
- Striping and concrete buffers installed
  Segment 2 –
- Between Winston and Brotherhood
- Striping installation begins week of 11/20 with target completion by November

#### Segment 3 –

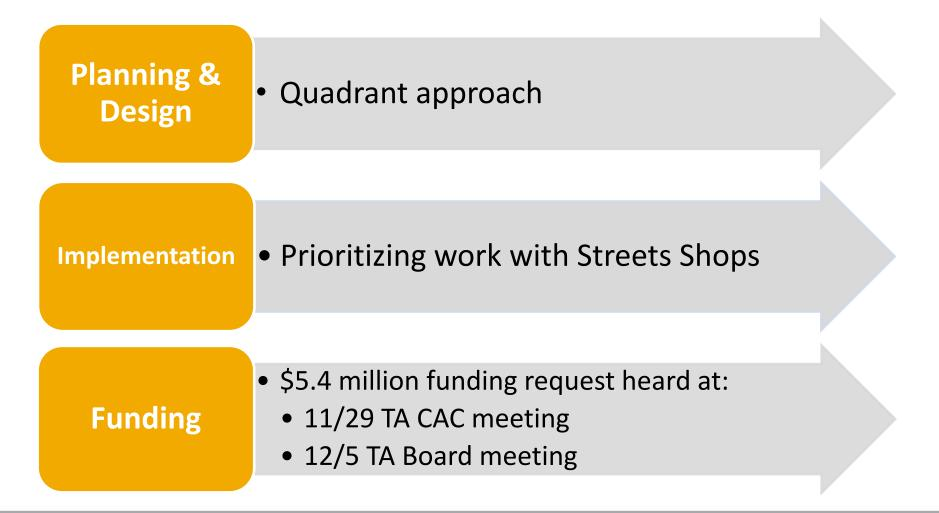
- Between Brotherhood and John Muir Drive
- Begins Mid-December with target
  completion in early 2024



### QUICK-BUILD TOOLKIT ON THE REMAINING HIGH INJURY NETWORK



#### **QUICK-BUILD TOOLKIT- IN PROGRESS**



VISIONZEROSF

#### **PUBLIC DASHBOARD**

#### C 🛱 https://**www.sfmta.com**/vision-zero-quick-build-projects

injuries. In some cases, quick-build projects also stem from larger capital project efforts, advancing streetscape and capital infrastructure for transportation safety and livability improvements.

The Quick-Build Program is one of many efforts to help achieve the City's Vision Zero goals. Read more about other City efforts in the San Francisco Vision Zero Action Strategy.

**Read the Vision Zero Action Strategy** 

#### **Quick-Build Projects**

Below is the current set of quick-build projects that the SFMTA is committed to delivering. For a summary of current project status and scope, please check out the monthly updates posted under **Related Reports & Documents**.

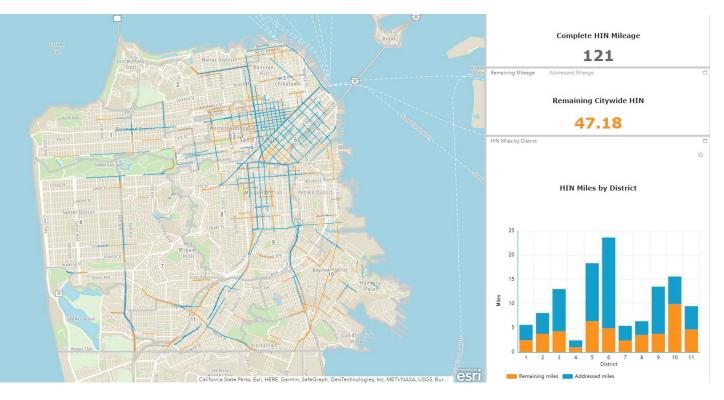
Alongside quick-build corridor projects, the SFMTA is committed to implementing quick-build toolkit improvements on all of the high-injury network where work remains. Improvements are informed by the **Vision Zero Quick-Build Pre-Planning Study**. Click on the button below to see a map of its progress.



Completed







# THANK YOU