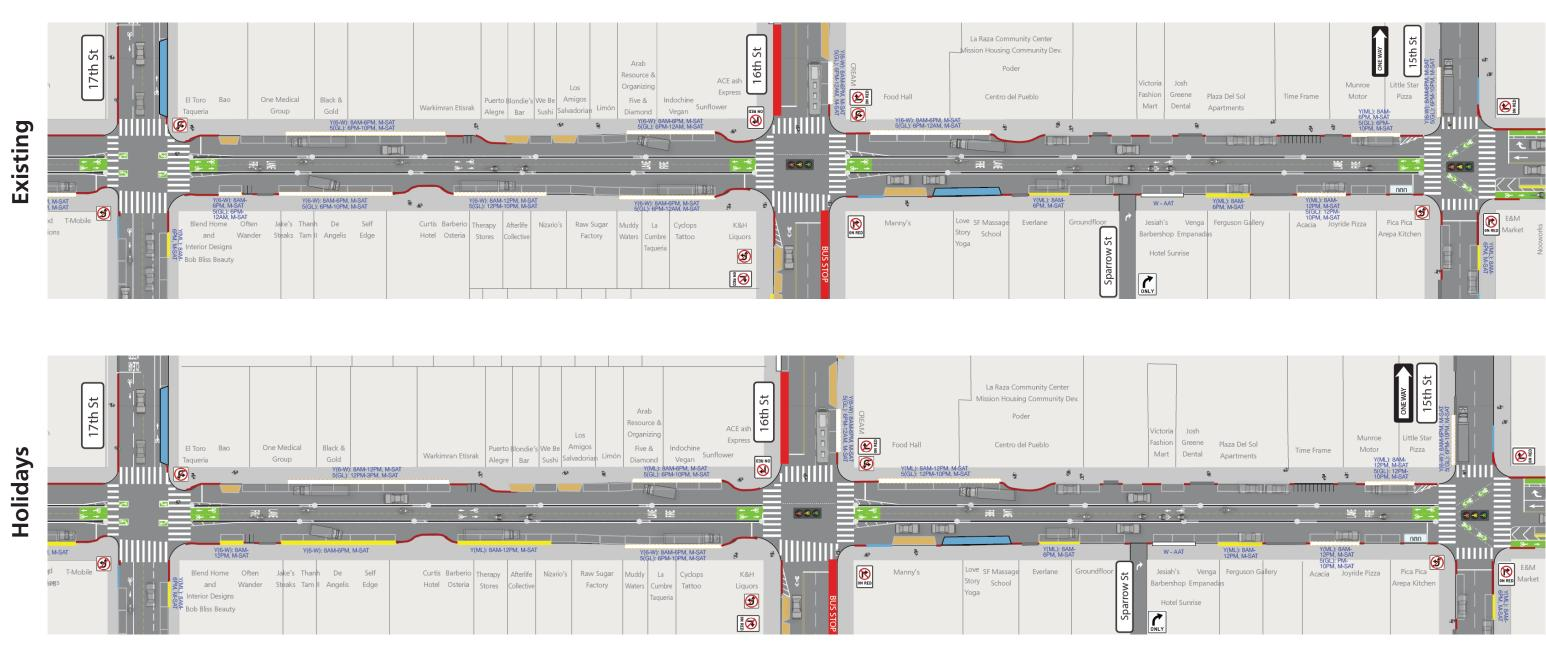


Valencia Street between 15th and 17th streets

— Southbound towards Cesar Chavez St  $\leftarrow$ 



### Legend

- Metered Space **Red Zones**
- Green Zone (Short-term Parking)
- Blue Zone (Accessible Parking)
- White Zone (Passenger Loading)
- [\_\_\_\_\_] General Loading Zone

- Dual Use Zone (Commercial/General)
- Shared Spaces
- Bike Corral  $\mathsf{D}\mathsf{D}\mathsf{D}$ 
  - **Bikeshare Station**
- Driveway
- Motorcycle Spaces

- Yellow Zone (Commercial Loading) Y(6-W): 6-Wheel Commercial Loading Y(ML): Metered Commercial Loading 5(GL): 5-Minute General Loading W: Passenger Loading DPS: During Posted Services

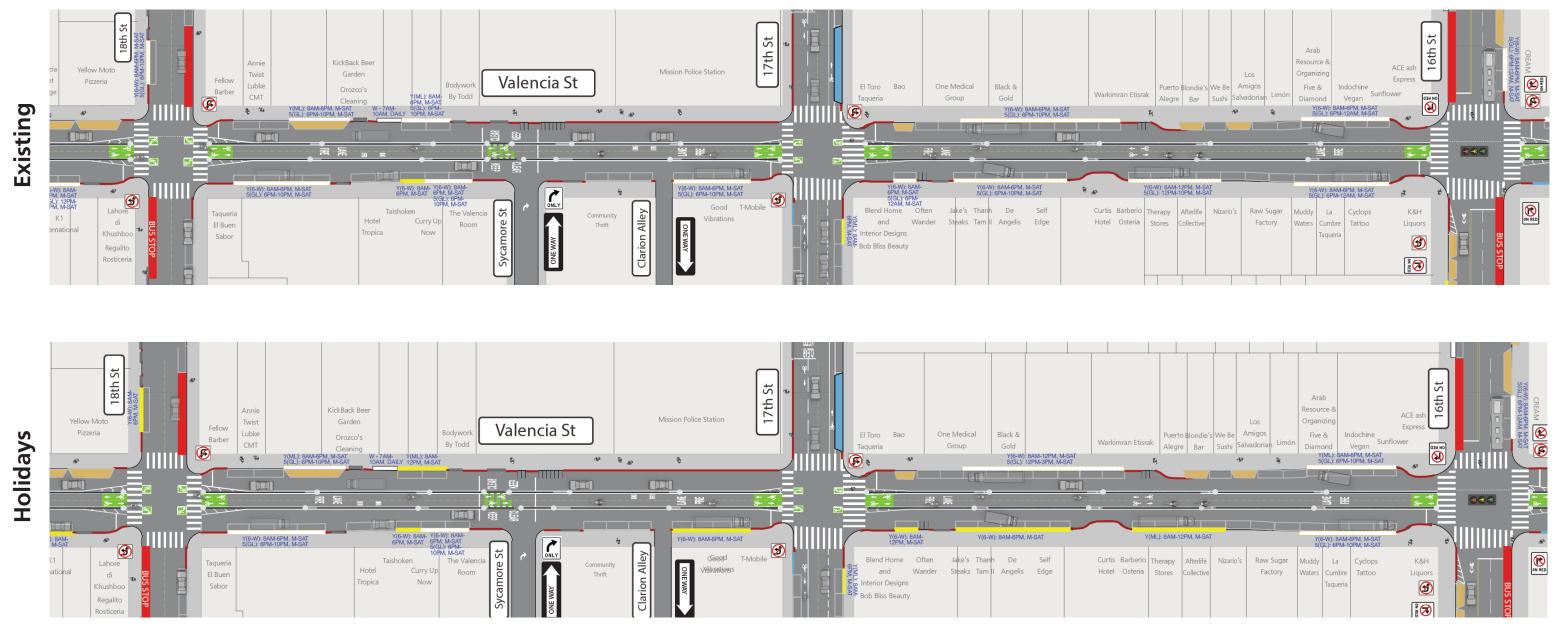
# ) Z

Northbound towards Market St  $\longrightarrow$ 



Valencia Street between 16th and 18th streets

 Southbound towards Cesar Chavez St  $\leftarrow$ 



### Legend

- Metered Space
- Red Zones
- Green Zone (Short-term Parking)
- Blue Zone (Accessible Parking)
- White Zone (Passenger Loading)
- [\_\_\_\_\_] General Loading Zone

- Dual Use Zone (Commercial/General) [[]]]] Shared Spaces
- Bike Corral 000
- **Bikeshare Station**
- Driveway
- Motorcycle Spaces

- Yellow Zone (Commercial Loading) Y(6-W): 6-Wheel Commercial Loading Y(ML): Metered Commercial Loading 5(GL): 5-Minute General Loading W: Passenger Loading DPS: During Posted Services

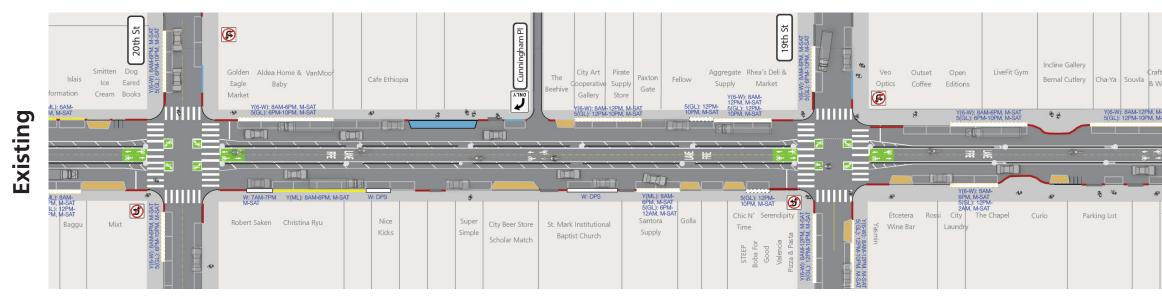


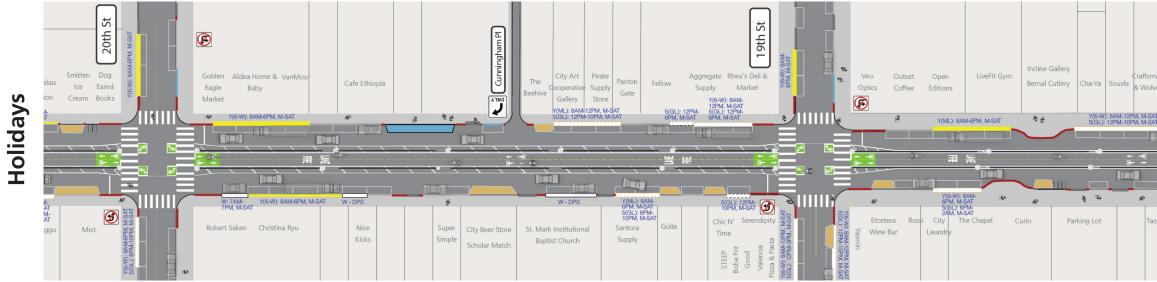
#### Northbound towards Market St $\longrightarrow$



Valencia Street between 18th and 20th streets

 Southbound towards Cesar Chavez St  $\leftarrow$ 





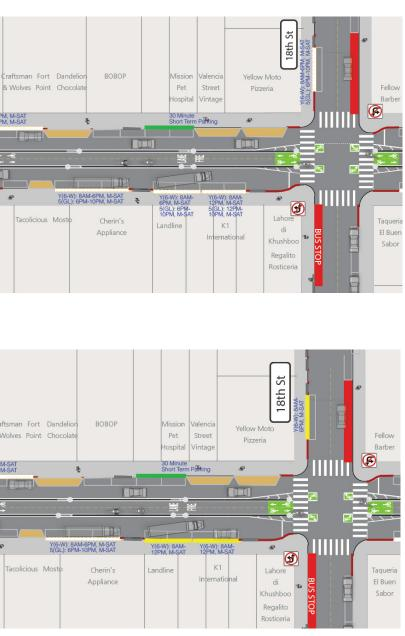
#### Legend

- Metered Space
- Red Zones
- Green Zone (Short-term Parking)
- Blue Zone (Accessible Parking)
- White Zone (Passenger Loading)
- [\_\_\_\_\_] General Loading Zone

- Dual Use Zone (Commercial/General) [[]]]]]
- Shared Spaces
- Bike Corral  $\mathsf{D}\mathsf{D}\mathsf{D}$ 
  - **Bikeshare Station**
- Driveway
- Motorcycle Spaces

- Yellow Zone (Commercial Loading) Y(6-W): 6-Wheel Commercial Loading Y(ML): Metered Commercial Loading 5(GL): 5-Minute General Loading W: Passenger Loading DPS: During Posted Services

# 

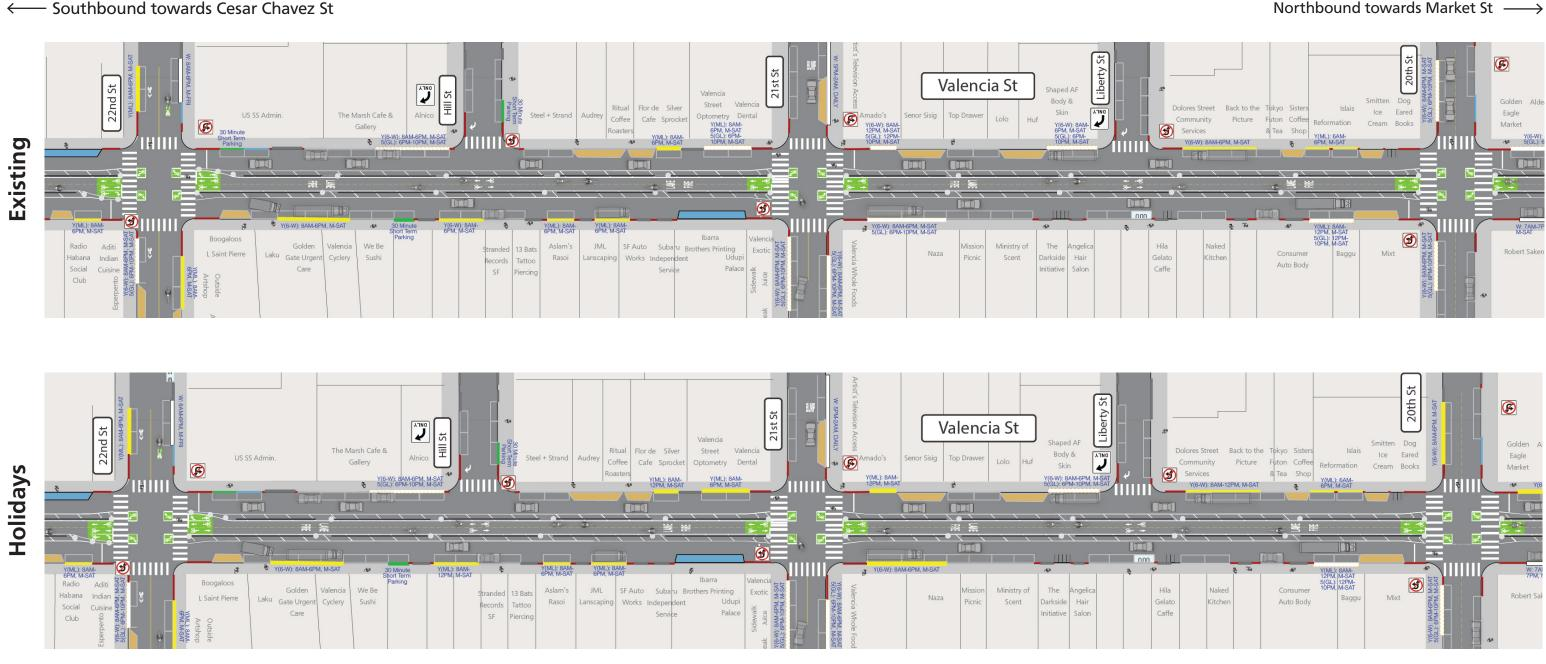


#### Northbound towards Market St $\longrightarrow$



Valencia Street between 20th and 22nd streets

Southbound towards Cesar Chavez St



### Legend

- Metered Space
  - Red Zones
- Green Zone (Short-term Parking)
- Blue Zone (Accessible Parking)
- White Zone (Passenger Loading)
- [\_\_\_\_\_] General Loading Zone

- Dual Use Zone (Commercial/General) Shared Spaces
- Bike Corral  $\mathsf{D}\mathsf{D}\mathsf{D}\mathsf{D}$ 
  - **Bikeshare Station**
- Driveway
- Motorcycle Spaces

Yellow Zone (Commercial Loading) Y(6-W): 6-Wheel Commercial Loading Y(ML): Metered Commercial Loading 5(GL): 5-Minute General Loading W: Passenger Loading DPS: During Posted Services

\*Details shown for curb proposal. Green and bikeway barrier design shown for illustrative purposes only.



Northbound towards Market St  $\longrightarrow$ 



Valencia Street between 21nd and 23rd streets

 Southbound towards Cesar Chavez St  $\leftarrow$ 



- Metered Space
- **Red Zones**
- Green Zone (Short-term Parking)
- Blue Zone (Accessible Parking)
- White Zone (Passenger Loading)
- [\_\_\_\_\_] General Loading Zone

- [[]]]] Dual Use Zone (Commercial/General)
- Shared Spaces
- Bike Corral 000
- **Bikeshare Station**
- Driveway
- Motorcycle Spaces

- Yellow Zone (Commercial Loading) Y(6-W): 6-Wheel Commercial Loading Y(ML): Metered Commercial Loading 5(GL): 5-Minute General Loading W: Passenger Loading DPS: During Posted Services

# 

Northbound towards Market St  $\longrightarrow$