SFMTA - TASC SUMMARY SHEET

PreStaff_Date: 10/3/2023	Public Hearing	Consent	No objections:
Requested_by: SFMTA	Public Hearing	Regular	Item Held:
Handled: Alison Mathews for SmR	Informational / 0	Other	Other:
for SmR Section Head : MS	PH - Regular		
<i>Location:</i> Fulton Street at Clayton	Street		
Subject: Rectangular Rapid Flas	hing Beacon		
PROPOSAL / REQUEST: ESTABLISH – RECTANGULAR RAPID I Fulton Street at Clayton Street	FLASHING BEACON (RI	RFB)	
(Supervisor Districts 1 and 5)			
Alison Mathews, alison.mathews@sfmta	.com		
BACKGROUND INFORMATION / CC This project will add Rectangular Rapid F Clayton Street. This location was selected engineering judgment and community rec	lashing Beacons (RRFBs d as part of the FY21 Wa		
Fulton Street and Clayton Street is curren signage and striping to yield to pedestriar westbound at the intersection.			
Not on the bike network. Speed limit: 25 I	MPH.		
There has been 1 reported vehicle-pedes	trian collision in the past	5 years at th	ne intersection.
HEARING NOTIFICATION AND PR	OCESSING NOTES:		MENTAL CLEARANCE BY:
CHECK IF PREPARING SEPARATE	SFMTA BOARD CAL	ENDAR IT	EM FOR PROPOSAL:

FY21 Walkfirst RRFB Locations

RRFB Location

1

2

3

4

5

6

8

9

Cortland Avenue & Moultrie Street

Brotherhood Way at Alemany Boulevard and Sagamore Street

Diamond Heights Boulevard & Berkeley Way

San Bruno Avenue & Woolsey Street

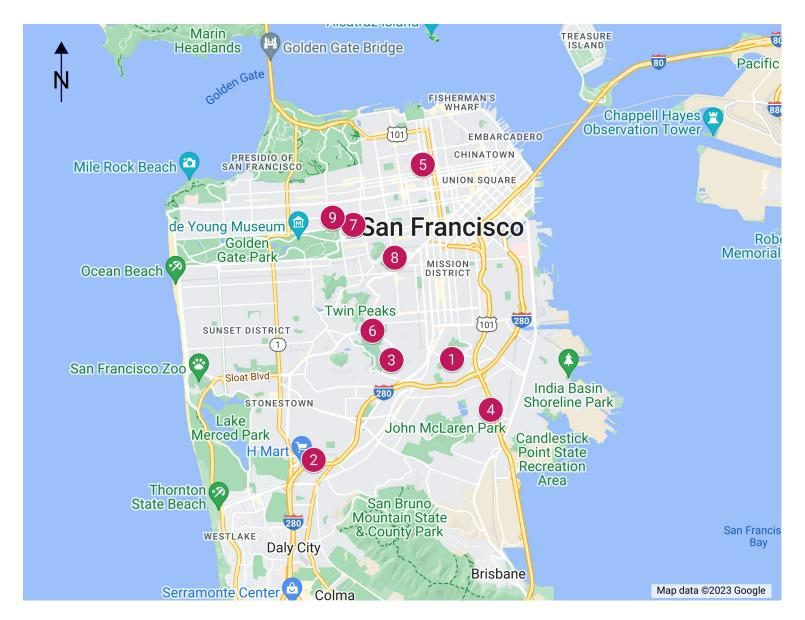
Gough Street & Clay Street

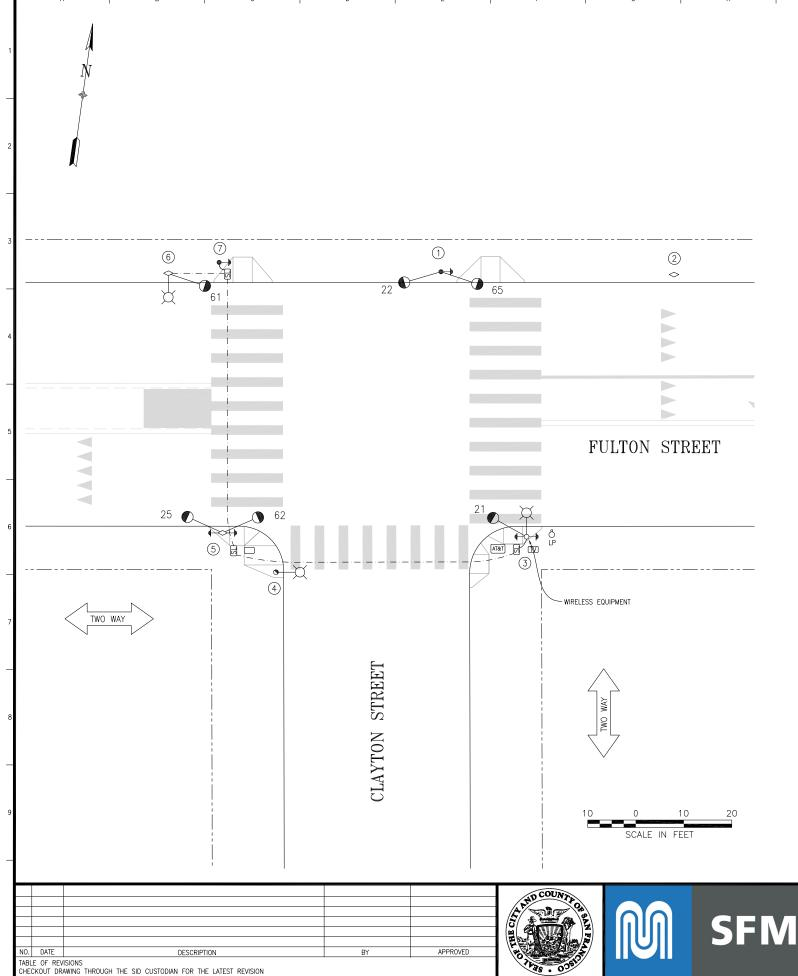
Diamond Heights Blvd & Duncan St

7 Fulton Street & Clayton Street

Castro Street & Henry Street

Turk Boulevard & Willard North





					·	
				POLE	E AND EG	VIP
POLE	TYPE OF POLE	LUMINAIRE			VEHICLE SIGNAL	
No.		TYPE	No.	TYPE	MOUNTING	VISO
1	1-A (15')		22 65	$\langle 1 \rangle$	SIDE MOUNT SIDE MOUNT	
2	(E) MUNI OCS					
3	(E) STREET LIGHT		21	3	SIDE MOUNT	
4	(E) PGE POLE W/ STREET LIGHT					
5	(E) MUNI OCS		25 62	$\langle 1 \rangle$	SIDE MOUNT SIDE MOUNT	
6	(E) MUNI OCS W/ STREET LIGHT		61	3	SIDE MOUNT	
7	PPB POLE					

GENERAL NOTES:

- 1. POLE FOUNDATIONS TO BE CONSTRUCTED BY SFPW FORCES. POLE PUSH BUTTON ASSEMBLY POST PER CTSP ES-7A DETAIL B (REFE 1-A PER CTSP ES-7B, DATED 10/30/2015, DIMENSION: 2'DIA.
- 2. POLE AND OTHER TRAFFIC EQUIPMENT TO BE PROCURED AND INS
- 3. EXACT POLE LOCATIONS TO BE COORDINATED WITH SFMTA SIGNAL

SHEET NOTES:

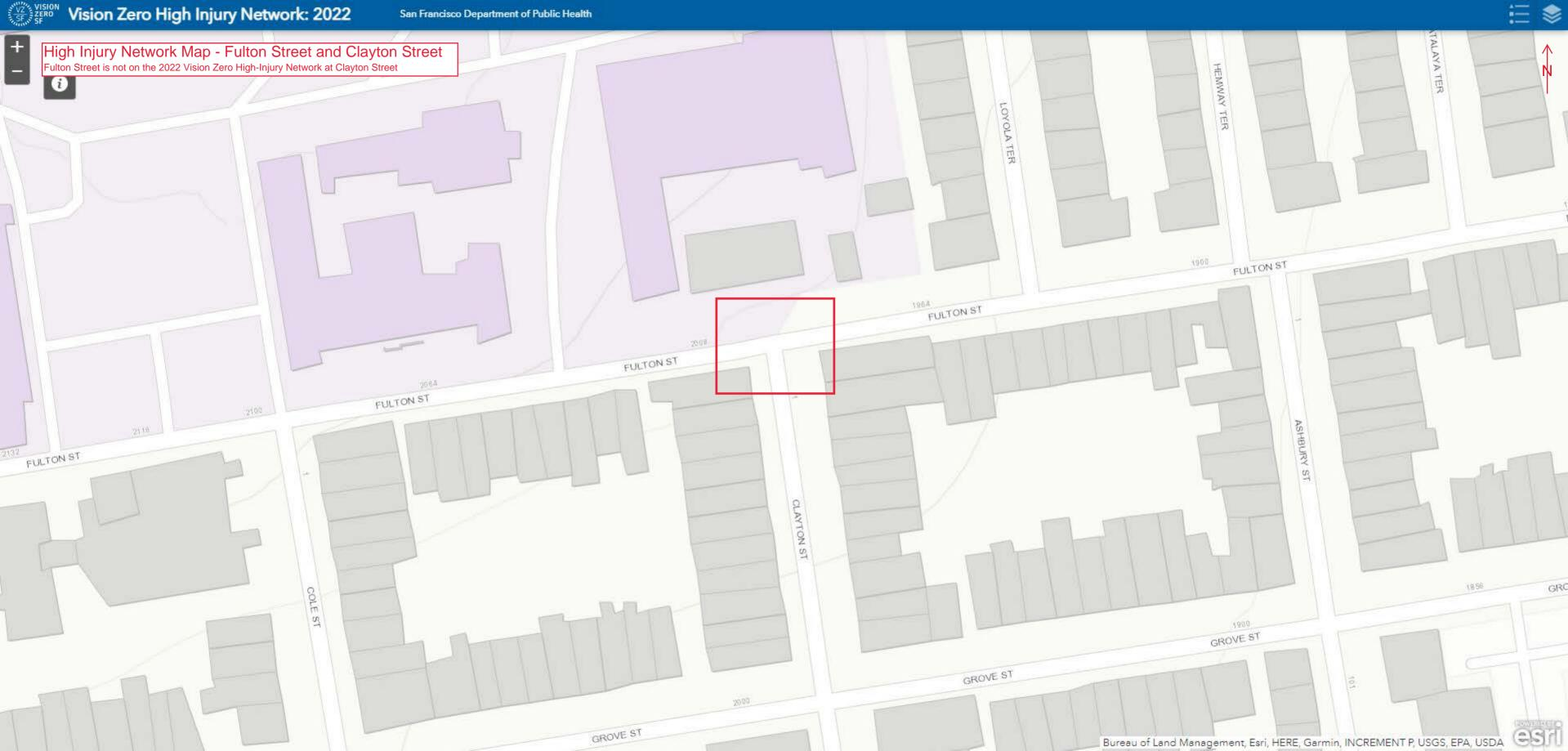
F/I JSF TECHNOLOGIES AB-9407 SOLAR DUAL SIDED RECTANGU

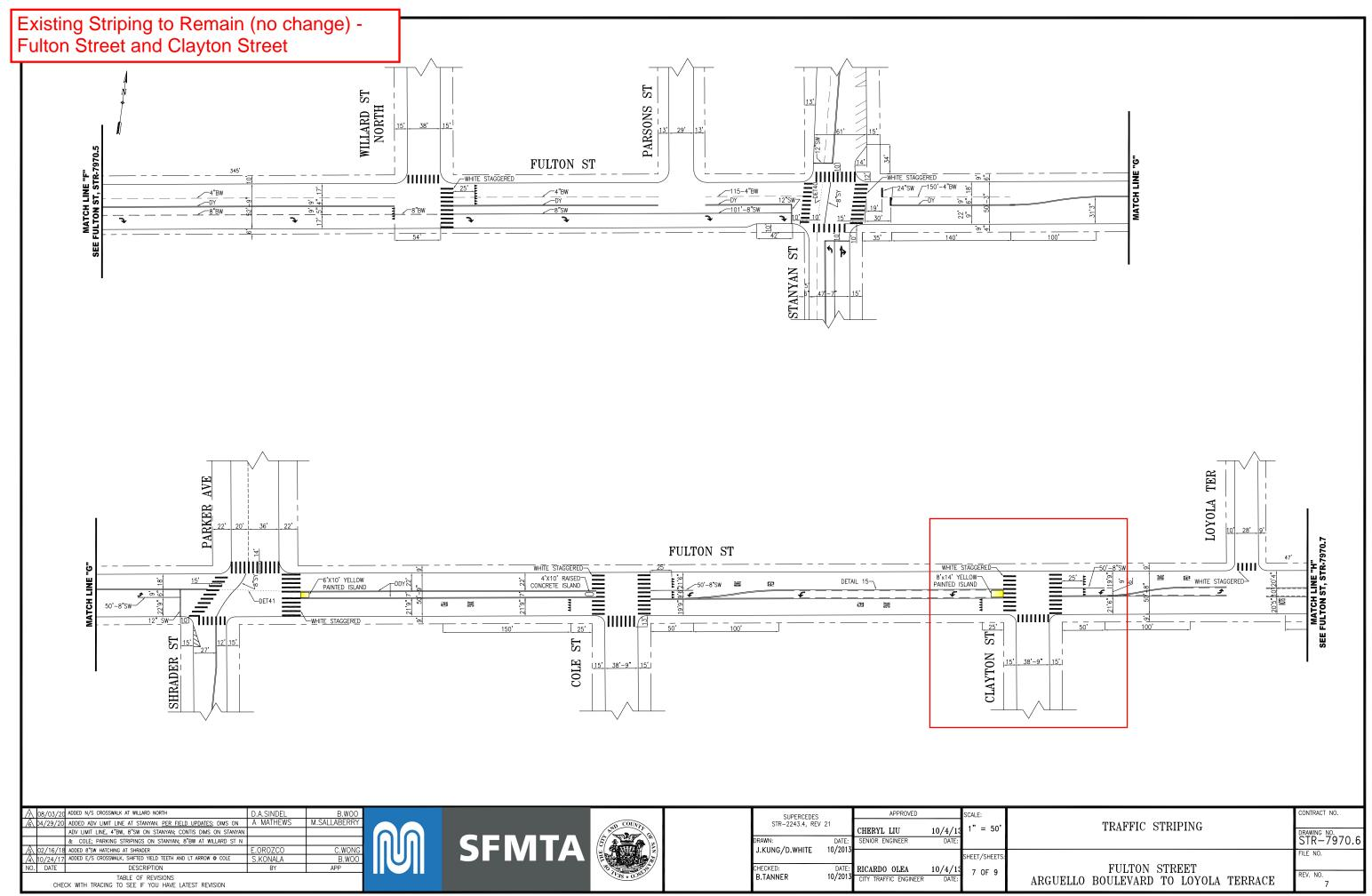
✓ F/I ASSEMBLY R62E(CA) AND PEDESTRIAN PUSH BUTTON ON PO

(3) F/I JSF TECHNOLOGIES AB-9207 SOLAR SINGLE SIDED RECTANG

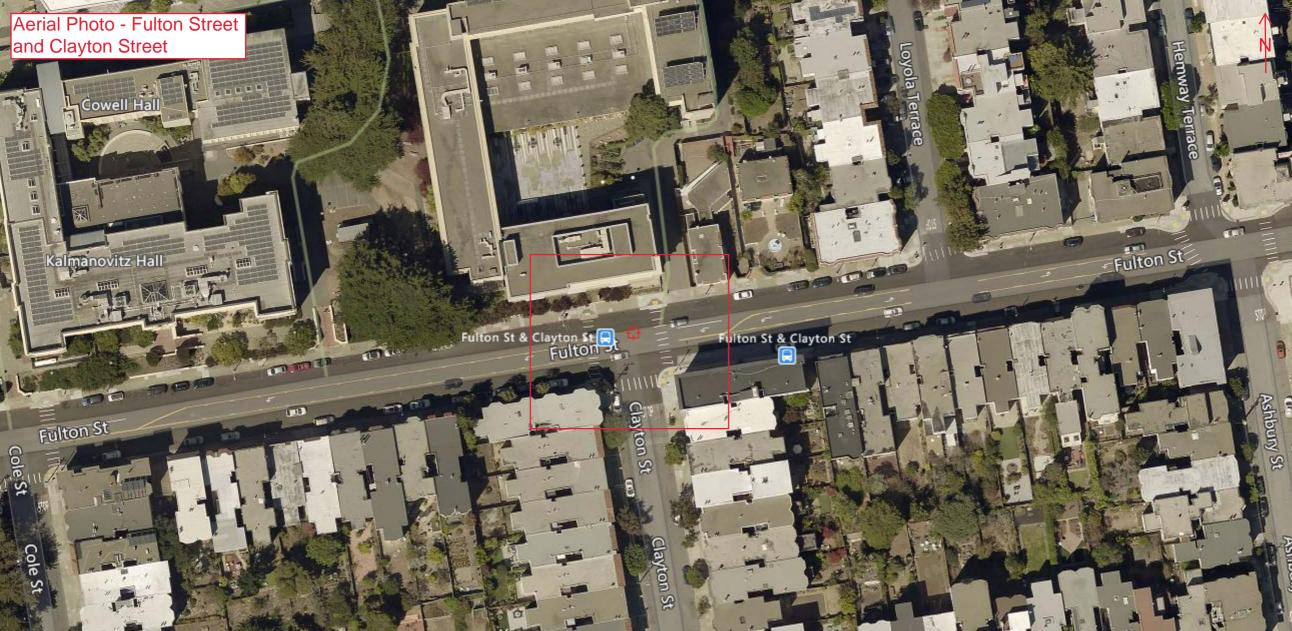
NO. DATE DESCRIPTION	BY	APPROVED	A PROCOUNTROD	M	SFMTA) BY: DATE:	No. 72472	SCALE SHEET OF SHEETS
TABLE OF REVISIONS CHECKOUT DRAWING THROUGH THE SID CUSTODIAN FOR THE LATEST REVISION	N		011-38 · 03501			DATE.	TOF CALIFORN	XX OF XX

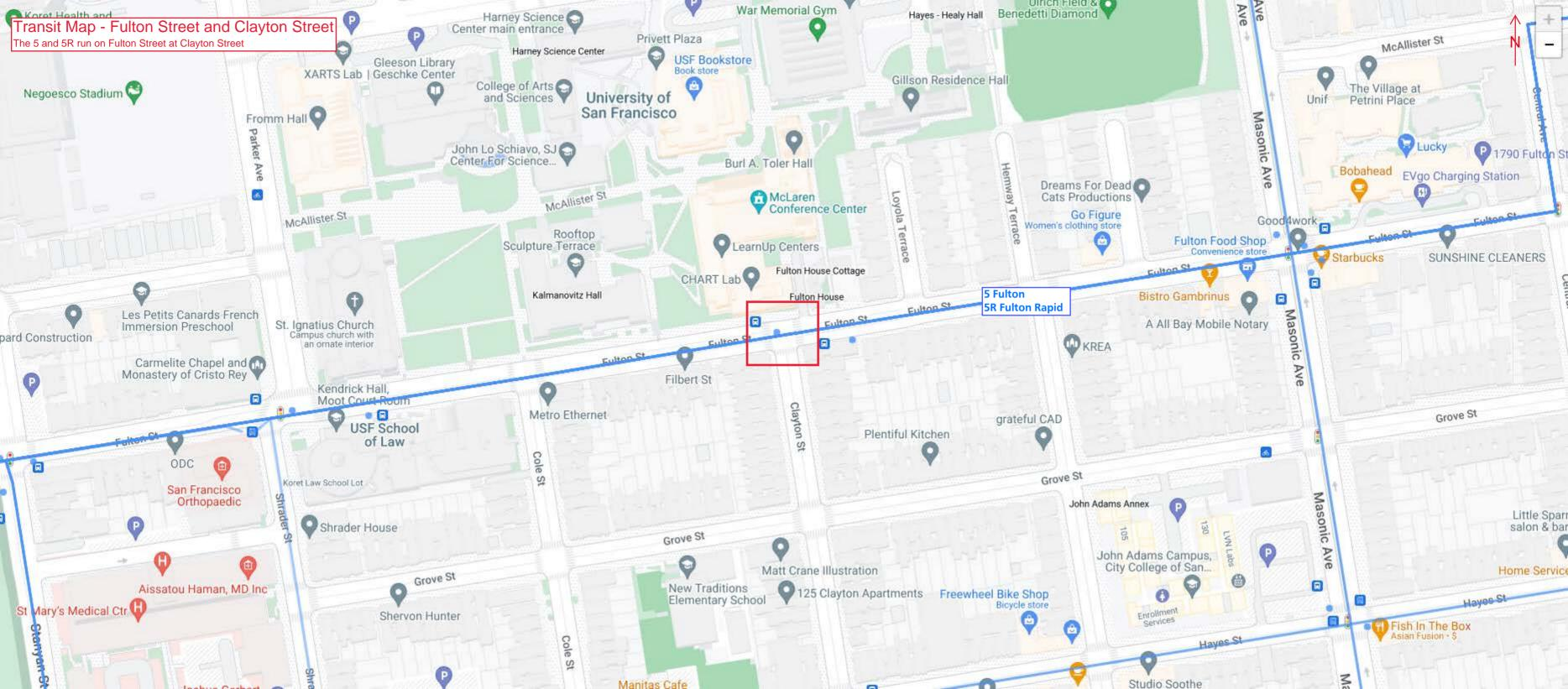
		М		Ν	0		Р	
PME	ENT SC	HEDU	JLE					
	1		PEDESTRIAN	N SIGNAL	REMARK	s	1	
ORS	LOUVERS/BP	No.	TYPE	MOUNTI				
					TOP MOUNT SO PANEL &	~	_	
					TRANSMITTER	<2>		
							2	D
					SIDE MOUNT SO	DLAR		RAFT.d
					PANEL & TRANSMITTER		_	jQ (04
								Xrefs: .\SFMTA SID Title Block (2020)_DRAFT.dwg
								Bloc
					SIDE MOUNT SO	DLAR	3	ID Title
					PANEL & TRANSMITTER	$\langle 2 \rangle \langle 2 \rangle$		MTA S
					SIDE MOUNT SO		_	.\SF
					PANEL & TRANSMITTER			Xrefs:
					TRANSMITTER			
						2	4	e: 10
						~		1 Sca
							_	Dimension Scale: 10
							-	Dir
F FC		TYPES	REFERENC	CES ATTACHI	-0).			
EREN	CE ATTACH	ED), DIN	MENSION:	1'-6" DIA.	X 1'-6" DEPTH		5	
	-6" DEPTH							
STALL	ED BY SFI	MTA.					_	
SHC)P.							
							6	
								ews
ILAR	RAPID FLA	SHING E	BEACON AS	SSEMBLY OF	ACCEPTED EQUA	AL.		amath
DLE.								oqin:
								dwa. L
GULAF	r rapid fl	ASHING.	BEACON	ASSEMBLY (OR ACCEPTED EQ	UAL.	7	Is All.
								Signa
							_	RRFB
								Documents\01 Design\ACAD\FY21_RRFB_Signals_All.dwg, Login: amathews
								ACAD\1
							8	sign∕/
								01 De
								1ents
							_	L LD
								2
							9	1
								1
								1
					95% SU	вміт	ΤΑΙ	1
					95% SU			1
				_	95% SU		JCTION	1
				_		ONSTRU	JCTION	1
								1
	EUTON		די ד		NOT FOR C	ONSTRU		
	FULTON	I STR	EET AN	D CLAYT(1

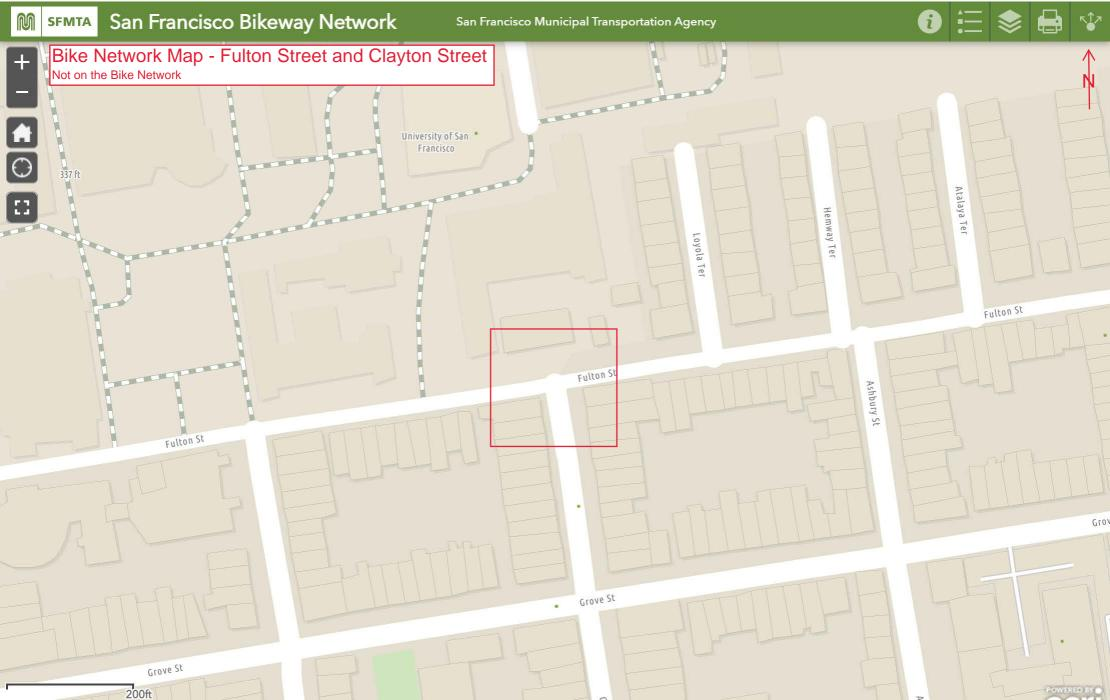




FILE NAME: DATE: --/--/--











TransBASE Internal Dashboard

Geographic Extent: 26451000: CLAYTON ST at FULTON ST Spatial Intersect: SFMTA Intersection Related (<=20ft or <=150ft if Rear End) Data Range: 04/01/2018 to 03/31/2023 Pull Date: 9/5/2023

Collision/Party/Victim Table Showing 1 to 1 of 1 entries

Count of Fatal Collisions: 0 Count of Non-Fatal Injury Collisions: 1 Total Count of Fatal/Non-Fatal Injury Collisions: 1

Case ID	Collision Date	Collision Time	Day of Week	Primary Road	Secondary Road	Distance	Direction	Party 1 Type	Party 1 Direction of Travel	Party 1 Movement Preceeding Crash	Party 2 Type	Party 2 Direction of Travel	Party 2 Movement Preceeding Crash	Vehicle Code Violation	Highest Degree of Injury	Type of Collision	Motor Vehicle Involved With	Hit and Run	Road Surface	Road Condition	Lighting
190870595	11/17/2019	18:10	Sunday	FULTON ST	CLAYTON ST	0	Not Stated	Driver	East	Proceeding Straight	Pedestrian	South	Proceeding Straight	CVC 21950(a)	Injury (Other Visible)	Vehicle/ Pedestrian	Pedestrian	Felony	Dry	No Unusual Condition/ Not Stated	Dark - Street Lights

Summary: 1 injury collision involving a vehicle and pedestrian.

From:	Olea, Ricardo
Sent:	Monday, February 7, 2022 10:35 AM
То:	Roback, Soroush
Cc:	Tsui, Eddie
Subject:	311: Clayton/Fulton & Cole/Futlon



Date / Time: 2022-02-04 18:35:55.8770000

Service Request Number: 14942326

Request for City Services

CUSTOMER CONTACT INFORMATION:

Name:	Liz Chanin
Phone:	
Address:	
Email:	lkchanin@gmail.com

DEPARTMENTS:

Department: <u>(help me</u> <u>choose)</u>	Municipal Transportation Agency (SFMTA)
Sub-Division:*	Transportation Engineering
Department Service Levels:	The City's goal is to respond to these types of requests within 7-21 calendar days; 21 days for request for service; 7 days for all other categories.

PROPERTY ADDRESS:

Point of Interest:	
Street Number:	INTERSECTION
Street Name:	COLE ST
Street Name 2:	FULTON ST
City:	SAN FRANCISCO
ZIP Code:	94117

X coordinate:	5997736.2937695375
Y coordinate:	2110596.164468995
Latitude:	37.77516432797575
Longitude:	-122.4513172577624
CNN:	26469000
Unverified Address:	

ADDITIONAL LOCATION INFORMATION:

Location Description:	Reported as: Intersection of Cole St & Fulton St
	(e.g. 600-block of Market St. or in front of Main Library entrance)

REQUEST DETAILS:

Nature of Request:* Request for Service

ADDITIONAL REQUEST DETAILS:

Additional Request Details: * **up/down hill, lots of USF students walking. Especially in the evenings, I have a** really hard time crossing safely 9 times out of 10. Same with Fulton and Clayton.

Provided recap of SR to caller?:* N/A

From:	Olea, Ricardo
Sent:	Wednesday, December 8, 2021 9:28 AM
То:	Roback, Soroush
Cc:	Tsui, Eddie; Velasco, Manito; Woo, Bryant
Subject:	311: Fulton and Clayton
Attachments:	Re: 311: Fulton and Ashbury ped warning signs

Soroush – Who can respond on the status of the RRFB for Clayton? Not sure what we say about Cole other than it had a good safety record compared to Clayton.

Copying Manito and Bryant for any PUC contacts on the street lighting complaint.

Eddie – I had suggested to Bryant in a prior file that we go ahead and install FYG signs, see attached. Can we just go ahead and install farside FYG to complement the nearside YIELD HERE TO PEDS, at Ashbury, Clayton and Cole?

Ricardo



Date / Time: 2021-12-01 18:37:02.3

Service Request Number: 14683204

Request for City Services

CUSTOMER CONTACT INFORMATION:

Name:	Annie Palmer
Phone:	415-876-8789
Address:	
Email:	annie.rose.palmer@gmail.com

DEPARTMENTS:

Department: <u>(help me</u> <u>choose)</u>	Municipal Transportation Agency (SFMTA)
Sub-Division:*	Transportation Engineering

Department Service Levels:

The City's goal is to respond to these types of requests within 7-21 calendar days; 21 days for request for service; 7 days for all other categories.

PROPERTY ADDRESS:

Street Number:INTERSECTIONStreet Name:FULTON STStreet Name 2:COLE STCity:SAN FRANCISCOZIP Code:94117X coordinate:YY coordinate:Latitude:Latitude:Longitude:CNN:Unvertified Address	Point of Interest:	
Street Name 2:COLE STCity:SAN FRANCISCOZIP Code:94117X coordinate:YY coordinate:Latitude:Latitude:CNN:	Street Number:	INTERSECTION
City: SAN FRANCISCO ZIP Code: 94117 X coordinate: Y coordinate: Latitude: Longitude: CNN:	Street Name:	FULTON ST
ZIP Code: 94117 X coordinate: Y coordinate: Latitude: Longitude: CNN:	Street Name 2:	COLE ST
X coordinate: Y coordinate: Latitude: Longitude: CNN:	City:	SAN FRANCISCO
Y coordinate: Latitude: Longitude: CNN:	ZIP Code:	94117
Latitude: Longitude: CNN:	X coordinate:	
Longitude: CNN:	Y coordinate:	
CNN:	Latitude:	
	Longitude:	
Unverified Address	CNN:	
Unvermeu Audress:	Unverified Address:	

ADDITIONAL LOCATION INFORMATION:

Location Description:	Fulton and Cole and Fulton and Clayton
	(e.g. 600-block of Market St. or in front of Main Library entrance)

REQUEST DETAILS:

Nature of Request:* Complaint

ADDITIONAL REQUEST DETAILS:

Yes

Additional Request Details: * Caller believes these are unsafe crosswalks as they are not lit very well. Caller would like to see the flasshing warning lights for the cross walk.

Provided recap of SR to caller?:*

From:	Olea, Ricardo
Sent:	Monday, February 14, 2022 10:13 AM
То:	Roback, Soroush
Cc:	Tsui, Eddie
Subject:	311: Fulton and Cole (2/14/22)

Tracking Number is: 14978412 Feb 13 2022 3:36PM Please print a copy for your records. You may close your browser when done.

Location Information:

Location Description:

Cross walk at Clayton and Fulton

Request Details:

Category:

Complaint Department:

Municipal Transportation Agency (SFMTA) Sub-Division:

Transportation Engineering

Additional Information:

Additional Request Details:

Cars almost never yield to pedestrians at this intersection and the ones near it on Fulton and Cole. There is a large population of students going to and from campus and it would be great to make these crosswalks more visible via daylighting, raised platform, or better signage.

Customer Contact Information:

First Name:

David Last Name:

Chanin Primary Phone:

8186311449 Alternate Phone:

Address Number:

From:	Olea, Ricardo
Sent:	Tuesday, July 14, 2020 4:30 PM
То:	Woo, Bryant
Cc:	Folks, Tom
Subject:	Re: 311: Fulton and Ashbury ped warning signs

Replace with FYG then, like I said Clayton is FYG. May want to make Cole the same. I think FYG is more catchy.

On Jul 14, 2020, at 4:20 PM, Woo, Bryant <Bryant.Woo@sfmta.com> wrote:

MUTCD requires the sign if you mark the triangles, but not vice-versa. There used to be triangles before the diet. Generally we don't do them for single lane approaches unless it's midblock.

From: Olea, Ricardo <Ricardo.Olea@sfmta.com>
Sent: Tuesday, July 14, 2020 3:25 PM
To: Woo, Bryant <Bryant.Woo@sfmta.com>
Cc: Folks, Tom <Tom.Folks@sfmta.com>
Subject: Re: 311: Fulton and Ashbury ped warning signs

Actually I just noticed there aren't any yield triangles at Ashbury. What does STR say? We need them for one lane? Replace with FYG?

On Jul 13, 2020, at 4:44 PM, Woo, Bryant <<u>Bryant.Woo@sfmta.com</u>> wrote:

I was actually thinking of moving the YHTP signs since we have bulbs. The current sign placement was there before the bulbs were constructed. Opinions?

From: Olea, Ricardo <<u>Ricardo.Olea@sfmta.com</u>>
Sent: Monday, July 13, 2020 4:16 PM
To: Woo, Bryant <<u>Bryant.Woo@sfmta.com</u>>
Cc: Folks, Tom <<u>Tom.Folks@sfmta.com</u>>
Subject: Re: 311: Fulton and Ashbury ped warning signs

Per previous email I think putting far side FYG at Ashbury makes sense given we out FYG at Clayton.

We can also repaint the PED XING (asphalted)

<image001.jpg> <image002.jpg> <image003.jpg> On Jul 13, 2020, at 10:23 AM, Woo, Bryant <<u>Bryant.Woo@sfmta.com</u>> wrote:

Can you do the field check and detailed traffic count for us? 😊

From: Olea, Ricardo <<u>Ricardo.Olea@sfmta.com</u>>
Sent: Monday, July 13, 2020 10:00 AM
To: de la Fuente, Nicole <<u>Nicole.delaFuente@sfmta.com</u>>; Folks, Tom
<<u>Tom.Folks@sfmta.com</u>>; Woo, Bryant <<u>Bryant.Woo@sfmta.com</u>>
Subject: 311: Fulton and Ashbury ped warning signs

Case Details Case Ref 12635648 Classification MTA >> DPT >> Sign Repair or Replace High Priority Associated with 1820 FULTON ST, SAN FRANCISCO, CA, 94117 Title Missing/Hanging Description I want to request adding a yield sign to the intersection of Fulton and ashbury. It is a heavily used crosswalk that drivers rarely stop for pedestrians. The road is painted but it feels unsafe Status Open Due Date 17 Jul 20 15:46 (4 days and 5 hours from now) Allocated To SFMTA - Transportation Engineering Queue **Created Date** 10 Jul 20 15:46 (2 days ago) Created by Spot Reporter Mobile Raised by

(WAP)

From:	Olea, Ricardo
Sent:	Thursday, September 8, 2022 3:12 PM
То:	Levine, Nina
Cc:	Macario, Michael; Padilla, Daniel; Roback, Soroush
Subject:	RE: 311: Clayton and Fulton

Nina – Thanks, you can respond to the 311 and let her know the striping is just temporary (I'm not sure if that is how the temporary crosswalks should be painted in any case, but for another discussion). I believe we are installing an RRFB here as well, since she's also concerned about the safety, Soroush has that project, copying him.

From: Levine, Nina <Nina.Levine@sfmta.com>
Sent: Thursday, September 8, 2022 11:05 AM
To: Olea, Ricardo <Ricardo.Olea@sfmta.com>
Cc: Macario, Michael <Michael.Macario@sfmta.com>; Padilla, Daniel <Daniel.Padilla@sfmta.com>
Subject: RE: 311: Clayton and Fulton

Thanks Ricardo,

Paint Shop has been cat-tracking this week so the permanent striping should be installed soon. Would you like me to respond to the 311?

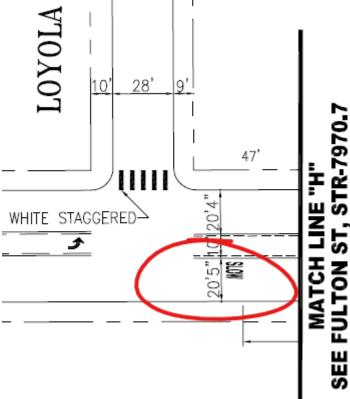
Thanks for pointing out that SLOW message to me – I'll take care of it.

-Nina

From: Olea, Ricardo <<u>Ricardo.Olea@sfmta.com</u>>
Sent: Thursday, September 8, 2022 10:17 AM
To: Levine, Nina <<u>Nina.Levine@sfmta.com</u>>
Cc: Macario, Michael <<u>Michael.Macario@sfmta.com</u>>; Padilla, Daniel <<u>Daniel.Padilla@sfmta.com</u>>
Subject: 311: Clayton and Fulton


Nina – I think this is your project, someone wants the permanent crosswalks. By the way, can you make sure we don't paint this SLOW message on Fulton inbound at Ashbury? It was always a mistake ("SLOW" is only used at yellow crosswalks) but it appears to be in the STR still.





Case Details Case Ref 15765955 Classification City Services >> General Requests >> Request for City Services Associated with Intersection of CLAYTON ST and FULTON ST Title Crosswalk - Faded/Defaced Description

Why isn't this crosswalk painted normally? Same for all similar crosswalks on Fulton on this stretch. Cars are going very fast here and rarely stop for pedestrians. More attention to street design is needed. Status Open Due Date 9 Sep 22 08:30 (22 hours from now) Allocated To SFMTA - Transportation Engineering Queue **Created Date** 1 Sep 22 07:38 (7 days ago) Created by Spot Reporter Mobile Raised by Ingrid R (WAP) 4152692919 ingridloreen@hotmail.com



From:	Mathews, Alison
Sent:	Monday, September 11, 2023 4:07 PM
То:	ingridloreen@hotmail.com
Subject:	RE: 311: Fulton and Clayton (SRN #17266452)

Hello,

I'm following up on your concern about pedestrian safety at the Fulton Street & Clayton Street crosswalk.

We appreciate your comments and suggestions for safety improvements. Fortunately, the SFMTA is already developing plans to install a <u>Rapid Flashing Beacon</u> on Fulton Street at Clayton Street.

We appreciate your concerns about the safety of this pedestrian crossing and thank you for contacting the City.

Sincerely,

Alison Mathews (she/her) Assistant Engineer – Livable Streets Streets Division



Alison.Mathews@SFMTA.com

San Francisco Municipal Transportation Agency 1 South Van Ness Avenue, 7th floor San Francisco, CA 94103



Case Details Case Ref 17266452 Classification DPW >> BSM >> Sidewalk Curb Defects Associated with Intersection of CLAYTON ST and FULTON ST Title Curb or Sidewalk Issues - Other Description -- auto translated (en) --Why can't we protect this crosswalk and pedestrians better? Cars race on this street because it is so wide. -- original (en) -https://base64.spotutil.com/decode/V2h5IGNhbuKAmXQgd2UgcHJvdGVjdCB0aGlzIGNyb3Nzd2FsayBhbmQgcGVkZ XN0cmlhbnMgYmV0dGVyPyAgQ2FycyByYWNIIG9uIHRoaXMgc3RyZWV0IGJIY2F1c2UgaXQgaXMgc28gd2lkZS4 Status Open

Due Date 14 Sep 23 08:30 (6 days and 18 hours from now) Allocated To SFMTA - Transportation Engineering Queue Created Date 7 Sep 23 07:38 (6 hours ago) Created by Spot Reporter Mobile Raised by Ing R (WAP) 4152692919 ingridloreen@hotmail.com





49 South Van Ness Avenue, Suite 1400 San Francisco, CA 94103 628.652.7600 www.sfplanning.org

CEQA Exemption Determination

PROPERTY INFORMATION/PROJECT DESCRIPTION

Project Address		Block/Lot(s)
SFMTA_WalkFirst Recta	angular Rapid Flashing Beacon Installation Fiscal	
Case No.		Permit No.
2023-006660ENV		
Addition/ Alteration	Demolition (requires HRE for Category B Building)	New Construction

Project description for Planning Department approval.

The San Francisco Municipal Transportation Agency (SFMTA) proposes to install new Rectangular Rapid Flashing Beacons (RRFBs) at nine intersections across San Francisco to improve pedestrian safety. RRFBs would be installed at the intersections of San Bruno Avenue at Woolsey Street, Brotherhood Way at Sagamore Street and Alemany Boulevard, Gough Street at Clay Street, Fulton Street at Clayton Street, Turk Boulevard at Willard North, Castro Street at Henry Street, Diamond Heights Boulevard at Duncan Street, Cortland Avenue at Moultrie Street, and Diamond Heights Boulevard at Berkeley Way. The proposed project (project) would involve the installation of new RRFB signal poles and foundations, pull boxes, and conduits. The project would also upgrade curb ramps in select locations, in addition to grade adjustment for select existing stormwater catch basins.

Full project description attached below.

STEP 1: EXEMPTION TYPE

The p	The project has been determined to be exempt under the California Environmental Quality Act (CEQA).		
	Class 1 - Existing Facilities. Interior and exterior alterations; additions under 10,000 sq. ft.		
	Class 3 - New Construction. Up to three new single-family residences or six dwelling units in one building; commercial/office structures; utility extensions; change of use under 10,000 sq. ft. if principally permitted or with a CU.		
	 Class 32 - In-Fill Development. New Construction of seven or more units or additions greater than 10,000 sq. ft. and meets the conditions described below: (a) The project is consistent with the applicable general plan designation and all applicable general plan policies as well as with applicable zoning designation and regulations. (b) The proposed development occurs within city limits on a project site of no more than 5 acres substantially surrounded by urban uses. (c) The project site has no value as habitat for endangered rare or threatened species. (d) Approval of the project would not result in any significant effects relating to traffic, noise, air quality, or water quality. (e) The site can be adequately served by all required utilities and public services. FOR ENVIRONMENTAL PLANNING USE ONLY 		
	Other		
	Common Sense Exemption (CEQA Guidelines section 15061(b)(3)). It can be seen with certainty that there is no possibility of a significant effect on the environment. FOR ENVIRONMENTAL PLANNING USE ONLY		

STEP 2: ENVIRONMENTAL SCREENING ASSESSMENT TO BE COMPLETED BY PROJECT PLANNER

Air Quality: Would the project add new sensitive receptors (specifically, schools, day care facilities, hospitals, residential dwellings, and senior-care facilities within an Air Pollution Exposure Zone? Does the project have the potential to emit substantial pollutant concentrations (e.g. use of diesel construction equipment, backup diesel generators, heavy industry, diesel trucks, etc.)? (<i>refer to The Environmental Information tab on the https://sfplanninggis.org/pim/</i>)
 Hazardous Materials: If the project site is located on the Maher map or is suspected of containing hazardous materials (based on a previous use such as gas station, auto repair, dry cleaners, or heavy manufacturing, or a site with underground storage tanks): Would the project involve 50 cubic yards or more of soil disturbance - or a change of use from industrial to residential? Note that a categorical exemption shall not be issued for a project located on the Cortese List if box is checked, note below whether the applicant has enrolled in or received a waiver from the San Francisco Department of Public Health (DPH) Maher program, or if Environmental Planning staff has determined that hazardous material effects would be less than significant. (refer to The Environmental Information tab on the https://sfplanninggis.org/pim/)
Transportation: Does the project involve a child care facility or school with 30 or more students, or a location 1,500 sq. ft. or greater? Does the project have the potential to adversely affect transit, pedestrian and/or bicycle safety (hazards) or the adequacy of nearby transit, pedestrian and/or bicycle facilities?
Archeological Resources: Would the project result in soil disturbance/modification greater than two (2) feet below grade in an archeological sensitive area or eight (8) feet in a non-archeological sensitive area? If yes, archeology review is required.
Subdivision/Lot Line Adjustment: Does the project site involve a subdivision or lot line adjustment on a lot with a slope average of 20% or more? (<i>refer to The Environmental Information tab on the</i> <i>https://sfplanningqis.org/pim/</i>) If box is checked. Environmental Planning must issue the exemption.
Average Slope of Parcel = or > 25%, or site is in Edgehill Slope Protection Area or Northwest Mt. Sutro Slope Protection Area: Does the project involve any of the following: (1) New building construction, except one-story storage or utility occupancy, (2) horizontal additions, if the footprint area increases more than 50%, or (3) horizontal and vertical additions increase more than 500 square feet of new projected roof area? (<i>refer to The Environmental Planning tab on the https://sfplanninggis.org/pim/</i>) If box is checked, a geotechnical report is likely required and Environmental Planning must issue the exemption.
Seismic Hazard: Landslide or Liquefaction Hazard Zone: Does the project involve any of the following: (1) New building construction, except one-story storage or utility occupancy, (2) horizontal additions, if the footprint area increases more than 50%, (3) horizontal and vertical additions increase more than 500 square feet of new projected roof area, or (4) grading performed at a site in the landslide hazard zone? (refer to The Environmental tab on the https://sfplanninggis.org/pim/) If box is checked, a geotechnical report is required and Environmental Planning must issue the exemption.
ments and Planner Signature (optional): Jennifer M Barbour Mckellar ASE SEE ATTACHED

STEP 3: PROPERTY STATUS - HISTORIC RESOURCE TO BE COMPLETED BY PROJECT PLANNER

PROPERTY IS ONE OF THE FOLLOWING: (refer to Property Information Map)		
	Category A: Known Historical Resource. GO TO STEP 5.	
	Category B: Potential Historical Resource (over 45 years of age). GO TO STEP 4.	
Category C: Not a Historical Resource or Not Age Eligible (under 45 years of age). GO TO STEP 6.		

STEP 4: PROPOSED WORK CHECKLIST

TO BE COMPLETED BY PROJECT PLANNER

Check all that apply to the project.				
	1. Change of use and new construction. Tenant improvements not included.			
	2. Regular maintenance or repair to correct or repair deterioration, decay, or damage to building.			
	 Window replacement that meets the Department's Window Replacement Standards. Does not include storefront window alterations. 			
	4. Garage work. A new opening that meets the <i>Guidelines for Adding Garages and Curb Cuts</i> , and/or replacement of a garage door in an existing opening that meets the Residential Design Guidelines.			
	5. Deck, terrace construction, or fences not visible from any immediately adjacent public right-of-way.			
	 Mechanical equipment installation that is not visible from any immediately adjacent public right-of-way. 			
	7. Dormer installation that meets the requirements for exemption from public notification under <i>Zoning</i> Administrator Bulletin No. 3: Dormer Windows.			
	8. Addition(s) that are not visible from any immediately adjacent public right-of-way for 150 feet in each direction; does not extend vertically beyond the floor level of the top story of the structure or is only a single story in height; does not have a footprint that is more than 50% larger than that of the original building; and does not cause the removal of architectural significant roofing features.			
Note:	Note: Project Planner must check box below before proceeding.			
	Project is not listed. GO TO STEP 5.			
	Project does not conform to the scopes of work. GO TO STEP 5.			
	Project involves four or more work descriptions. GO TO STEP 5.			
	Project involves less than four work descriptions. GO TO STEP 6.			

STEP 5: ADVANCED HISTORICAL REVIEW

TO BE COMPLETED BY PRESERVATION PLANNER

Check all that apply to the project.				
	1. Reclassification of property status. (Attach HRER Part I)			
	Reclassify to Category A Reclassify to Category C			
	a. Per HRER (No further historic review)			
	b. Other <i>(specify)</i> :			
	2. Project involves a known historical resource (CEQA Category A) as determined by Step 3 and conforms entirely to proposed work checklist in Step 4.			
	 Interior alterations to publicly accessible spaces that do not remove, alter, or obscure character defining features. 			
	4. Window replacement of original/historic windows that are not "in-kind" but are consistent with existing historic character.			
	5. Façade/storefront alterations that do not remove, alter, or obscure character-defining features.			

	6. Raising the building in a manner that does not remove, alter, or obscure character-defining features.			
	7. Restoration based upon documented evidence of a building's historic condition, such as historic photographs, plans, physical evidence, or similar buildings.			
	8. Work consistent with the Secretary of the Interior Standards for the Treatment of Historic Properties (Analysis required):			
	9. Work compatible with a historic district (Analysis required):			
	10. Work that would not materially impair a historic resource (Attach HRER Part II).			
	Note: If ANY box in STEP 5 above is checked, a Preservation Planner MUST sign below.			
	Project can proceed with exemption review . The project has been reviewed by the Preservation Planner and can proceed with exemption review. GO TO STEP 6.			
	Comments (<i>optional</i>): Preservation Planner Signature:			
STEP 6: EXEMPTION DETERMINATION				

TO BE COMPLETED BY PROJECT PLANNER

unusual circumstances that would result in a reasonable possibility of a significant effect. Project Approval Action: Signature:			
City Traffic Engineer's Directive	Jennifer M Barbour Mckellar		
	08/18/2023		
Supporting documents are available for review on the San Francisco Property Information Map, which can be accessed at https://sfplanninggis.org/pim/. Individual files can be viewed by clicking on the Planning Application link, clicking the "More Details" link under the project's environmental record number (ENV) and then clicking of the "Delated Decumentary link.			
the "Related Documents" link. Once signed and dated, this document constitutes an exemption pursuant to CEQA Guidelines and Chapter 31 of the SF Admin Code. Per Chapter 31, an appeal of an exemption determination to the Board of Supervisors shall be filed within 30 days after the Approval Action occurs at a noticed public hearing, or within 30 days after posting			

Step 2: Environmental Screening Comments

The proposed project meets the definition of a class 1 (CEQA Guidelines section 15301) categorical exemption, as a minor alteration of an existing public structure, because it would install new Rectangular Rapid Flashing Beacons (RRFBs) to improve pedestrian visibility and safety at nine intersections across San Francisco.

San Francisco Public Works Standard Construction Measures would be implemented, as applicable, as part of the project: (1) Seismic and Geotechnical Studies; (2) Air Quality; (3) Water Quality; (4) Traffic; (5) Noise; (6) Hazardous Materials; (7) Biological Resources; (8) Visual and Aesthetic Considerations (Project Site); and (9) Cultural Resources: Archeological Resources (Public Works Standard Archeological Measure I: Discovery during Construction) and Historic (Built Environment) Resources. Project-related physical environmental impacts would be less than significant.

None of the CEQA Guidelines section 15300.2 exceptions apply to the proposed project.

STEP 7: MODIFICATION OF A CEQA EXEMPT PROJECT

TO BE COMPLETED BY PROJECT PLANNER

In accordance with Chapter 31 of the San Francisco Administrative Code, when a California Environmental Quality Act (CEQA) exempt project changes after the Approval Action and requires a subsequent approval, the Environmental Review Officer (or his or her designee) must determine whether the proposed change constitutes a substantial modification of that project. This checklist shall be used to determine whether the proposed changes to the approved project would constitute a "substantial modification" and, therefore, be subject to additional environmental review pursuant to CEQA.

MODIFIED PROJECT DESCRIPTION

Modified Project Description:

DETERMINATION IF PROJECT CONSTITUTES SUBSTANTIAL MODIFICATION

Com	Compared to the approved project, would the modified project:		
	Result in expansion of the building envelope, as defined in the Planning Code;		
	Result in the change of use that would require public notice under Planning Code Sections 311 or 312;		
	Result in demolition as defined under Planning Code Section 317 or 19005(f)?		
	Is any information being presented that was not known and could not have been known at the time of the original determination, that shows the originally approved project may no longer qualify for the exemption?		
If at least one of the above boxes is checked, further environmental review is required			

DETERMINATION OF NO SUBSTANTIAL MODIFICATION

	The proposed modification would not result in any of the above changes.					
approv Departi accorda	If this box is checked, the proposed modifications are exempt under CEQA, in accordance with prior project approval and no additional environmental review is required. This determination shall be posted on the Planning Department website and office and mailed to the applicant, City approving entities, and anyone requesting written notice. In accordance with Chapter 31, Sec 31.08j of the San Francisco Administrative Code, an appeal of this determination can be filed to the Environmental Review Officer within 10 days of posting of this determination.					
Planner Name:		Date:				



Date:	August 18, 2023
То:	Jennifer McKellar, San Francisco Planning Department
From:	Alison Mathews, San Francisco Municipal Transportation Agency
Through:	Forrest Chamberlain, San Francisco Municipal Transportation Agency
Re:	WalkFirst Rectangular Rapid Flashing Beacon Installation Fiscal Year 2021
Case No.:	2023-006660ENV

Project Description

The San Francisco Municipal Transportation Agency (SFMTA) proposes to install new Rectangular Rapid Flashing Beacons (RRFBs) at nine intersections across San Francisco to improve pedestrian safety by alerting divers that pedestrians are crossing the street. RRFBs would be installed at the intersections of San Bruno Avenue at Woolsey Street, Brotherhood Way at Sagamore Street and Alemany Boulevard, Gough Street at Clay Street, Fulton Street at Clayton Street, Turk Boulevard at Willard North, Castro Street at Henry Street, Diamond Heights Boulevard at Duncan Street, Cortland Avenue at Moultrie Street, and Diamond Heights Boulevard at Berkeley Way. The proposed project (project) would involve the installation of new RRFB signal poles and foundations, pull boxes, and conduits. The project would also upgrade curb ramps in select locations, in addition to grade adjustment for select existing stormwater catch basins.

At the intersection of San Bruno Avenue and Woolsey Street, one new RRFB signal pole would be installed on each corner (four new poles in total). One existing curb ramp on the northeast corner of the intersection would be upgraded.

At the intersection of Brotherhood Way at Sagamore Street and Alemany Boulevard, one new RRFB pole would be installed along the eastern side and one new RRFB signal pole would be installed on the western side on the median island (two new poles in total). One new pedestrian push button pole would be installed on the eastern side of the intersection. Partial curb ramp wing reconstruction would occur for two curb ramps.

At the intersection of Gough Street and Clay Street, one new RRFB signal pole would be installed at three of the four corners (three new poles in total). No new RRFB signal pole would be installed at the northwest corner of the intersection.

At the intersection of Fulton Street and Clayton Street, one new RRFB signal pole would be installed at

the northeast corner and one new RRFB signal pole would be installed at the southeast corner (two new poles in total). One streetlight pole would be installed on the southeast corner of the intersection, and one pedestrian push button pole would be installed on the northwest corner of the intersection.

At the intersection of Turk Boulevard and Willard North, one new RRFB signal pole would be installed at the northeast corner.

At the intersection of Castro Street and Henry Street, one new RRFB signal pole would be installed at the northeast corner.

At the intersection of Diamond Heights Boulevard and Duncan Street, one new RRFB signal pole would be installed at the northeast corner and one new RRFB signal pole would be installed at the southeast corner (two new poles in total). One dual streetlight pole would be installed within the median of the intersection.

At the intersection of Cortland Avenue and Moultrie Street, one new RRFB signal pole would be installed at the southwest corner. Curb ramps would be reconstructed on the northeast corner of the intersection. Two existing on-street metered parking spaces (approximately 20 feet each in length) would be removed to improve visibility of the new RRFBs.

At the intersection of Diamond Heights Boulevard and Berkeley Way, one new RRFB signal pole would be installed at the southwest corner and one new RRFB signal pole would be installed at the southeast corner (two new poles in total). Partial curb ramp reconstruction would occur for one curb ramp on the southwest corner of the intersection.

Component/Location	Excavation Depth (Feet)	Excavation Diameter (Feet-Inches)	Excavation (Cubic Yards)
San Bruno Avenue and Woolsey Street Intersection			
One 1-A (15') signal pole adjacent to the crosswalk on the northwest corner	6'	2'6"	1.09
One 1-A (15') signal pole adjacent to the crosswalk on the northeast corner	6'	2'6"	1.09
One 1-A (15') signal pole adjacent to the crosswalk on the southwest corner	6'	2'6"	1.09
One 1-A (15') signal pole adjacent to the crosswalk on the southeast corner	6'	2'6"	1.09
Brotherhood Way at Sagamore Street and Alemany Boulevard Intersection			
One 1-A (15') signal pole on a median island adjacent to the west side of the crosswalk	6′	2'6"	1.09

Table 1 – Detailed Excavation Information Per Component

San Francisco Municipal Transportation Agency

1 South Van Ness Avenue, 7th Floor

San Francisco, CA 94103

Component/Location	Excavation Depth (Feet)	Excavation Diameter (Feet-Inches)	Excavation (Cubic Yards)
One 1-A (15') signal pole on the sidewalk in advance of the crosswalk on the east side of the intersection	6'	2'6"	1.09
One pedestrian push button pole on the sidewalk adjacent to east side of the crosswalk	1'6"	1'6"	.10
Gough Street and Clay Street Intersection			
One 1-A (15') signal pole adjacent to the crosswalk on the northeast corner	6'	2'6"	1.09
One 1-A (15') signal pole adjacent to the crosswalk on the southwest corner	6'	2'6"	1.09
One 1-A (15') signal pole adjacent to the crosswalk on the southeast corner	6'	2'6"	1.09
Fulton Street and Clayton Street Intersection			
One pedestrian push button pole adjacent to the crosswalk on the northwest corner	1'6"	1'6″	.10
One 1-A (15') signal pole adjacent to the crosswalk on the northeast corner	6′	2'6"	1.09
One 1-A (15') signal pole near the crosswalk on the southeast corner	6′	2'6"	1.09
One streetlight pole adjacent to the crosswalk on the southeast corner	9'	2'6"	1.64
Turk Boulevard and Willard North Intersection	n		
One 1-A (15') signal pole adjacent to the crosswalk on the northeast corner	6'	2'6"	1.09
Castro Street and Henry Street Intersection			
One 1-A (15') signal pole adjacent to the crosswalk on the northeast corner	6'	2'6"	1.09
Diamond Heights Boulevard and Duncan Stre	et Intersection		
One 1-A (15') signal pole adjacent to the crosswalk on the northeast corner	6'	2'6"	1.09
One 1-A (15') signal pole adjacent to the crosswalk on the southeast corner	6'	2'6"	1.09
One dual streetlight pole within the median on the east side of the intersection	9'	2'6"	1.64
Cortland Avenue and Moultrie Street Intersec	tion		

1 South Van Ness Avenue, 7th Floor

San Francisco, CA 94103

【 311 Free language assistance / 免費語言協助 / Ayuda gratis con el idioma / Бесплатная помощь переводчиков / Trợ giúp Thông dịch Miễn Phí / Assistance linguistique gratuite / 無料の言語支援 / Libreng tulong para sa wikang Filipino / 무료 언어 지원 / การช่วยเหลือทางด้านภาษาโดยไม่เสียค่าใช้จ่าย / خط المساعدة المجاني على الرقم / Libreng tulong para sa wikang Filipino / 무료 언어 지원 / การช่วยเหลือทางด้านภาษาโดยไม่เสียค่าใช้จ่าย / خط المساعدة المجاني على الرقم / المعادي على الرقم / المعادي على الرقم / المعادي القالي المعادي ال

Component/Location	Excavation Depth (Feet)	Excavation Diameter (Feet-Inches)	Excavation (Cubic Yards)
One 1-A (15') signal pole adjacent to the crosswalk on the southwest corner Diamond Heights Boulevard and Berkeley Wa	6' y Intersection	2'6"	1.09
One 1-A (15') signal pole adjacent to the crosswalk on the southwest corner	6'	2'6"	1.09
One 1-A (15') signal pole adjacent to the crosswalk on the southeast corner	6'	2'6"	1.09

The following proposed project locations are adjacent to historic resources:

- Gough/Clay streets intersection (historic buildings on adjacent block/lots 0617/008-010)
- Castro/Henry streets intersection (historic building on adjacent block/lot 3540/092)
- Diamond Heights Boulevard/Duncan Street intersection (historic buildings on adjacent block/lots 7515A/001-012 and 7504A/005-018; these buildings comprise part of the Diamond Heights Historic District)

The proposed work would be carried out by SFMTA and San Francisco Public Works crews, in addition to a licensed contractor managed by San Francisco Public Works with funding/oversight from SFMTA. Construction is anticipated to last approximately three months at each intersection. San Francisco Public Works Standard Construction Measures would be implemented, as applicable, as part of the project: (1) Seismic and Geotechnical Studies; (2) Air Quality; (3) Water Quality; (4) Traffic; (5) Noise; (6) Hazardous Materials; (7) Biological Resources; (8) Visual and Aesthetic Considerations (Project Site); and (9) Cultural Resources: Archeological Resources (Public Works Standard Archeological Measure I: Discovery during Construction) and Historic (Built Environment) Resources. Contractors would use concrete saws and jackhammers but no pile-drivers. The project would not result in the removal of any existing trees or on-street loading spaces.

There are no past, present or reasonably foreseeable projects within the vicinity of each of the proposed project sites that would combine with the project to result in a cumulative impact.

Attachments

Attachment A: WalkFirst FY21 Rectangular Rapid Flashing Beacon Location Map Attachment B: Site Plans

Approval Action

The project would be approved by the City Traffic Engineer's Directive, which does not occur at a noticed public hearing. Therefore, as defined by San Francisco Administrative Code Chapter 31, Sections 31.04(h)(2) and 31.08(g), the Approval Action for the purpose of CEQA would be the posting of the date of the Engineer's Directive on the Planning Department website. The Approval Action starts the 30-day exemption appeal period.