SFMTA - TASC SUMMARY SHEET

PreStaff_Date: 9/5/2023	Public Hearing Co	nsent	No objections:						
Requested_by: SFMTA			-						
Handled: Dustin White And That	Public Hearing Re	gular	Item Held:						
Section Head : CL/M	Informational / Otl PH - Regular	her	Other:						
Location: Judah Street at La Playa Street and Lower Great Highway									
Subject: N Judah Terminal Safet	y Improvements								
PROPOSAL / REQUEST: ESTABLISH – NO RIGHT TURN Lower Great Highway, northbound, at Ju ESTABLISH – NO LEFT TURN Lower Great Highway, southbound, at Ju ESTABLISH – RIGHT TURN ONLY La Playa Street, northbound, at Judah St ESTABLISH – RIGHT TURN ONLY, EXO Judah Street, westbound, at La Playa Str ESTABLISH – DEAD END La Playa Street, southbound, at Irving St ESTABLISH – TOW-AWAY NO STOPPI	rdah Street reet CEPT MUNI reet reet (south leg of La Playa S NG ANYTIME	Street clos	sed at Judah Street)						
La Playa Street, east side, from Judah S									
BACKGROUND INFORMATION / COMMENTS The CPUC requests changes to address a history of collisions involving motorists and N Judah LRVs at the terminal. 15 reported collisions between May 2019 and February 2023 involving N Judah LRVs. All vehicle movements would be restricted that are currently physically blocked when a train is at the terminal. Forced right turns for northbound La Playa Street and westbound Judah Street to address poor visibility of crossing pedestrians when a train occupies the terminal.									
-2 police reported collisions in past 5 year southbound motorist; motorycle vs. motor -107 scheduled trains/day from 5:15am-1 -Average scheduled layover duration = 17 -PM peak hour traffic volume for all appro -ADT, Lower Great Highway north of Juda -Removes 4 parking spaces	cycle rear-end on La Playa 2:30am 7 mins aches = 712 vehicles (Marc	ch 2023)							
HEARING NOTIFICATION AND PR			IMENTAL CLEARANCE BY: A Attached M Pending						
CHECK IF PREPARING SEPARATE	SFMTA BOARD CALEI	NDAR ITI	EM FOR PROPOSAL:						



N Judah Terminal Improvements

Legislation for 11/3/2023 Public Hearing

Judah Street at La Playa Street and Lower Great Highway – N Judah Terminal Safety Improvements

ESTABLISH – NO RIGHT TURN Lower Great Highway, northbound, at Judah Street

ESTABLISH – NO LEFT TURN Lower Great Highway, southbound, at Judah Street

ESTABLISH – RIGHT TURN ONLY La Playa Street, northbound, at Judah Street

ESTABLISH – RIGHT TURN ONLY, EXCEPT MUNI Judah Street, westbound, at La Playa Street

ESTABLISH – DEAD END La Playa Street, southbound, at Irving Street (south leg of La Playa Street closed at Judah Street)

ESTABLISH – TOW-AWAY NO STOPPING ANYTIME La Playa Street, east side, from Judah Street to 130 feet southerly

ESTABLISH – NO PARKING ANY TIME La Playa Street, west side, from Judah Street to 77 feet northerly

(Supervisor District 4)

Proposal to restrict turns and make traffic circulation changes to reduce conflicts between N Judah trains and other vehicles and to improve pedestrian safety.

Dustin White, dustin.white@sfmta.com

Summary

- California Public Utilities Commission requires changes to the intersection to address pattern of collisions involving motorists and N Judah trains at the line's western terminal located within the intersection of Judah Street, La Playa Street and Lower Great Highway.
 - 15 property damage incidents involving trains and motor vehicles from 05/19 to 02/23.
 - o 2 police-reported injury collisions in past 5 years:
 - 8/25/22: Pedestrian crossing Lower Great Highway in north crosswalk hit by southbound motorist.
 - 11/27/20: Motorcycle rear-ended motorcycle on La Playa.
 - •
- SFMTA staff have developed low-cost design changes to restrict vehicular access through the train terminal area these restrictions are effectively in place under existing conditions whenever a train occupies the terminal. 107 trains/day use terminal on weekdays from 5:30am-12:30am with an average scheduled layover duration of 17 minutes
- When a train is present, it limits the amount of width on La Playa Street for two-way traffic to proceed through the intersection.
- Relocating the terminal onto Judah Street between 48th Avenue and La Playa Street is not feasible at this time:
 - Storing trains on Judah would block residential driveways and remove access to an accessible boarding ramp at the first inbound stop located adjacent to the existing terminal

CPUC Coordination

On 11/30/2022, the California Public Utilities Commission (CPUC) notified the SFMTA that changes to the N Judah terminal were required due to a pattern of collisions. The CPUC recommended that the terminal be relocated, which the SFMTA does not consider feasible.

On 1/26/2023 SFMTA staff met with CPUC staff onsite to review potential mitigations. The SFMTA agrees that modifications to the intersection are necessary to improve safety. SFMTA staff recommend restricting motor vehicle access between La Playa Street and Lower Great Highway at this intersection to prevent motorists from sideswiping trains or parking illegally and being sideswiped as a train enters or leaves the terminal. Additionally, converting La Playa Street to one-way northbound between Kirkham and Irving streets reduces conflicts between two-way traffic through the intersection and improves visibility of pedestrians.

Community Input

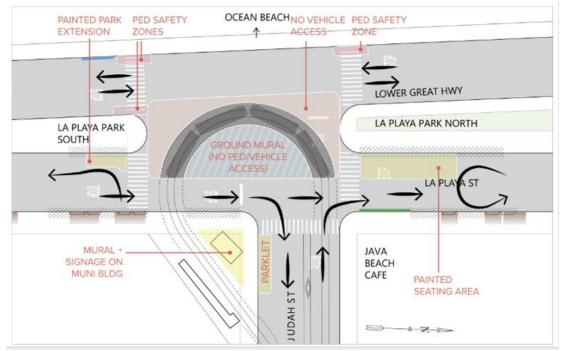
An earlier version of the project was presented at an open house event on 6/29/23 that included converting La Playa Street to one-way northbound between Kirkham and Irving streets and adding angled parking on the west side of La Playa Street between Kirkham Street and 165 feet north of Judah Street. Residents expressed concerns and suggestions including:

- Concerns about circulation impacts of one-way proposal
- Concerns that angled parking on La Playa Street north of Judah Street near Java Beach café could result in congestion when double parking or deliveries occur.
- Requests that the N Judah terminal be relocated onto Judah Street.
- Requests that angled parking be added on Lower Great Highway between Lincoln Way and Kirkham Street to discourage oversize vehicles from parking.
- Suggestion for forced right turn on northbound La Playa Street at Judah Street to reduce traffic moving through the intersection and improve pedestrian safety.

Background

2012-14: La Playa Neighborhood Coalition began community redesign effort focused on improving social gathering space with seating, signage, plantings and pedestrian safety improvements – some minor landscaping and seating improvements were implemented in coordination with Public Works in 2014.

2016-17: Planning Department led City effort to design and permit improvements envisioned by community with funding from Supervisor Tang's Office. *Final proposal shown below included traffic circulation changes and repurposing of parking – was not implemented due to community opposition.*



2018-22: Incremental changes consistent with original community vision, including:

- · Painted safety zones at crosswalks across Lower Great Highway
- Raised crosswalk across La Playa Street (north leg)
- Speed humps on Lower Great Highway and La Playa Street between Kirkham and Irving streets
- NO RIGHT TURN on southbound La Playa at Judah
- · Delineators to deter illegal parking within train dynamic envelope
- Mural on Muni operator restroom building
- Shared space at Java Beach Cafe

Existing Conditions

Aerial view of N Judah terminal at intersection of La Playa Street, Judah Street, Lower Great Highway



View North on La Playa Street at Judah Street





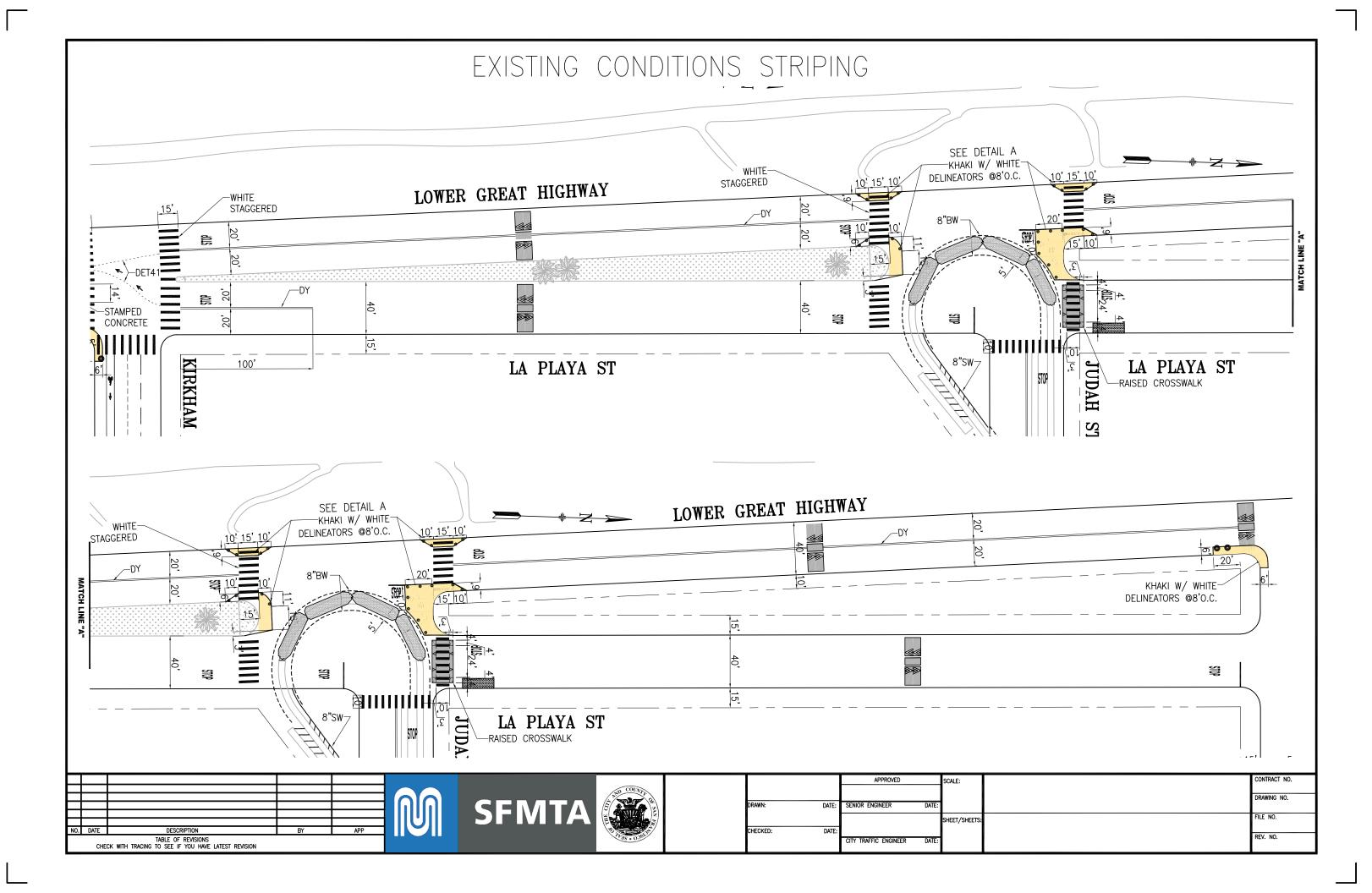
View South on La Playa Street at Judah Street

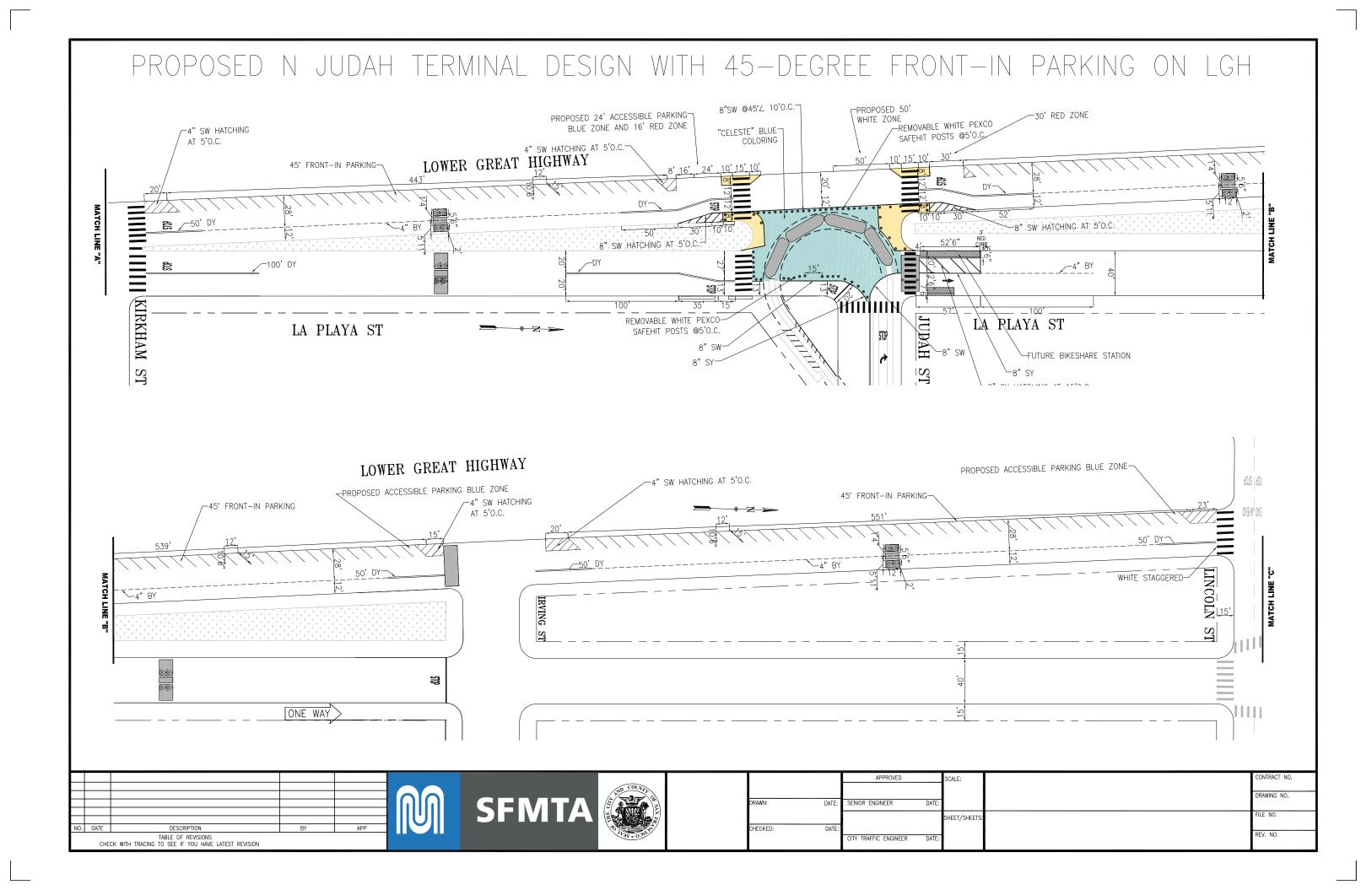
View West on Judah Street at La Playa Street

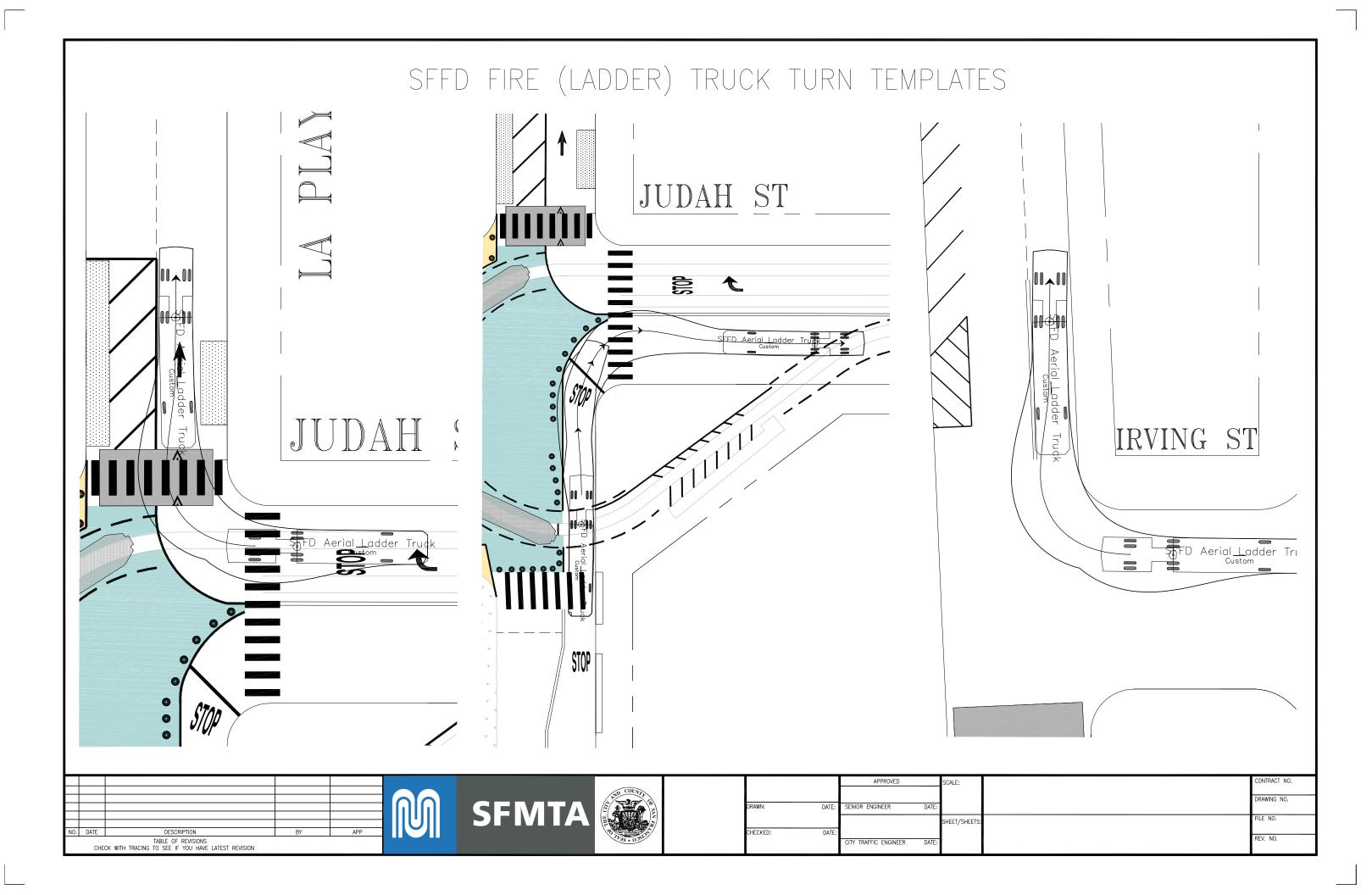


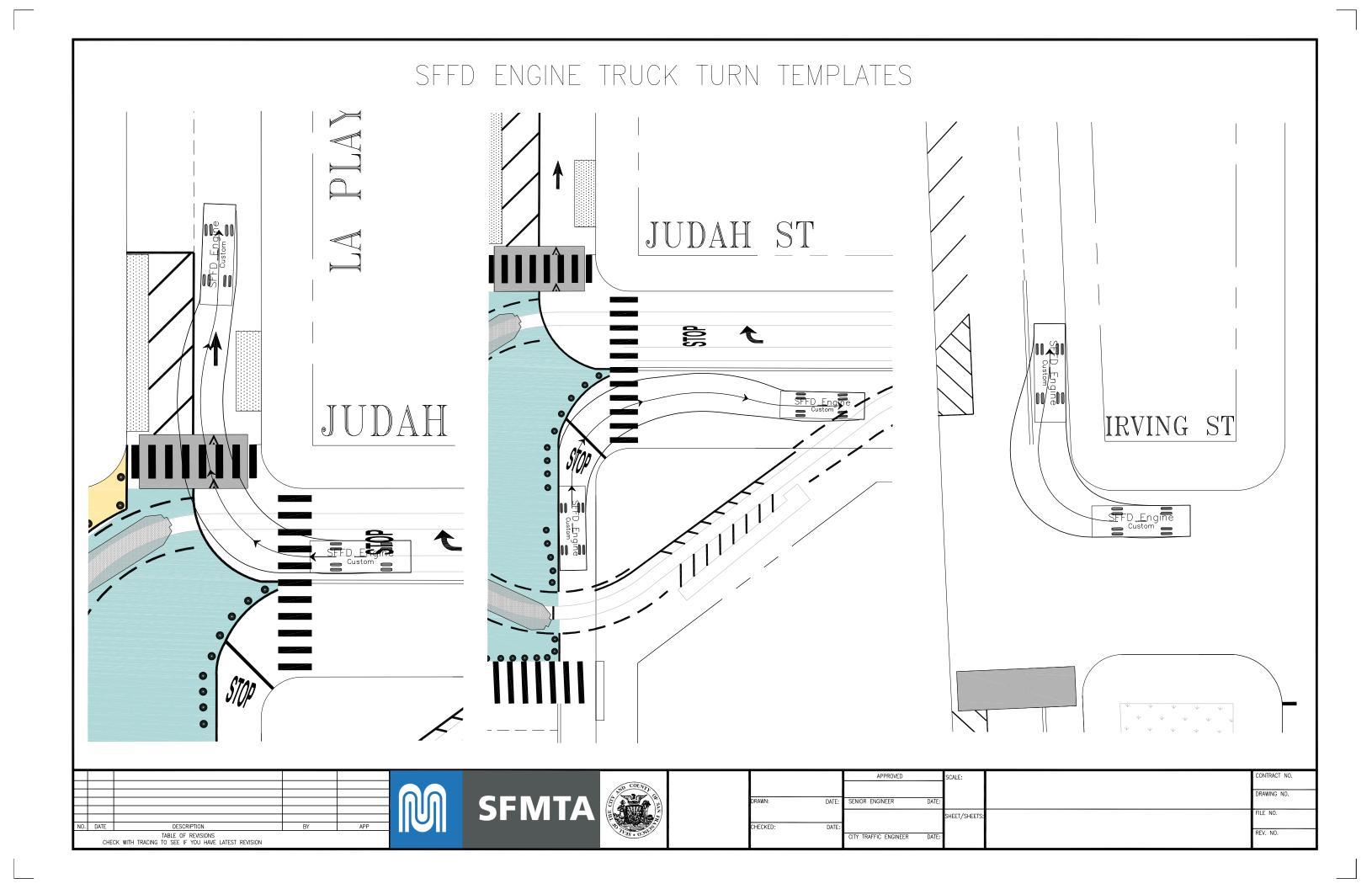


View East from Lower Great Highway\









Surveyor: Dustin White

Location: Judah/La Playa/Lower Great Highway

Date: 3/3/2023

Time: 4:00-5:00 pm

Notes: Count conducted Friday to capture added volumes due to Upper Great Highway scheduled

weekend closure

Poor stop sign compliance NB/SB LGH

Muni N Judah LRVs occupy intersection at most times

Heavy pedestrian activity at north legs of La Playa and LGH

*Indicates movements that occured when Muni LRV was not present

15-min	Judah			La F	Playa	La P	laya	LGH				
	W	estbou	nd	North	bound	South	bound	Northbound	Sc	15-min		
Interval	LT to	LT to	RT to	TH to	RT to	LT to	TH to	TH to	UT to	LT to	TH to	Total
Start	LP	LGH	LP	LP	Judah	Judah	LP	LGH	NB LP*	Judah*	LGH	
4:00 PM	0	0	1	28	3	1	8	35	0	0	84	160
4:15 PM	0	0	4	30	1	2	8	36	0	0	110	191
4:30 PM	0	1	3	26	1	2	9	41	0	0	109	192
4:45 PM	1	0	5	28	2	3	7	38	2	1	82	169
1-Hour Total	1	1	13	112	7	8	32	150	2	1	385	712

TransBASE Internal Dashboard

Geographic Extent: 27960000: LA PLAYA at JUDAH ST Spatial Intersect: SFMTA Intersection Related (<=20ft or <=150ft if Rear End) Data Range: 04/01/2019 to 03/31/2023 Pull Date: 5/10/2023

Geographic Extent



Notes from police reports:

8/25/22 pedestrian-motor vehicle collision occurred in north leg crosswalk crossing Lower Great Highway, SB motorist ran stop sign

9/13/22 bike-motor vehicle collision occurred on Upper Great Highway

8/16/22 collision involving two motorcycles occurred in Upper Great Highway - police report lists 8/16/22, TransBASE database lists 11/27/20

TransBASE Internal Dashboard

Geographic Extent: 27960000: LA PLAYA at JUDAH ST Spatial Intersect: SFMTA Intersection Related (<=20ft or <=150ft if Rear End) Data Range: 04/01/2019 to 03/31/2023 Pull Date: 5/10/2023

Collision/Party/Victim Table Showing 1 to 3 of 3 entries

Count of Fatal Collisions: 0 Count of Non-Fatal Injury Collisions: 3 Total Count of Fatal/Non-Fatal Injury Collisions: 3

Case ID	Collision Date	Collision Time	Day of Week	Primary Road	Secondary Road	Distance	Direction	Party 1 Type	Party 1 Direction of Travel	Party 1 Movement Preceeding Crash	Party 2 Type	Party 2 Direction of Travel	Party 2 Movement Preceeding Crash	Vehicle Code Violation	Highest Degree of Injury	Type of Collision	Motor Vehicle Involved With	Hit and Run	Road Surface	Road Condition	Lighting
220625387	09/13/2022	17:26	Tuesday	LA PLAYA	JUDAH ST	0	Not Stated	Bicyclist	West	Proceeding Straight	Driver	South	Proceeding Straight	CVC 21804(a)	Injury (Severe)	Broadside	Bicycle	No	Dry	No Unusual Condition/ Not Stated	Daylight
220572471	08/25/2022	00:50	Thursday	GREAT HWY	JUDAH ST	0	Not Stated	Driver	South	Proceeding Straight	Pedestrian	East	Proceeding Straight	CVC 22350	Injury (Complaint of Pain)	Vehicle/ Pedestrian	Pedestrian	Felony	Wet	No Unusual Condition/ Not Stated	Dark - Street Lights
200717368	11/27/2020	20:18	Friday	LA PLAYA	JUDAH ST	30	South	Driver	South	Proceeding Straight	Driver	South	Proceeding Straight	CVC 21703	Injury (Complaint of Pain)	Rear End	Other Motor Vehicle	No	Dry	No Unusual Condition/ Not Stated	Dark - Street Lights

PUBLIC UTILITIES COMMISSION

505 Van Ness Ave San Francisco, CA 94102



November 30, 2022

File Number: COR2022100003 La Playa and Judah Street City of San Francisco, County of San Francisco

Melvyn Henry Chief Safety Officer San Francisco Municipal Transportation Agency 1 South Van Ness Ave, 6th Floor San Francisco, CA 94103

SENT VIA EMAIL

Re: Safety Concerns on La Playa and Judah Street At-Grade Highway-Light Rail Transit Crossing, Identified as CPUC No. 125N-13.58 in the City of San Francisco, County of San Francisco.

Dear Mr. Henry:

The California Public Utilities Commission (CPUC) has regulatory and safety oversight over all Highway-Light Rail Transit crossings in California. During a recent review of incidents at the La Playa and Judah Street Highway-Light Rail Transit crossing (crossing), identified above, staff from the CPUC's Rail Transit Safety Branch (RTSB) and Rail Crossings and Engineering Branch (RCEB) has noticed an unusually high number of incidents at this crossing within the last three years. Below is a table summarizing those incidents.

Date of Incident	Description of Incident
11/16/2022	South Bound Motorist with trailer Made a U-turn on Great Highway
7/4/2022	Left turn into Judah
3/25/2022	West bound driver turning left on Great Highway
3/18/2022	Parked Vehicle near the tracks
2/11/2022	Right turn while going south bound on La Playa
1/14/2022	Parked Garbage Truck Near the Tracks
10/20/2021	City's Parks and Recs Vehicle attempting to squeeze past the train from Judah St
9/27/2021	Ambulance parked next to the tracks to give medical attention to a citizen and
	was hit after the train began to move
8/05/2021	West bound driver attempting to turn right onto the Great Highway
8/23/2020	South bound motorist on La Playa attempting to turn right onto Great Highway
2/9/2020	South bound motorist on La Playa attempting to turn right onto Great Highway
2/8/2020	South bound motorist on La Playa attempting to turn right onto Great Highway
5/19/2019	Vehicle parked within the dynamic envelope

Currently 114 trains per day travel through the crossing. Per our last conversation with San Francisco Municipal Transportation Agency (SFMTA) staff, the crossing is routinely occupied by parked two-car trains for extended periods of time. **The CPUC staff considers storing a 2 car consist in an active four-way intersection a hazardous condition.**

Melvyn Henry COR2022100003 November 29, 2022 Page 2 of 2

- Utilizing an intersection as a temporary storage facility for trains confuses motorists who are both familiar and unfamiliar with the crossing. Several of the incidents involved vehicles owned and operated by the City of San Francisco as well as rental vehicles.
- When a train is occupying the crossing, the Light Rail Vehicle's (LRV) block the path of vehicles traveling south bound on La Playa Street, forcing the automobiles into the opposing lane in order to continue forward or turn left to Judah. The parked LRV's force motorists to make this dangerous maneuver which can lead to head on vehicle-to-vehicle collisions.
- Autonomous vehicles may have a difficult time navigating this corridor.
- A LRV blocking the intersection will confuse motorists whose GPS navigation systems have directed them to use the intersection.
- On September of 2021, an emergency response vehicle parked in proximity of a two-car LRV to perform their duties. The two-car LRV left the scene and struck the ambulance as it moved through the turn around. This hazardous condition was created by a two-car, parked LRV blocking a four-way intersection.
- A LRV parked in the middle of the intersection may increase the time necessary for emergency responders to reach the scene of an incident, reducing public safety in the area.

The CPUC recommends SFMTA find an alternative location to park their trains to create a safer environment for San Francisco residents and visitors and increase the level of service for motorists at the intersection. The current satellite view shows the storage of trains in between the Avenues on Judah.



Please reply to CPUC staff in writing by January 31, 2023 with the City of San Francisco's plan to address the safety concerns at the crossing. For crossing safety questions, please contact Sia Mozaffari at (415) 471-4129 or <u>siavash.mozaffari@cpuc.ca.gov</u>. For SFMTA incident questions, please contact Jimmy Xia at (415) 517-7052 or jimmy.xia@cpuc.ca.gov.

Sincerely,

Félix Ko, P.E. Senior Utilities Engineer Rail Crossings and Engineering Branch Rail Safety Division



London Breed, Mayor

Gwyneth Borden, Chair Amanda Eaken, Vice Chair Stephanie Cajina, Director Steve Heminger, Director Fiona Hinze, Director Manny Yekutiel, Director

Jeffrey Tumlin, Director of Transportation

January 12, 2023

Felix Ko Senior Utilities Engineer Rail Crossings & Engineering Branch - Rail Safety Division California Public Utilities Commission 505 Van Ness Ave, San Francisco, CA 94102

Subject: Safety Concerns on La Playa and Judah Street At-Grade Highway-Light Rail Transit Crossing, Identified as CPUC no. 125N-13.58 in the City of San Francisco, County of San Francisco

Dear Mr. Ko:

On November 30, 2022, we received a letter from the CPUC that describes safety concerns regarding the storage of 2-car consists at the intersection of La Playa and Judah. This letter noted that the CPUC considers this to be a hazardous condition.

Over the summer, minor improvements were made to this intersection and staff are assessing the feasibility of additional improvements. We would like to request a meeting with CPUC staff to discuss these improvements. Please let us know if you are available during any of the following dates and times for an onsite meeting to discuss the La Playa and Judah Street intersection:

- Tuesday, January 24th at 11:00 am
- Wednesday, January 25th at 12:30 pm
- Thursday, January 26th at 11:30 am (preferred)

Thank you for your staff's continued commitment to safety.

Sincerely,

Melvyn Henry

Melvyn Henry Director of System Safety

Julie Kirschbaum Director of Transit

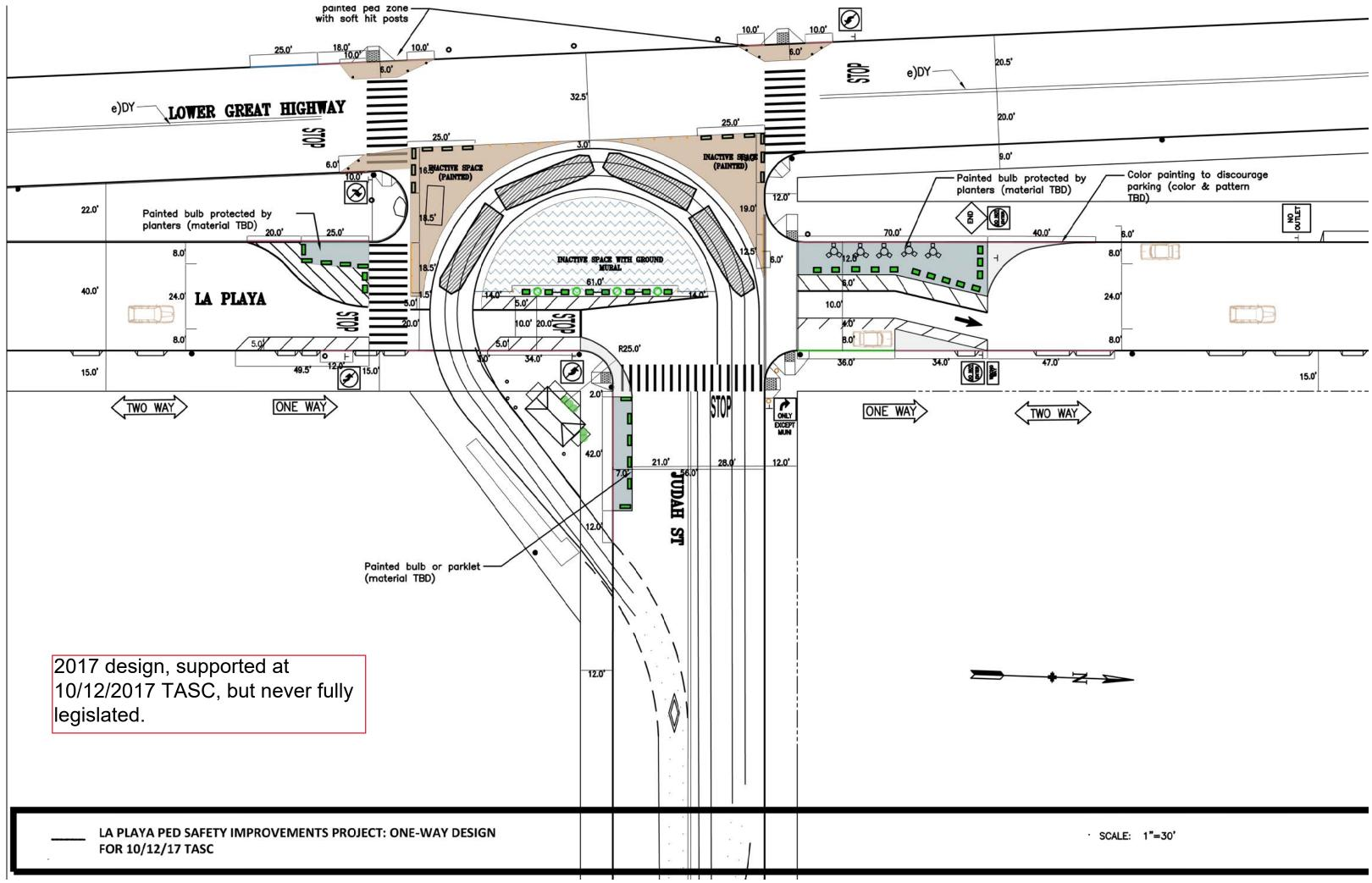
Cc: Jeffrey Tumlin, Director of Transportation Susan Cleveland-Knowles, Deputy City Attorney Stephanie Stuart, Deputy City Attorney

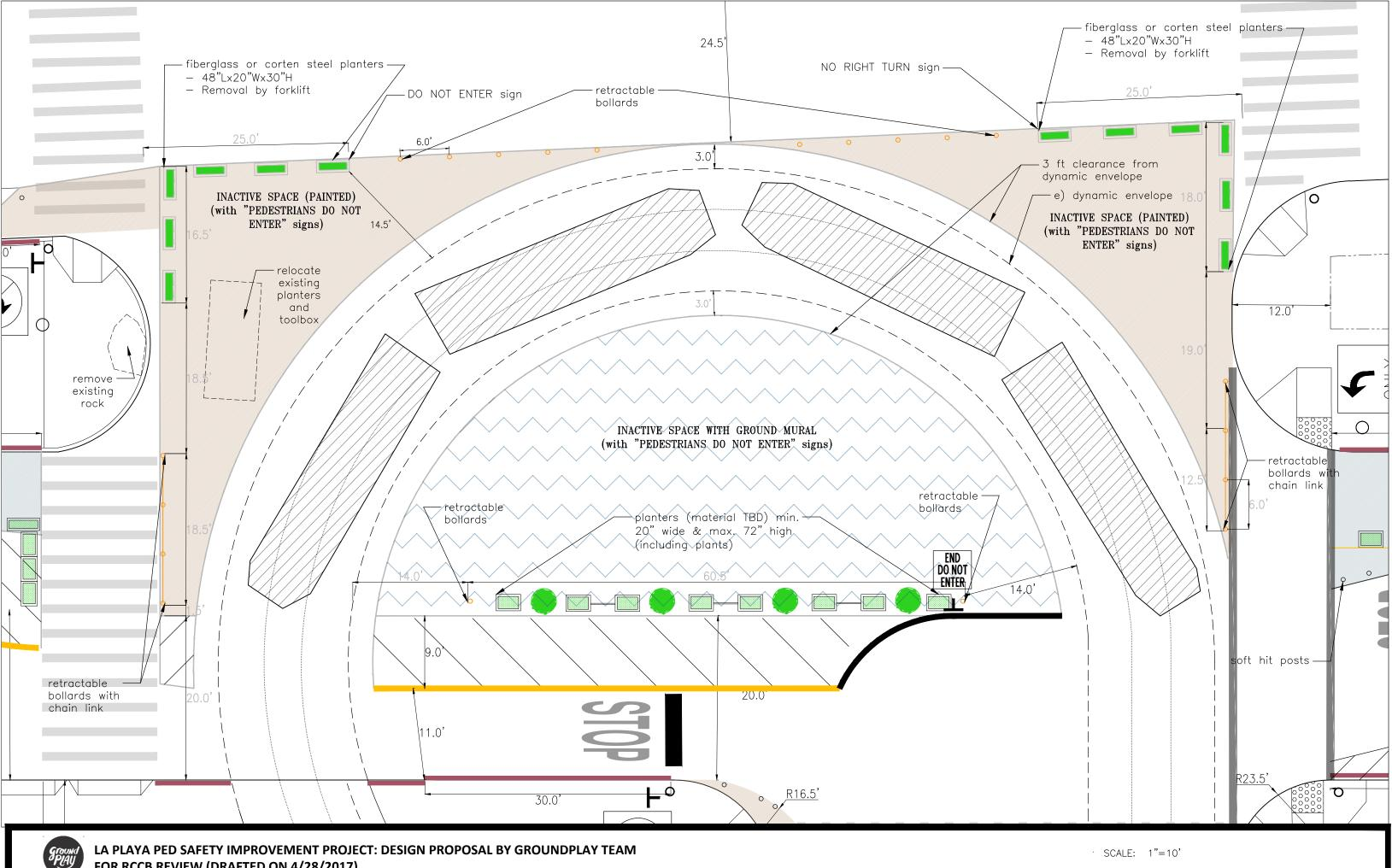
San Francisco Municipal Transportation Agency 1 S

1 South Van Ness Avenue, 7th Floor

San Francisco, CA 94103 SFMTA.com

【 311 Free language assistance / 免費語言協助 / Ayuda gratis con el idioma / Бесплатная помощь переводчиков / Trợ giúp Thông dịch Miễn phí / Assistance linguistique gratuite / 無料の言語支援 / Libreng tulong para sa wikang Filipino / 무료 언어 지원 / การช่วยเหลือทางด้านภาษาโดยไม่เสียค่าใช้ง่าย / خط المساعدة المجانى على الرقم / Libreng tulong para sa wikang Filipino / 무료 언어 지원 / การช่วยเหลือทางด้านภาษาโดยไม่เสียค่าใช้ง่าย / خط المساعدة المجانى على الرقم / المعادي المعادي المعادي المعادي المعادي المعادي المعادي المعادي الحالي المعادي المعادي





FOR RCCB REVIEW (DRAFTED ON 4/28/2017)