SFMTA - TASC SUMMARY SHEET

PreStaff_Date: 10/3/2023	Public Hearing	Consent	No objections:								
Requested_by: D4	☐ Public Hearing I	Regular	Item Held:								
Handled: Dustin White	Informational / (Other	Other:								
Section Head : CL/M	PH - Regular										
Location: Lower Great Highway, b	oetween Lincoln Way a	ind Kirkhan	n Street								
Subject: Angle Parking											
PROPOSAL / REQUEST: ESTABLISH – 45 DEGREE ANGLE PAR Lower Great Highway, west side, from L Lower Great Highway, west side, from 7 Lower Great Highway, west side, from K	incoln Way to Irving Stre feet north of Judah Stre	eet to Irving	Street								
ESTABLISH – TOW-AWAY NO STOPP Lower Great Highway, east side, from Li		reet									
ESTABLISH – RED ZONE Lower Great Highway, west side, from Ir Lower Great Highway, west side, from L											
ESTABLISH – BLUE ZONE Lower Great Highway, west side, from 3 Lower Great Highway, west side, from 2 Lower Great Highway, west side, from 9 Lower Great Highway, west side, from 2	6 feet to 38 feet south of 2 feet to 132 feet south c	Irving Stree of Judah Stre	t eet								
BACKGROUND INFORMATION / CO Request from District 4 Supervisor to add											
Existing regulations restrict overnight par	king for vehicles over 22	feet long or	7 feet high.								
Proposal results in net loss of 21 parking	spaces.										
HEARING NOTIFICATION AND PR	OCESSING NOTES:		IMENTAL CLEARANCE BY: 「A ☐ Attached ☑ Pending								
CHECK IF PREPARING SEPARATE	SFMTA BOARD CAL	ENDAR IT	EM FOR PROPOSAL:								



Lower Great Highway Angled Parking

October 2023 Project Overview

Legislation (Lower Great Highway Angle Parking)

ESTABLISH - 45 DEGREE ANGLE PARKING

Lower Great Highway, west side, from Lincoln Way to Irving Street

Lower Great Highway, west side, from 40 feet north of Judah Street to Irving Street

Lower Great Highway, west side, from Kirkham Street to 463 feet northerly

ESTABLISH - TOW-AWAY NO STOPPING ANYTIME

Lower Great Highway, east side, from Lincoln Way to Kirkham Street

ESTABLISH - RED ZONE

Lower Great Highway, west side, from Lincoln to 34 feet southerly

Lower Great Highway, west side, from Irving Street to 33 feet northerly

Lower Great Highway, west side, from Irving Street to 26 feet southerly

Lower Great Highway, west side, from Judah Street to 40 feet northerly

Lower Great Highway, west side, from 60 feet south of Judah Street north crosswalk to Judah Street

south crosswalk

ESTABLISH - WHITE ZONE, PASSENGER LOADING, AT ALL TIMES

Lower Great Highway, west side, from 10 feet to 60 feet south of Judah Street north crosswalk

ESTABLISH - BLUE ZONE

Lower Great Highway, west side, from 34 feet to 46 feet south of Lincoln Way

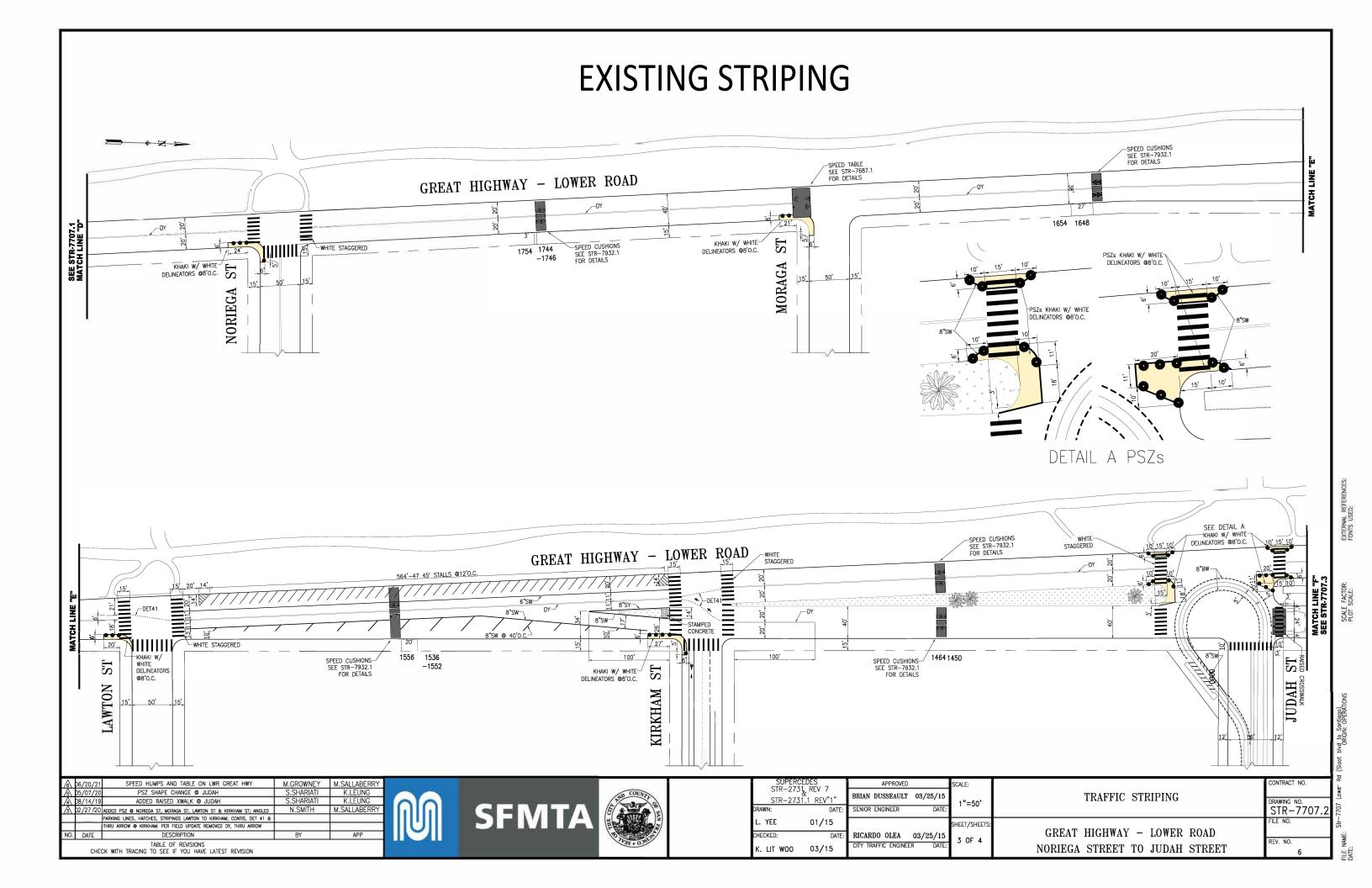
Lower Great Highway, west side, from 26 feet to 38 feet south of Irving Street

Lower Great Highway, west side, from 92 feet to 116 feet south of Judah Street

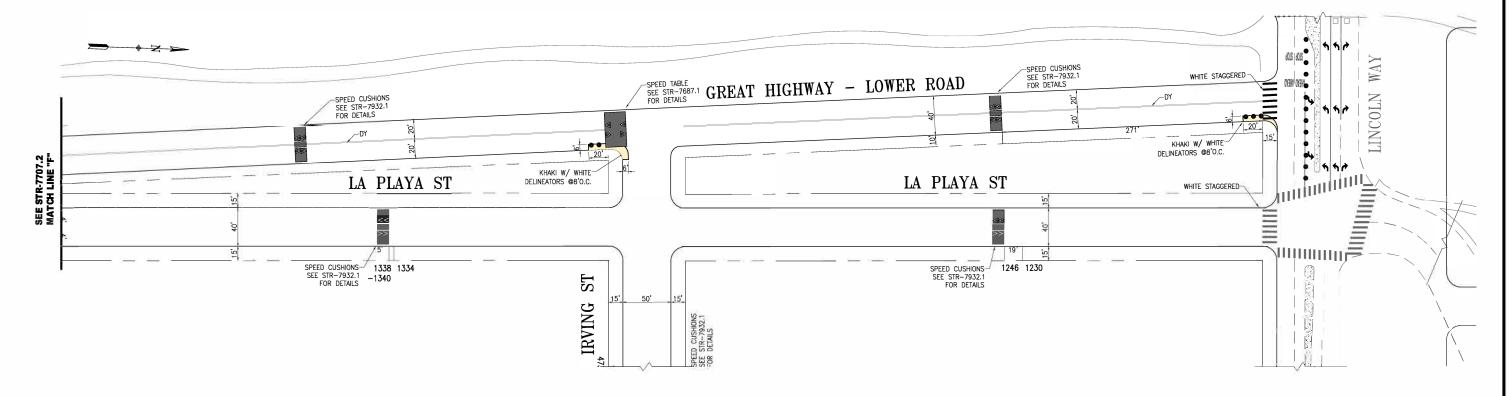
(Supervisor District 4)

Proposal to remove all parking from east side and convert parallel parking to angle parking on west side of Lower Great Highway between Lincoln Way and Kirkham Street, including three blue zones.

Dustin White, dustin.white@sfmta.com



EXISTING STRIPING



/2\	06/20/21	SPEED HUMPS AND TABLE ON LWR GREAT HWY & LA PLAYA	M.GROWNEY	M.SALLABERRY								
A	02/27/20	ADDED PSZ @ IRVING ST, LINCOLN WAY	N.SMITH	M.SALLABERRY								
NO.	DATE	DESCRIPTION	BY	APP								
	TABLE OF REVISIONS											





COUNTY OF SERVICE SERV	
--	--

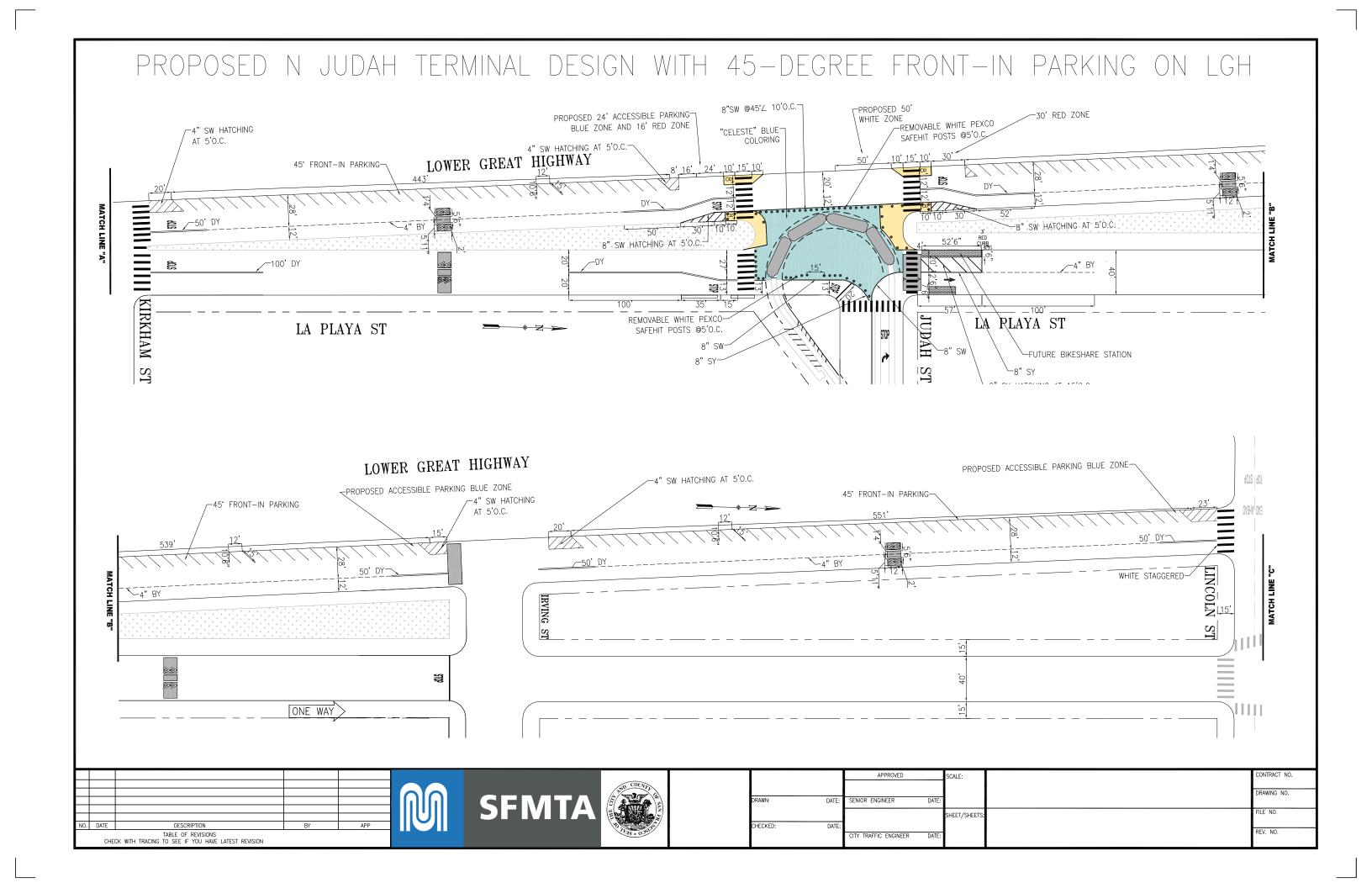
SUPERCEDES	PPROVED	SCALE:		CONTRACT NO
STR-2731 REV"7" BRIAN DU	SEAULT 03/25/15	1"=50'	TRAFFIC STRIPING	DRAWING NO.
DRAWN: DATE: SENIOR EN	INEER DATE:	1 -50		STR-7707.
L. YEE 1/2015		SHEET/SHEETS:		FILE NO.
CHECKED: DATE: RICARDO	OLEA 03/25/15	4 OF 4	LA PLAYA & GREAT HIGHWAY - LOWER ROAD	L
K. LIT WOO 3/2015	ENGINEER DATE:	4 UF 4	JUDAH STREET TO LINCOLN WAY	REV. NO.

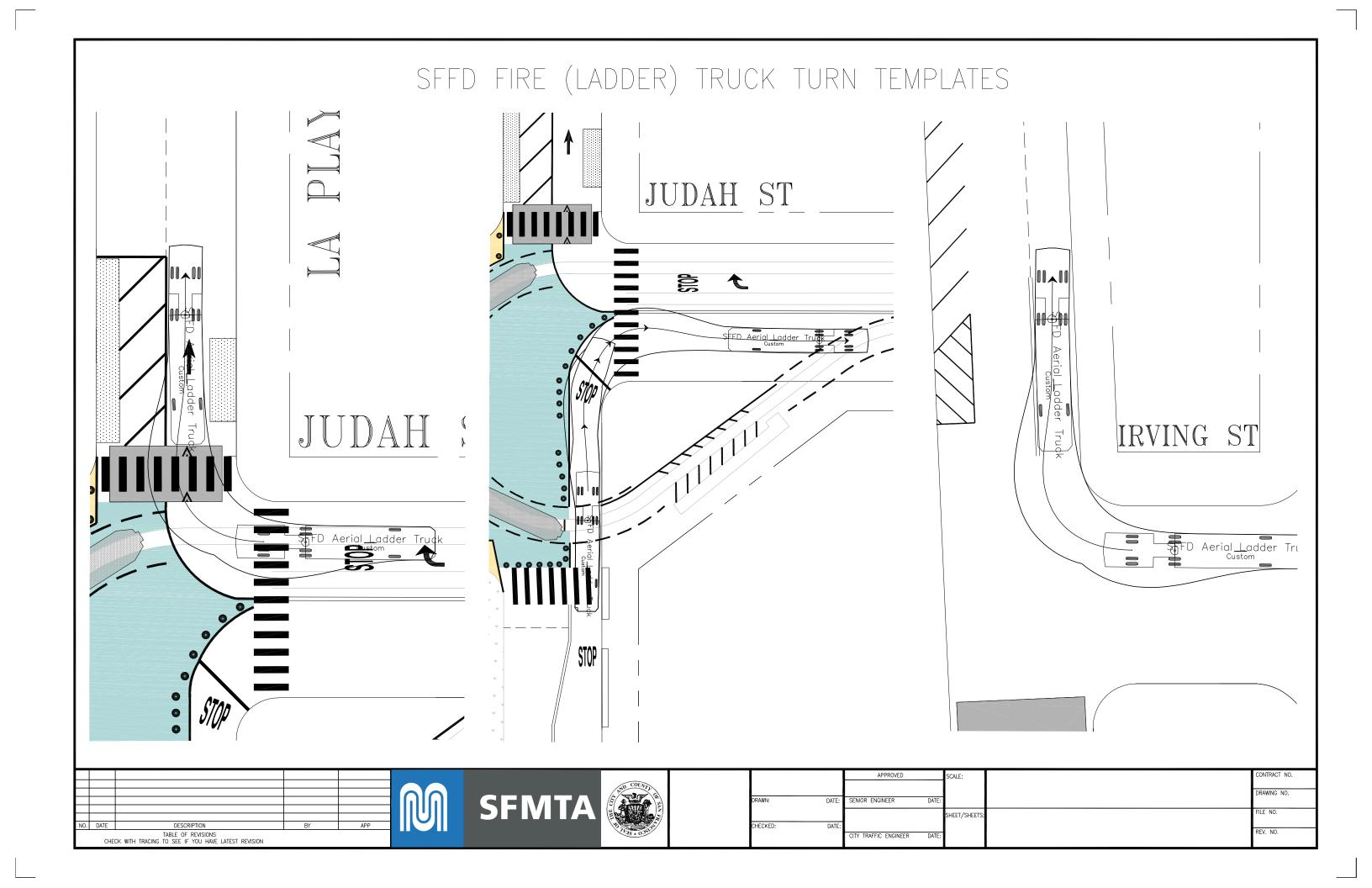
FONTS USED:

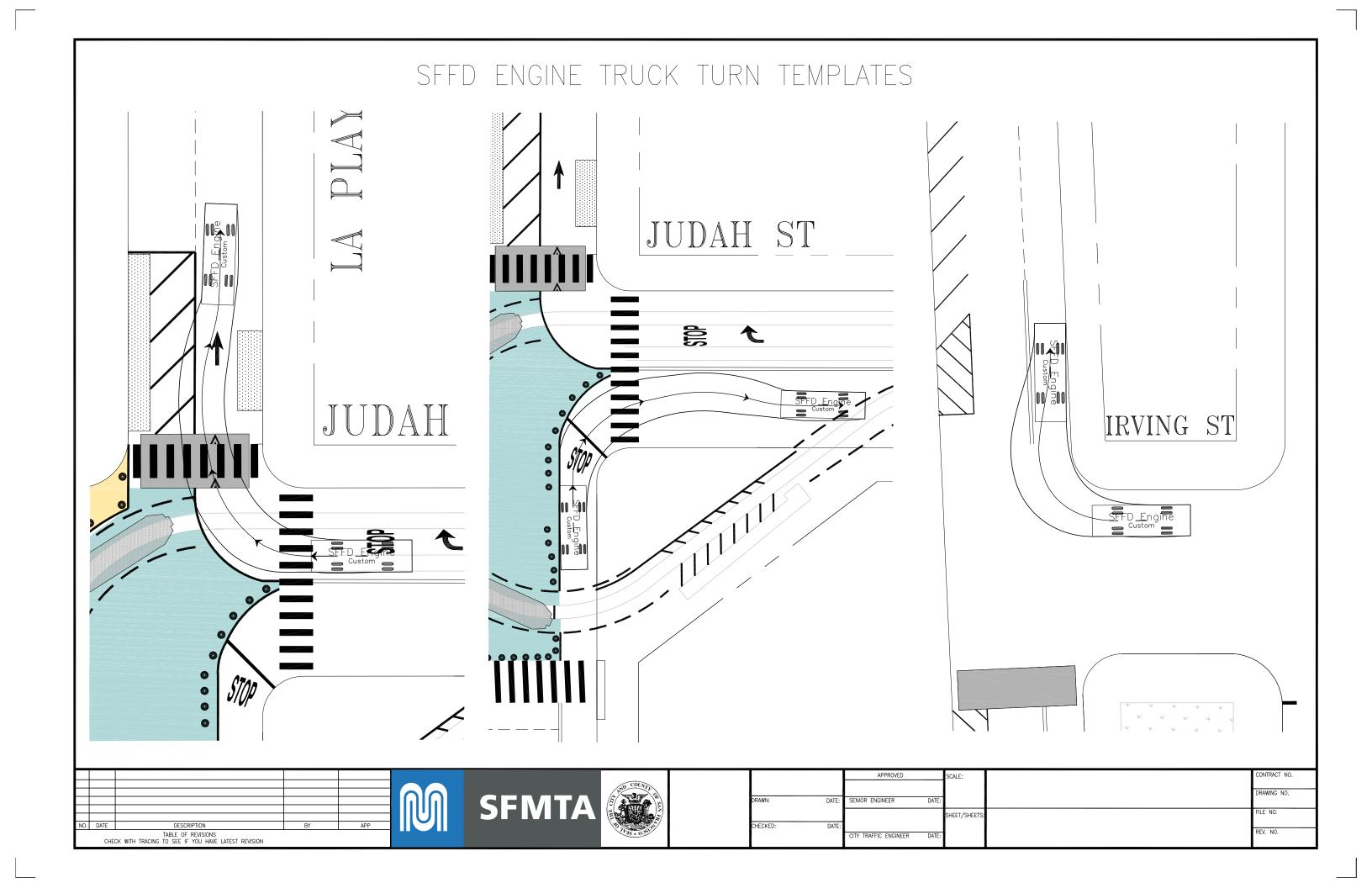
SCALE FACTOR: PLOT SCALE:

Lower Rd (Sloat blvd to Santiago) ORIGIN: OPERATIONS

Str-770







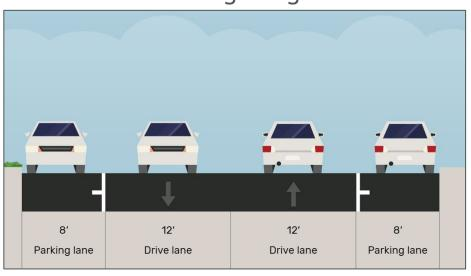
Lower Great Highway (Lincoln to Irving)



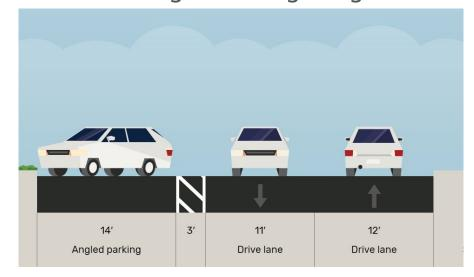
Lower Great Highway between Lincoln & Kirkham Parking Summary

	Existing (parallel both sides)	45° Angle (west side only)	Change
Spaces	150	130	-20

Existing Design



45° Angled Parking Design



Notes:

- Parking counts do not include modifications on La Playa associated with the N Judah Terminal Improvement Project
- Because parallel parking stalls are not currently marked, existing parking count is estimated based on typical vehicle spacing.

Lower Great Highway Lincoln to Irving Parking Details

	Existing	45° Angled	Change
East Side	13	0	-13
West Side	29	46	+17
Total	42	46	+4



Lower Great Highway Irving to Judah* Parking Details

	Existing	45° Angle	Change
East Side	27	0	-27
West Side	32	47	+15
Total	59	47	-12

^{*}Inclusive of stem of Judah intersection



Proposed angled blue zone

Lower Great Highway Judah to Kirkham Parking Details

	Existing	45° Angle	Change
East Side	25	0	-25
West Side	24	37	+13
Total	49	37	-12



Proposed parallel blue zone



Geographic Extent: GREAT HWY from KIRKHAM ST/LA PLAYA to LINCOLN WAY (2.81 miles/14853.44 feet)

Spatial Intersect: No Restriction (SFMTA 20ft/150ft Buffer)

Data Range: 04/01/2018 to 03/31/2023

Pull Date: 9/5/2023

Geographic Extent



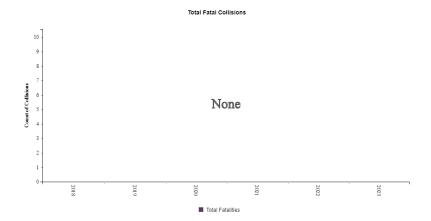
Geographic Extent: GREAT HWY from KIRKHAM ST/LA PLAYA to LINCOLN WAY (2.81 miles/14853.44 feet)

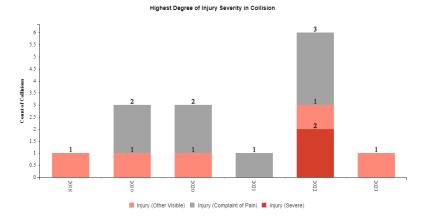
Spatial Intersect: No Restriction (SFMTA 20ft/150ft Buffer)

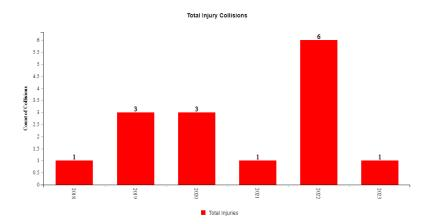
Data Range: 04/01/2018 to 03/31/2023

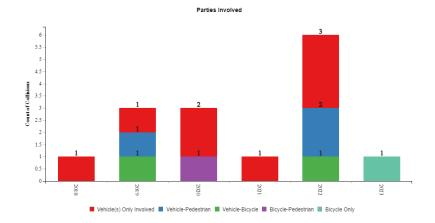
Pull Date: 9/5/2023

Graphs and Trends







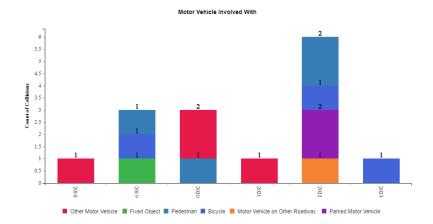


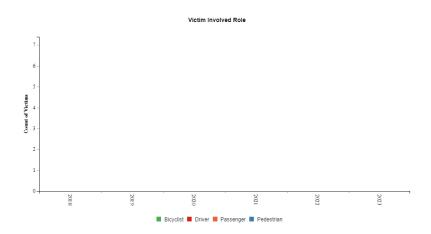
Geographic Extent: GREAT HWY from KIRKHAM ST/LA PLAYA to LINCOLN WAY (2.81 miles/14853.44 feet)

Spatial Intersect: No Restriction (SFMTA 20ft/150ft Buffer)

Data Range: 04/01/2018 to 03/31/2023

Pull Date: 9/5/2023







Geographic Extent: GREAT HWY from KIRKHAM ST/LA PLAYA to LINCOLN WAY (2.81 miles/14853.44 feet)

Spatial Intersect: No Restriction (SFMTA 20ft/150ft Buffer)

Data Range: 04/01/2018 to 03/31/2023

Pull Date: 9/5/2023

Collision/Party/Victim Table Showing 1 to 15 of 15 entries

Count of Fatal Collisions: 0

Count of Non-Fatal Injury Collisions: 15

Total Count of Fatal/Non-Fatal Injury Collisions: 15

Case ID	Collision Date	Collision Time	Day of Week	Primary Road	Secondary Road	Distance	Direction	Party 1 Type	Party 1 Direction of Travel	Party 1 Movement Preceeding Crash	Party 2 Type	Party 2 Direction of Travel	Party 2 Movement Preceeding Crash	Vehicle Code Violation	Highest Degree of Injury	Type of Collision	Motor Vehicle Involved With	Hit and Run	Road Surface	Road Condition	Lighting
230017285	01/08/2023	14:56	Sunday	GREAT HWY	LINCOLN WAY	16	South	Bicyclist	South	Proceeding Straight	Bicyclist	North	Making Left Turn	CVC Unknown	Injury (Other Visible)	Head-On	Bicycle	No	Dry	No Unusual Condition/ Not Stated	Daylight
220833427	12/05/2022	02:39	Monday	GREAT HWY	IRVING ST	189	North	Driver	South	Proceeding Straight	Parked Vehicle	South	Parked	CVC 22107	Injury (Complaint of Pain)	Sideswipe	Parked Motor Vehicle	No	Wet	No Unusual Condition/ Not Stated	Dark - Street Lights
220667141	09/29/2022	12:40	Thursday	GREAT HWY	JUDAH ST	342	North	Driver	North	Proceeding Straight	Parked Vehicle	North	Parked	CVC 23152(a)	Injury (Other Visible)	Rear End	Parked Motor Vehicle	No	Dry	No Unusual Condition/ Not Stated	Daylight
220625387	09/13/2022	17:26	Tuesday	LA PLAYA	JUDAH ST	0	Not Stated	Bicyclist	West	Proceeding Straight	Driver	South	Proceeding Straight	CVC 21804(a)	Injury (Severe)	Broadside	Bicycle	No	Dry	No Unusual Condition/ Not Stated	Daylight
220572471	08/25/2022	00:50	Thursday	GREAT HWY	JUDAH ST	0	Not Stated	Driver	South	Proceeding Straight	Pedestrian	East	Proceeding Straight	CVC 22350	Injury (Complaint of Pain)	Vehicle/ Pedestrian	Pedestrian	Felony	Wet	No Unusual Condition/ Not Stated	Dark - Street Lights
220549232	08/16/2022	10:16	Tuesday	GREAT HWY	JUDAH ST	6	North	Driver	South	Slowing/ Stopping	Driver	South	Slowing/ Stopping	CVC 21703	Injury (Complaint of Pain)	Sideswipe	Motor Vehicle on Other Roadway	No	Dry	Other/Not Stated	Daylight
220076003	02/03/2022	13:07	Thursday	GREAT HWY	LINCOLN	25	South	Driver	North	Proceeding Straight	Pedestrian	North	Other	CVC 22350	Injury (Severe)	Vehicle/ Pedestrian	Pedestrian	Felony	Dry	No Unusual Condition/ Not Stated	Daylight
210761838	11/18/2021	18:05	Thursday	LINCOLN WAY	GREAT HWY	0	Not Stated	Driver	South	Making Right Turn	Driver	East	Proceeding Straight	CVC 22101(d)	Injury (Complaint of Pain)	Broadside	Other Motor Vehicle	No	Dry	No Unusual Condition/ Not Stated	Dark - Street Lights
200717368	11/27/2020	20:18	Friday	LA PLAYA	JUDAH ST	30	South	Driver	South	Proceeding Straight	Driver	South	Proceeding Straight	CVC 21703	Injury (Complaint of Pain)	Rear End	Other Motor Vehicle	No	Dry	No Unusual Condition/ Not Stated	Dark - Street Lights
200494732	08/14/2020	14:00	Friday	GREAT HWY	KIRKHAM ST	0	Not Stated	Driver	North	Entering Traffic	Driver	North	Proceeding Straight	CVC 21804(a)	Injury (Complaint of Pain)	Sideswipe	Other Motor Vehicle	No	Dry	No Unusual Condition/ Not Stated	Daylight
200304595	05/19/2020	12:00	Tuesday	GREAT HWY	LINCOLN WAY	315	South	Bicyclist	North	Proceeding Straight	Pedestrian	North	Not Stated	CVC 20001(a)	Injury (Other Visible)	Other	Pedestrian	Felony	Dry	No Unusual Condition/ Not Stated	Daylight
190981722	12/31/2019	14:05	Tuesday	GREAT HWY	LINCOLN WAY	0	Not Stated	Bicyclist	South	Entering Traffic	Driver	South	Proceeding Straight	CVC 22107	Injury (Complaint of Pain)	Sideswipe	Bicycle	No	Dry	No Unusual Condition/ Not Stated	Daylight

Geographic Extent: GREAT HWY from KIRKHAM ST/LA PLAYA to LINCOLN WAY (2.81 miles/14853.44 feet)

Spatial Intersect: No Restriction (SFMTA 20ft/150ft Buffer) Data Range: 04/01/2018 to 03/31/2023

Pull Date: 9/5/2023

Case ID	Collision Date	Collision Time	Day of Week	Primary Road	Secondary Road	Distance	Direction	Party 1 Type	Party 1 Direction of Travel	Party 1 Movement Preceeding Crash	Party 2 Type	Party 2 Direction of Travel	Party 2 Movement Preceeding Crash	Vehicle Code Violation	Highest Degree of Injury	Type of Collision	Motor Vehicle Involved With	Hit and Run	Road Surface	Road Condition	Lighting
190673775	09/09/2019	19:49	Monday	GREAT HWY	LINCOLN WAY	1322	East	Pedestrian	East	Proceeding Straight	Driver	North	Slowing/ Stopping	CVC 21456(c)	Injury (Other Visible)	Vehicle/ Pedestrian	Pedestrian	No	Dry	Loose Material on Roadway/ Not Stated	Dark - Street Lights
190019828	01/08/2019	23:28	Tuesday	GREAT HWY	LINCOLN WAY	0	Not Stated	Driver	South	Proceeding Straight				CVC Other than driver	Injury (Complaint of Pain)	Other	Fixed Object	No	Wet	Obstruction on Roadway/ Not Stated	Dark - Street Lights
180278664	04/15/2018	12:20	Sunday	GREAT HWY	KIRKHAM ST	0	Not Stated	Driver	South	Proceeding Straight	Driver	South	Stopped In Road	CVC 23152(g)	Injury (Other Visible)	Rear End	Other Motor Vehicle	Felony	Dry	No Unusual Condition/ Not Stated	Daylight

Geographic Extent: GREAT HWY from KIRKHAM ST/LA PLAYA to LINCOLN WAY (2.81 miles/14853.44 feet)

Spatial Intersect: No Restriction (SFMTA 20ft/150ft Buffer)

Data Range: 04/01/2018 to 03/31/2023

Pull Date: 9/5/2023

Metadata Information

Collision Filters

Database Source: TransBASESF.org Database Pull Date: 9/5/2023 Collision Level: Injury Collisions Boundary: GREAT HWY from KIRKHAM ST/ LA PLAYA to LINCOLN WAY (2.81 miles/14853.44 feet) Collision Dates: 04/01/2018 to 03/31/2023 Collision Month Filter(s): No Restrictions Collision Distance: Any Distance Collision Severity Filter(s): No Restrictions Primary Collision Factor Filter(s): No Restrictions Collision Type Filter(s): No Restrictions Intersection/Midblock: No Restriction (SFMTA 20ft/150ft Buffer)

Party Filters

Party Involved Type: No Restrictions Party Involved Gender: No Restrictions Party Involved at Fault: No Restrictions Party Involved Age: No Restriction Party Involved Sobriety: No Restrictions Party Involved Condition: No Restrictions Party Involved Direction of Travel: No Restrictions Party Involved Safety Equipment 1: No Restrictions Party Involved Safety Equipment 2: No Restrictions Party Involved Insurance: No Restrictions Party Involved Other Associated Factors: No Restrictions

Party Involved Movement Preceding Collision: No Restrictions Party Involved Vehicle Type: No Restrictions Party Involved Race: No Restrictions Party Involved Special Info: No Restrictions Party Involved Autonomous Vehicle: No Restrictions

Victim Filters

Victim Involved Role: No Restrictions Victim Involved Degree of Injury: No Restrictions Victim Involved Age: No Restriction Victim Involved Seating Position: No Restrictions Victim Involved Safety Equipment: No Restrictions Victim Involved Ejected: No Restrictions

Environmental Filters

Neaest Traffic Control: No Restriction Intersecting Speed Limit: No Restriction Intersecting Network: No Restriction Intersecting Street Class: No Restriction Weather Description: No Restrictions Lighting Description: No Restrictions