
SFMTA - TASC SUMMARY SHEET

PreStaff_Date: 2/13/2024	Public Hearing	Consent	No objections:			
Requested_by: SFMTA	Public Hearing	Regular	Item Held:			
Handled: Laura Stonehill (646-4320)	Informational / (Other	Other:			
Section Head: M. Sallaberry M.S.	PH - Regular					
Location: 15th Avenue at Portola	Drive					
Subject: Bike Share Station						
PROPOSAL / REQUEST: ESTABLISH – NO STOPPING EXCEPT BICYCLES ESTABLISH – BIKE SHARE STATION 15th Avenue, north side, from 5 feet to 67 feet west of Portola Drive (62-foot bike share station) (Supervisor District 7)						
Proposing a Bay Wheels bike share station in the parking lane on the north side of 15th Avenue, west of Portola, adjacent to a dental office.						
Laura Stonehill, laura.stonehill@sfmta.co	om					
BACKGROUND INFORMATION / COMMENTS Stations with bicycles are 6 feet long and 4 feet tall with a kiosk 7.8 feet tall and map panel at the western end of the station. Stations are solar powered via a panel system that extends vertically from the kiosk. No excavation is necessary. - no bike facilities on 15th Ave, sharrows on Portola - no Muni on the north side of 15th Ave, 57-Park Merced on south side of 15th Ave - 23 dock station						
HEARING NOTIFICATION AND PR	OCESSING NOTES:		IMENTAL CLEARANCE BY:			
CHECK IF PREPARING SEPARATE	COMTA DOADD OAL		Attached Pending			





M/C = MOTORCYCLE

R/C = EXISTING RED CURB


B/C = EXISTING BLUE CURB

Y/C = EXISTING YELLOW CURB
G/C = EXISTING GREEN CURB
W/C = EXISTING WHITE CURB

GIVEN DIMENSIONS TAKE PRECEDENCE **OVER SCALED MEASUREMENTS**



VICINITY MAP



REVISIONS NO. DATE DESCRIPTION

185 Berry Street San Francisco, CA 94107

DRAWN BY: CBC DESIGNED BY: CBC CHECKED BY: CBC DATE: 3/1/2024 PROJECT NO:

baywheels

STATION TYPE: Standard On-Stre STATION ID: SF-V10 PLATES: 6 DOCKS: 23

KIOSKS:

Station Site & Plan

SF-V10

15th Avenue at Portola Drive

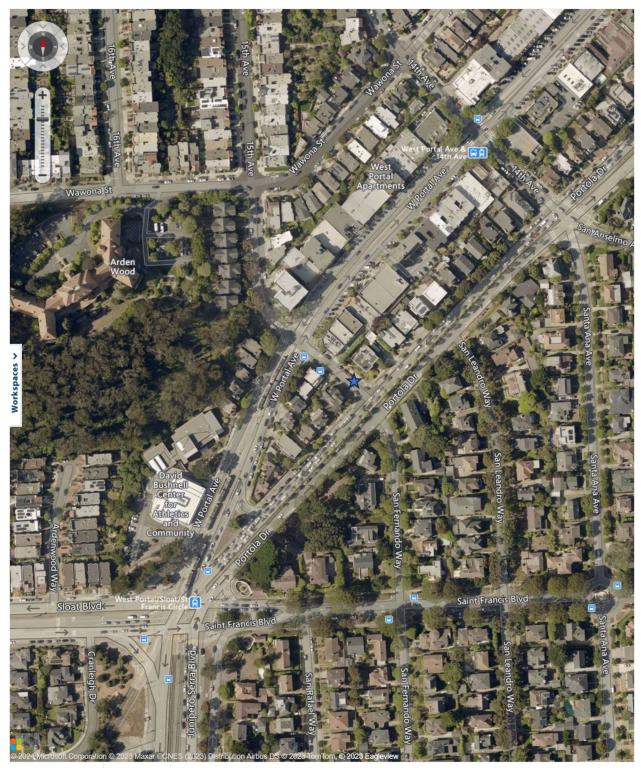
Proposed bike share station on the north side of 15th Avenue, from 5 feet to 67 feet west of Portola Drive



Proposed bike share station footprint- north side of 15th Ave, west of Portola

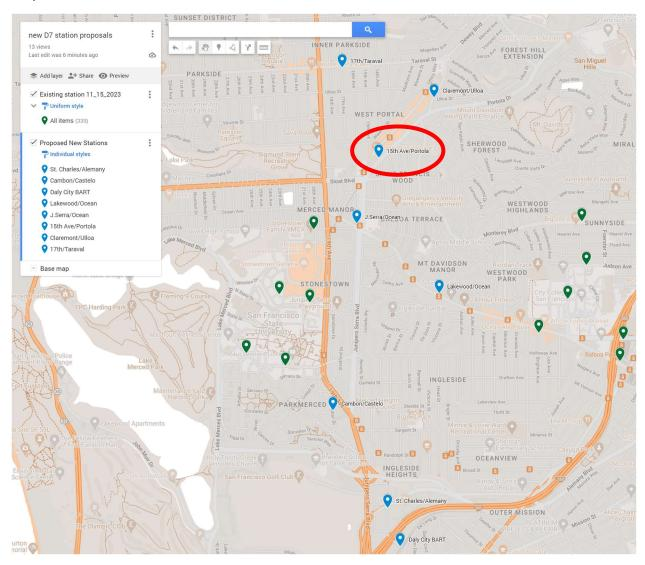


map: Auto (Ortho) - Dates: Latest - < image 1 of 7 > 08/28/2023

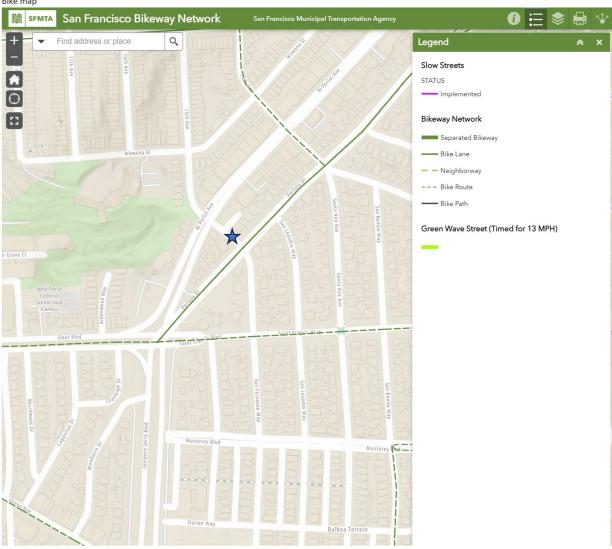


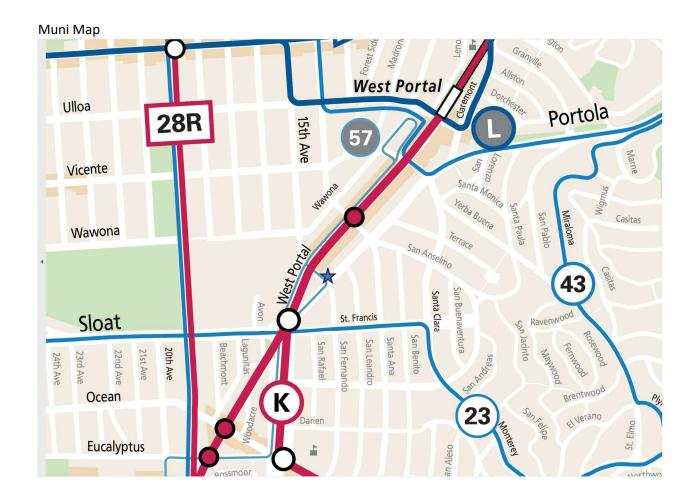
Existing bike share stations in Green

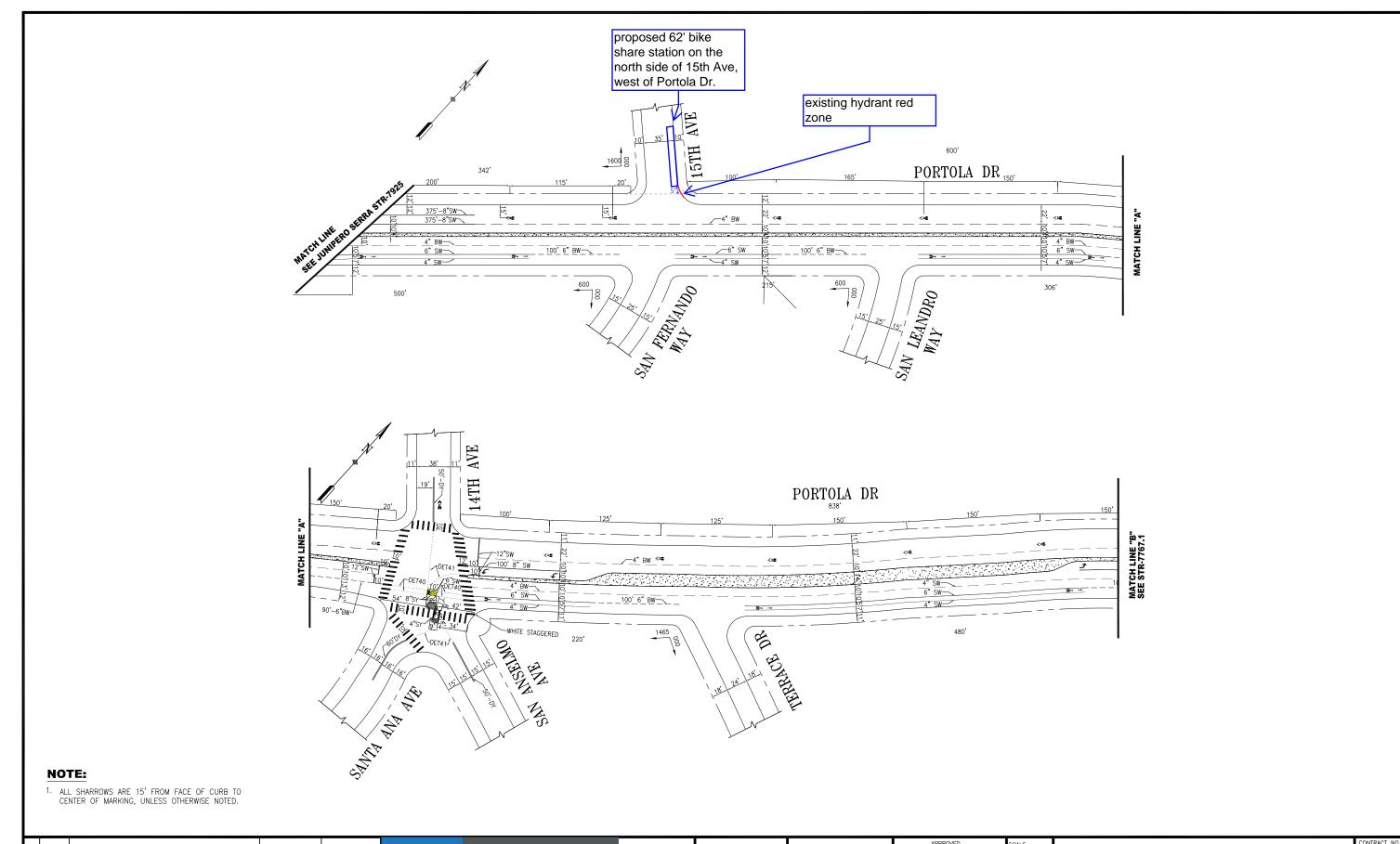
Proposed bike share stations in Blue



Bike map







				RO COUNTY	SUPERCEDES 4.6	APPROVED	SCALE:		CONTRACT NO.
4 02/11/19 ISLAND AT SANTA ANA/SAN ANSELMO. FIELD: SHARROW@14TH	P. LOUIE	D. R. CURTIS			STR-2814 Rev 16	BRIDGET SMITH 02/05/09	1"=50'	TRAFFIC STRIPING	DRAWING NO.
3 07/24/17 TWO CONTINENTAL X-WALKS AT RT FROM PORTOLA TO WEST PORTAL	C. WONG	B. TANNER		CENATA SAN	DRAWN: DATE:	SENIOR ENGINEER DATE:	1 -00		STR-7767
2 12/30/14 ADD MATCHLINE AT SAINT FRANCIS CIRCLE	D. YEUNG	B. WOO	1112111		J. SHAHAMIRI 12/30/07		SHEET/SHEETS:		FILE NO.
NO. DATE DESCRIPTION	P. LOUIE BY	D. R. CORTIS		7755 - 0.075	CHECKED: DATE:	JACK L. FLECK 02/05/09	oneery oneero.	PORTOLA DRIVE	
TABLE OF REVISIONS CHECK WITH TRACING TO SEE IF YOU HAVE LATEST REVISION		•		1 1 1 1 1 1 1 1 1 1 1 1 1 1 1 1 1 1 1	D. R. CURTIS 1/29/09	OUTY TRAFFIC ENGINEER DATE.		SLOAT BOULEVARD TO TERRACE DRIVE	REV. NO.

FILE NAME: POFTG DATF:

EXTERNAL REFERENCES: FONTS USED:

SCALE FACTOR: PLOT SCALE:



SAN FRANCISCO PLANNING DEPARTMENT

POSTED

Notice of Exemption

Suite 400 San Francisco, CA 94103-2479

Approval Date:

December 18, 2015

Case No.:

2015-005492ENV, SFMTA Bay Area Bicycle Share Project

Project Title:

Citywide in San Francisco, primarily within the

public right-of-way

Zoning: Block/Lot:

Not applicable, primarily in the public right of way Not applicable, primarily in the public right of way

Lot Size:

Not applicable, primarily in the public right of way

Lead Agency:

San Francisco Planning Department

Project Sponsor:

Heath Maddox, San Francisco Municipal Transportation Agency

415-701-4789

heath.maddox@sfmta.com

Staff Contact:

Debra Dwyer

415-575-9031 debra.dwyer@sfgov.org

To:

County Clerk, City and County of San Francisco

City Hall Room 168

1 Dr. Carlton B. Goodlett Place San Francisco, CA 94102

1650 Mission St.

Reception:

415.558.6378

415.558.6409

Planning Information:

415.558.6377

2015-060

Pursuant to the California Environmental Quality Act (CEQA), the Guidelines of the Secretary for Resources, and San Francisco requirements, this Notice of Exemption is transmitted to you for filing. At the end of the posting period, please return this Notice to the Staff Contact with a notation of the period it was posted.

Attached fee:

\$60 filing fee

PROJECT DESCRIPTION:

The San Francisco Municipal Transportation Agency (SFMTA) proposes to implement a city-wide bicycle sharing system in San Francisco as part of the regional Bay Area Bicycle Share (BABS) system described in detail below. The current regional bicycle share system in San Francisco is a pilot project managed by the Bay Area Air Quality Management District (BAAQMD). The regional BABS system will transfer to the Metropolitan Transportation Commission (MTC) for program oversight at the end of 2015. As part of a BABS pilot project initiated on August 29, 2013, the system operator installed approximately 35 bicycle share stations with input from the SFMTA, comprising 350 bicycles within the public right-of-way, located generally in the northeast section of the City. The proposed project would maintain and upgrade the existing 35 pilot bicycle share stations, and expand the BABS system within San Francisco to comprise a total of approximately 450 stations and 4,500 bicycles across the City and County of San Francisco (San Francisco).

DETERMINATION:

The City and County of San Francisco decided to carry out or approve the project on December 18, 2015. The San Francisco Board of Supervisors (BOS) approved a coordination agreement with the Metropolitan Transportation Commission (MTC), other local partners in the East and South Bay, and the bicycle share operator to carry out the Bay Area Bicycle Share Program, which would be overseen in San Francisco by the San Francisco Municipal Transportation Agency (SFMTA) on December 8, 2015. The agreement was provided to Mayor Lee for his signature and becomes effective upon signing or when ten days have passed. A copy of documents related to this action may be examined at the San Francisco Board of Supervisors, City Hall, 1 Carlton B. Goodlett Place Room 244, San Francisco, CA, 94102 in File Number 151144.

1.	An Exemption from Environmental Review has been prepared pursuant to the CEQA under:	provisions	of
	Ministerial (Sec. 21080(b)(1); 15268)	•	
	Declared Emergency (Sec. 21080(b)(3); 15269(a))		
	Emergency Project (Sec. 21080(b)(4); 15269(b)(c))		
	X Categorical Exemption, Class 3, Section 15303		
	Statutory Exemption, State code number:		
	Community Plan Exemption (Sec. 21083.3; 15183)		

2. This project in its approved form has been determined to be exempt from environmental review because it would result in the installation of up to 450 bicycle sharing stations throughout San Francisco, primarily within the public right-of-way and on some parcels. The proposed individual stations are portable, modular, and would be solar and battery powered, and would thus not involve excavation or utility connections. The bicycle sharing station equipment is small in scale and massing relative to surrounding buildings or sites. Bicycle facilities and infrastructure are common sights within the urban environment. There would be no potential for significant environmental impacts at either a project or cumulative level. Therefore, the proposed project would be exempt from environmental review under Class 3.

John Rahaim Planning Director

By Sarah B. Jones

Environmental Review Officer

December 22, 2015

cc: Heath Maddox, SFMTA Interested parties