
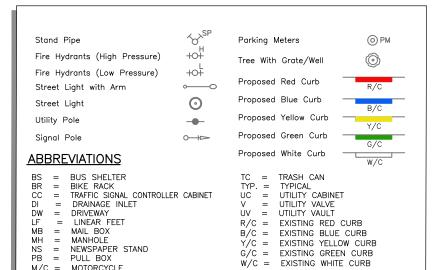
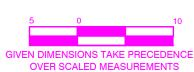
SFMTA - TASC SUMMARY SHEET

PreStaff_Date: 2/13/2024	Public Hearing	Consent	No objections:					
Requested_by: SFMTA	∇ Public Hearing I	Regular	Item Held:					
Handled: Laura Stonehill (646-4320)	Informational / (Other	Other:					
Section Head: M. Sallaberry	PH - Regular							
Location: St. Charles Avenue at A	lemany Boulevard							
Subject: Bike Share Station								
PROPOSAL / REQUEST: ESTABLISH – NO STOPPING EXCEPT BICYCLES ESTABLISH – BIKE SHARE STATION St. Charles Avenue, east side, from 35 feet to 70 feet south of Alemany Boulevard (35-foot bike share station) (Supervisor District 7)								
Proposing a Bay Wheels bike share station in the parking lane on the east side of St. Charles Ave, south of Alemany, adjacent to an apartment building and shopping center.								
Laura Stonehill, laura.stonehill@sfmta.co	om							
BACKGROUND INFORMATION / COMMENTS Stations with bicycles are 6 feet long and 4 feet tall with a kiosk 7.8 feet tall and map panel at the southern end of the station. Stations are solar powered via a panel system that extends vertically from the kiosk. No excavation is necessary. - Sharrows on St. Charles - no Muni - 13 dock station HEARING NOTIFICATION AND PROCESSING NOTES: ENVIRONMENTAL CLEARANCE BY:								
HEARING NOTIFICATION AND PR	OCESSING NOTES:		MENTAL CLEARANCE BY: √A					
CHECK IE PREPARING SEPARATE	SEMTA BOARD CAL	ENDAR IT	EM EOR PROPOSAL:					

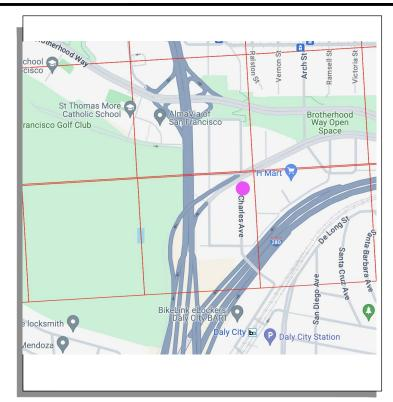


NOT TO SCALE

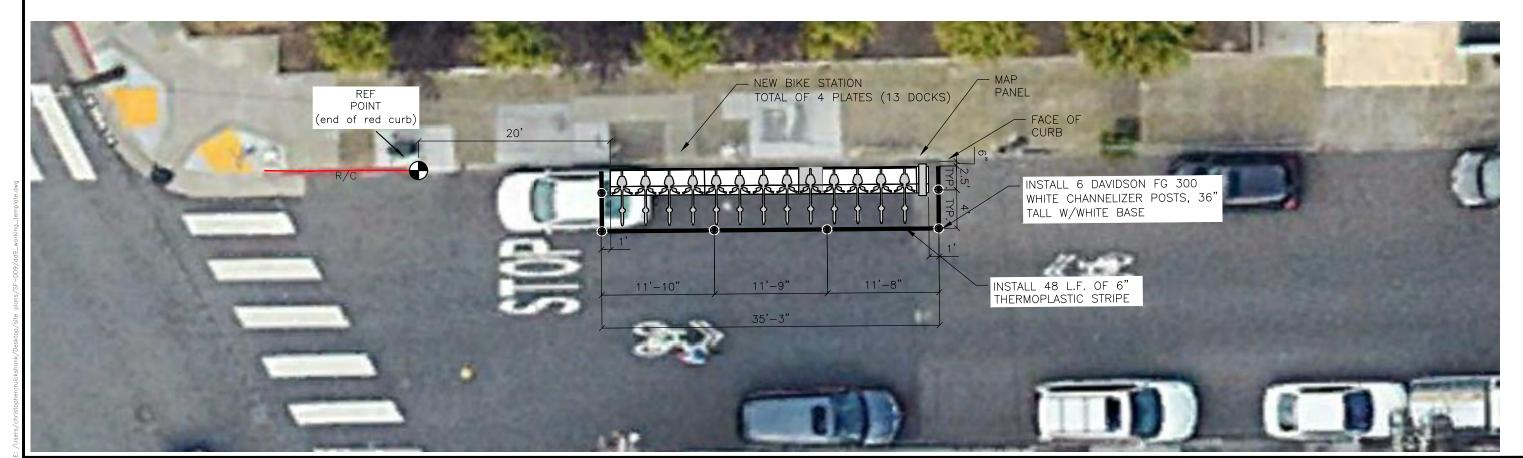




M/C = MOTORCYCLE



VICINITY MAP



REVISIONS NO. DATE DESCRIPTION

= PLAN REFERENCE POINT

DRAWN BY: CBC DESIGNED BY: CBC CHECKED BY: CBC DATE: 2/28/2024 185 Berry Street San Francisco, CA 94107 PROJECT NO:

baywheels

STATION TYPE:M STATION ID: SF-DD9 PLATES: 4 DOCKS: 13

KIOSKS:

Station Site & Plan SF-DD9

St. Charles Ave at Alemany Blvd

Proposed Bike Share Station on St. Charles Ave at Alemany Blvd





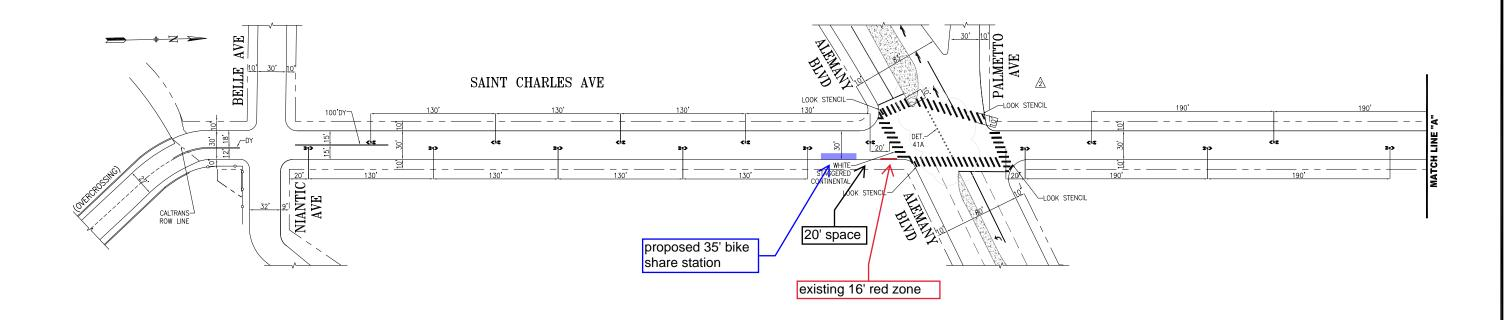
Proposed Bike Share Station on St. Charles Ave at Alemany Blvd

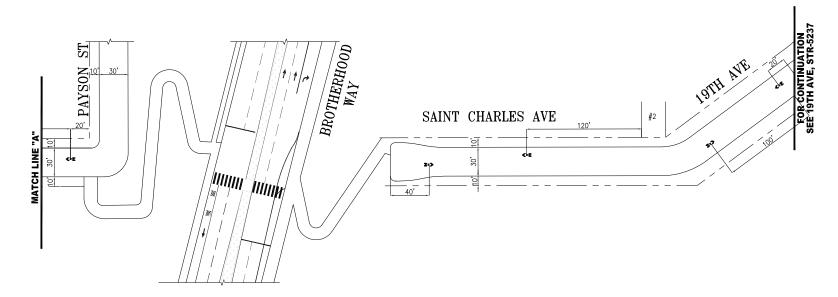




NOTE:

1. ALL SHARED USE LANE MARKINGS SHALL BE 12' FROM CURB FACE TO CENTER OF MARKING UNLESS OTHERWISE NOTED





							_				APPROVED	SCALE:		CONTRACT NO.	1
\mathbf{H}							COUNTY				MIKE SALLABERRY 10/23/15	1" = 50'	TRAFFIC STRIPING	DRAWING NO.	┨
2		ADDED DETAIL 41A AT ALEMANY	J.TOM	E.TSUI		CENATA			DRAWN:	DATE:	SENIOR ENGINEER DATE:	- 30		STR-8122	ı
/1\ 1	11/18/19	ADDED "LOOK" STENCIL AT ALEMANY	A.LAM	B.WOO			MAN (2)	SUPERCEDES STR-8038, REV 0	D.MENDOZA	07/07/15				FILE NO	1
A	11/17/15	ADDED SHARROWS FROM BELLE AVE TO 19TH AVE	J.H.CHIMENTO	G.DeLEON			3 3 4 3 3	STR-8038, REV 0	D.MILINDOZA	01/01/13		SHEET/SHEETS:		1.122 1.01	•
NO.	DATE	DESCRIPTION	BY	APP		\8\\\\\\\\\\\\\\\\\\\\\\\\\\\\\\\\\\\\			CHECKED:	DATE:	RICARDO OLEA 10/23/15		SAINT CHARLES AVENUE		4
	CHEC	TABLE OF REVISIONS K WITH TRACING TO SEE IF YOU HAVE LATEST REVISION				13	48 · 0050		G.De LEON	10/09/15	CITY TRAFFIC ENGINEER DATE:		BELLE AVENUE TO 19TH AVENUE	REV. NO.	

EXTERNAL REFERENCES: XRE FONTS USED: FONTS

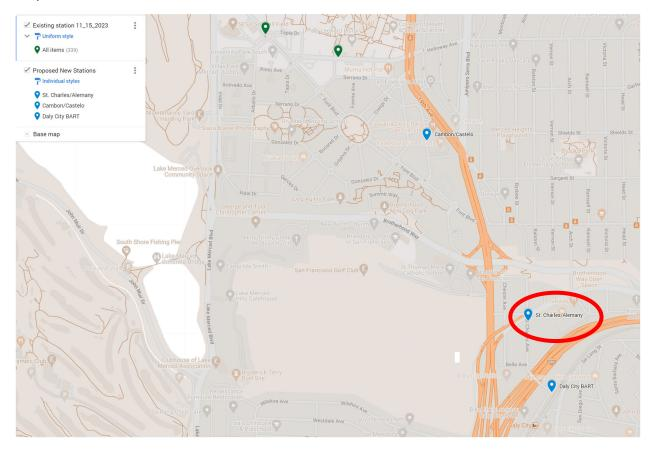
SCALE FACTOR: XX PLOT SCALE: 1=1

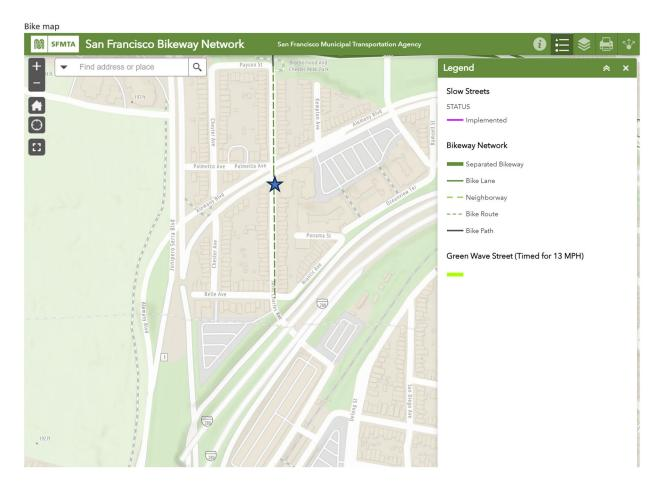
della: SECTION

.E. NAME: TE:

Existing bike share stations in Green

Proposed bike share stations stations in Blue





Muni Map





SAN FRANCISCO PLANNING DEPARTMENT

DEC 2 2 2015
POSTED TO

Notice of Exemption

1650 Mission St. Suite 400 San Francisco, CA 94103-2479

Approval Date: I

December 18, 2015

Reception:

Case No.:
Project Title:

2015-005492ENV, SFMTA Bay Area Bicycle Share Project Citywide in San Francisco, primarily within the

415.558.6378

public right-of-way

Fax:

Zoning:

Not applicable, primarily in the public right of way

415.558.6409

Block/Lot: Lot Size: Not applicable, primarily in the public right of way Not applicable, primarily in the public right of way Planning Information:

Lead Agency:

San Francisco Planning Department

Information: 415.558.6377

Project Sponsor:

Heath Maddox, San Francisco Municipal Transportation Agency

415-701-4789

heath.maddox@sfmta.com

Staff Contact: Debra I

Debra Dwyer

415-575-9031

debra.dwyer@sfgov.org

ENDORSED

AN FRANCISCO County Clerk

To:

County Clerk, City and County of San Francisco

City Hall Room 168

1 Dr. Carlton B. Goodlett Place San Francisco, CA 94102 by: Fanny Wòng

Deputy County Clerk

Pursuant to the California Environmental Quality Act (CEQA), the Guidelines of the Secretary for Resources, and San Francisco requirements, this Notice of Exemption is transmitted to you for filing. At the end of the posting period, please return this Notice to the Staff Contact with a notation of the period it was posted.

Attached fee:

\$60 filing fee

PROJECT DESCRIPTION:

The San Francisco Municipal Transportation Agency (SFMTA) proposes to implement a city-wide bicycle sharing system in San Francisco as part of the regional Bay Area Bicycle Share (BABS) system described in detail below. The current regional bicycle share system in San Francisco is a pilot project managed by the Bay Area Air Quality Management District (BAAQMD). The regional BABS system will transfer to the Metropolitan Transportation Commission (MTC) for program oversight at the end of 2015. As part of a BABS pilot project initiated on August 29, 2013, the system operator installed approximately 35 bicycle share stations with input from the SFMTA, comprising 350 bicycles within the public right-of-way, located generally in the northeast section of the City. The proposed project would maintain and upgrade the existing 35 pilot bicycle share stations, and expand the BABS system within San Francisco to comprise a total of approximately 450 stations and 4,500 bicycles across the City and County of San Francisco (San Francisco).

DETERMINATION:

The City and County of San Francisco decided to carry out or approve the project on December 18, 2015. The San Francisco Board of Supervisors (BOS) approved a coordination agreement with the Metropolitan Transportation Commission (MTC), other local partners in the East and South Bay, and the bicycle share operator to carry out the Bay Area Bicycle Share Program, which would be overseen in San Francisco by the San Francisco Municipal Transportation Agency (SFMTA) on December 8, 2015. The agreement was provided to Mayor Lee for his signature and becomes effective upon signing or when ten days have passed. A copy of documents related to this action may be examined at the San Francisco Board of Supervisors, City Hall, 1 Carlton B. Goodlett Place Room 244, San Francisco, CA, 94102 in File Number 151144.

1.	An Exemption from Environmental Review has been prepared pursuant to the CEQA under:	provisions	of
	Ministerial (Sec. 21080(b)(1); 15268)	•	
	Declared Emergency (Sec. 21080(b)(3); 15269(a))		
	Emergency Project (Sec. 21080(b)(4); 15269(b)(c))		
	X Categorical Exemption, Class 3, Section 15303		
	Statutory Exemption, State code number:		
	Community Plan Exemption (Sec. 21083.3; 15183)		

2. This project in its approved form has been determined to be exempt from environmental review because it would result in the installation of up to 450 bicycle sharing stations throughout San Francisco, primarily within the public right-of-way and on some parcels. The proposed individual stations are portable, modular, and would be solar and battery powered, and would thus not involve excavation or utility connections. The bicycle sharing station equipment is small in scale and massing relative to surrounding buildings or sites. Bicycle facilities and infrastructure are common sights within the urban environment. There would be no potential for significant environmental impacts at either a project or cumulative level. Therefore, the proposed project would be exempt from environmental review under Class 3.

John Rahaim Planning Director

By Sarah B. Jones

Environmental Review Officer

December 22, 2015

cc: Heath Maddox, SFMTA Interested parties