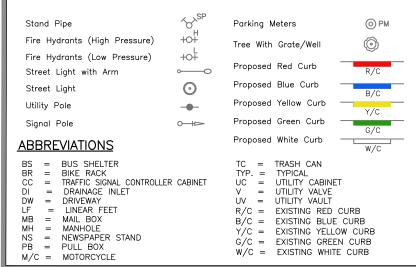
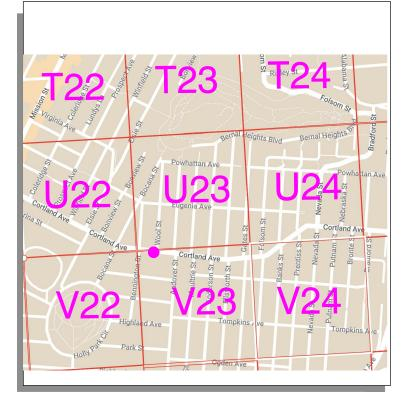
SFMTA - TASC SUMMARY SHEET

PreStaff_Date: 3/5/2024	Public Hearing	Consent	No objections:							
Requested_by: SFMTA	X Public Hearing I	Regular	Item Held:							
Handled: Laura Stonehill (646-4320)	Informational / (Other	Other:							
Section Head: M. Sallaberry MS	PH - Regular									
Location: Cortland Avenue at Wo	Location: Cortland Avenue at Wool Street									
Subject: Bike Share Station										
PROPOSAL / REQUEST: ESTABLISH – NO STOPPING, EXCEPTESTABLISH – BIKE SHARE STATION Cortland Avenue, south side, from 10 ferstation with red zone) ESTABLISH - YELLOW METERED COMMONDAY THROUGH SATURDAY Cortland Avenue south side, from 70 fee	et to 70 feet west of the c	ONE, 30-MIN	NUTE TIME LIMIT, 8 AM TO 6 PM,							
(Supervisor District 9)										
Proposal to install a Bay Wheels bike share station and commercial loading in the parking lane on Cortland at Wool, adjacent to 400-422 Cortland, including the New Wheel bike store.										
Laura Stonehill, laura.stonehill@sfmta.co	om									
BACKGROUND INFORMATION / COMMENTS Stations with bicycles are 6 feet long and 4 feet tall with a kiosk 7.8 feet tall and map panel at the western end of the station. Stations are solar powered via a panel system that extends vertically from the kiosk. No excavation is necessary. - no bike facilities - Muni 24-Divisadero Grid V23 21-dock station										
HEARING NOTIFICATION AND PR	OCESSING NOTES:		IMENTAL CLEARANCE BY: 「A ☑ Attached ☐ Pending							
CHECK IF PREPARING SEPARATE	SFMTA BOARD CAL	ENDAR IT	EM FOR PROPOSAL:							

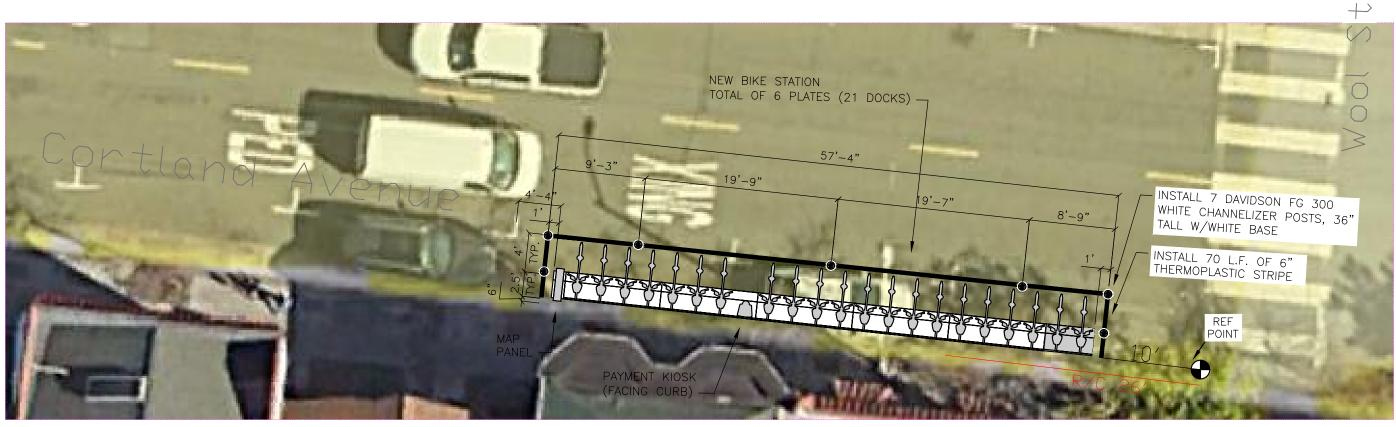






VICINITY MAP NOT TO SCALE

GIVEN DIMENSIONS TAKE PRECEDENCE OVER SCALED MEASUREMENTS



REVISIONS NO. DATE DESCRIPTION

= PLAN REFERENCE POINT

185 Berry Street San Francisco, CA 94107

DRAWN BY: CBC DESIGNED BY: CBC CHECKED BY: CBC DATE: 1/8/2024 PROJECT NO:

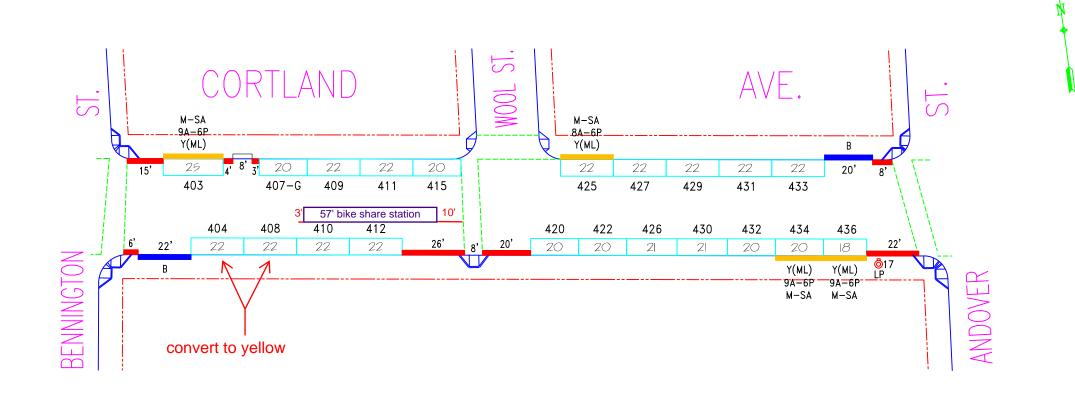


STATION TYPE:Standard On-Street	
STATION ID: SF-V23	
PLATES: 6	
DOCKS: 21	
KIUSKS: 1	

Station Site & Plan


SF-V23

Cortland Avenue at Wool Street




NO. 1	Establ		ION DES zone,N)N 2 & 435	BY 5 JB	DATE 5/21/14	DIR/RES 14-063	3 4		lish Red zone, MOS#414 -S/S Z,MOS#401,Est.ML#403 & G#40				8/15/16 4/19/18	3 15-1 3 590		SAN FRANCISCO MUNICIPAL TRANSPORTATION AGENCY CITY AND COUNTY OF SAN FRANCISCO	
2	Establ	ish Red	zone,	MOS#41	18-S/S	JB	9/4/15												PARKING METER SPACES
and couplings	TOW-AWAY METER CT. GENERAL						LOADING METEREI					ERED	SPACES				CORTLAND AVE. (COR, 365)		
SIDE	АМ	PM	SS	MS	GMP	MC	TIMES	DAYS	ML	MTL	6-W	15 MIN 3	O MIN	1 HR	2 HR	10 HR		TOTAL	(400) BLOCK Meters # 365-04XXY AREA
ODD			10		8		9A-6P	M-SA	2				2		8			10	BENNINGTON ST. TO ANDOVER ST. 3
EVEN			11		9		9A-6P	M-SA	2				2		9			11	SCALE: 1"=40' DATE: 5/21/14 BY: JB

South side of Cortland, west of Wool, proposed bike share station footprint



Aerial, with proposed bike share station footprint



Muni Map



Bike map San Francisco Municipal Transportation Agency M SFMTA San Francisco Bikeway Network Find address or place Q Legend Precita Park Slow Streets STATUS ---- Implemented 100 ft Bikeway Network Separated Bikeway —— Bike Lane - - Neighborway --- Bike Route Bike Path Green Wave Street (Timed for 13 MPH)



SAN FRANCISCO PLANNING DEPARTMENT

S POSTED

Notice of Exemption

1650 Mission St. Suite 400 San Francisco, CA 94103-2479

Approval Date:

December 18, 2015

Reception:

Case No.:

2015-005492ENV, SFMTA Bay Area Bicycle Share Project

415.558.6378

Project Title:

Citywide in San Francisco, primarily within the

public right-of-way

Fax:

Zoning:

Not applicable, primarily in the public right of way

415.558.6409

Block/Lot: Lot Size:

Not applicable, primarily in the public right of way Not applicable, primarily in the public right of way

Planning Information:

Lead Agency:

Staff Contact:

San Francisco Planning Department

415.558.6377

Project Sponsor:

Heath Maddox, San Francisco Municipal Transportation Agency

415-701-4789

heath.maddox@sfmta.com

Debra Dwyer

415-575-9031 debra.dwyer@sfgov.org

ENDORSED

To:

County Clerk, City and County of San Francisco

City Hall Room 168

1 Dr. Carlton B. Goodlett Place San Francisco, CA 94102

Deputy County Clerk

Pursuant to the California Environmental Quality Act (CEQA), the Guidelines of the Secretary for Resources, and San Francisco requirements, this Notice of Exemption is transmitted to you for filing. At the end of the posting period, please return this Notice to the Staff Contact with a notation of the period it was posted.

Attached fee:

\$60 filing fee

PROJECT DESCRIPTION:

The San Francisco Municipal Transportation Agency (SFMTA) proposes to implement a city-wide bicycle sharing system in San Francisco as part of the regional Bay Area Bicycle Share (BABS) system described in detail below. The current regional bicycle share system in San Francisco is a pilot project managed by the Bay Area Air Quality Management District (BAAQMD). The regional BABS system will transfer to the Metropolitan Transportation Commission (MTC) for program oversight at the end of 2015. As part of a BABS pilot project initiated on August 29, 2013, the system operator installed approximately 35 bicycle share stations with input from the SFMTA, comprising 350 bicycles within the public right-of-way, located generally in the northeast section of the City. The proposed project would maintain and upgrade the existing 35 pilot bicycle share stations, and expand the BABS system within San Francisco to comprise a total of approximately 450 stations and 4,500 bicycles across the City and County of San Francisco (San Francisco).

DETERMINATION:

The City and County of San Francisco decided to carry out or approve the project on December 18, 2015. The San Francisco Board of Supervisors (BOS) approved a coordination agreement with the Metropolitan Transportation Commission (MTC), other local partners in the East and South Bay, and the bicycle share operator to carry out the Bay Area Bicycle Share Program, which would be overseen in San Francisco by the San Francisco Municipal Transportation Agency (SFMTA) on December 8, 2015. The agreement was provided to Mayor Lee for his signature and becomes effective upon signing or when ten days have passed. A copy of documents related to this action may be examined at the San Francisco Board of Supervisors, City Hall, 1 Carlton B. Goodlett Place Room 244, San Francisco, CA, 94102 in File Number 151144.

1.	An Exemption from Environmental Review has been prepared pursuant to the CEQA under:	provisions	of
	Ministerial (Sec. 21080(b)(1); 15268)	•	
	Declared Emergency (Sec. 21080(b)(3); 15269(a))		
	Emergency Project (Sec. 21080(b)(4); 15269(b)(c))		
	X Categorical Exemption, Class 3, Section 15303		
	Statutory Exemption, State code number:		
	Community Plan Exemption (Sec. 21083.3; 15183)		

2. This project in its approved form has been determined to be exempt from environmental review because it would result in the installation of up to 450 bicycle sharing stations throughout San Francisco, primarily within the public right-of-way and on some parcels. The proposed individual stations are portable, modular, and would be solar and battery powered, and would thus not involve excavation or utility connections. The bicycle sharing station equipment is small in scale and massing relative to surrounding buildings or sites. Bicycle facilities and infrastructure are common sights within the urban environment. There would be no potential for significant environmental impacts at either a project or cumulative level. Therefore, the proposed project would be exempt from environmental review under Class 3.

John Rahaim Planning Director

By Sarah B. Jones

Environmental Review Officer

December 22, 2015

cc: Heath Maddox, SFMTA

Interested parties