SFMTA - TASC SUMMARY SHEET

			-							
PreStaff_Date: 4/1/2025	Public Hearing C	consent	No objections:							
Requested_by: SFPW-BSM	🔽 Public Hearing R	egular	Item Held:							
Handled: Edward Tang, 646-2064	Informational / O	ther	Other:							
Section Head : BATT	PH - Consent									
Location: Connecticut Street between Cesar Chavez and 26th Street										
Subject: Parallel Parking										
PROPOSAL / REQUEST: RESCIND – PERPENDICULAR PARKING ESTABLISH – PARALLEL PARKING Connecticut Street, west side, from 129 feet to 195 feet south of 26th Street (Supervisor District 10)										
Proposal to convert perpendicular parking to parallel parking due to sidewalk construction at 1920 Cesar Chavez.										
Edward Tang, edward.tang@sfmta.com										
 BACKGROUND INFORMATION / COMMENTS As part of the 1920 Cesar Chavez Street project, the asphalt pedestrian path on Connecticut Street between Cesar Chavez and 26th Street was improved to a concrete sidewalk with widths ranging from 10 to 20 feet. Prior to sidewalk construction, vehicles were informally parking at 90 degrees on top of the asphalt. The proposal includes converting perpendicular parking to parallel in order to provide enough clear roadway width for emergency response vehicles. 19 Polk Muni route runs on Connecticut Street. 										
HEARING NOTIFICATION AND PRO	DCESSING NOTES:		MENTAL CLEARANCE BY: A Attached Pending							



1920 Cesar Chavez Project

The San Francisco Municipal Transportation Agency (SFMTA) proposes to convert perpendicular parking to parallel parking on the west side of Connecticut Street (129 to 195 feet south of 26th Street) in the vicinity of 1920 Cesar Chavez Street (Attachments 1 and 2). The change in parking would provide the minimum roadway width necessary for San Francisco Fire Department emergency response vehicles on Connecticut Street. The project also includes legislation to reflect widening of the adjacent sidewalk on Connecticut Street, from 10 feet to 20 feet (Attachments 2 and 3).

Conversion of perpendicular parking to parallel parking would be conducted by SFMTA Field Operations (Sign Shop) by installing "PARK AT 90 DEGREES" signs along the curb where the sidewalk has not been widened. Sidewalk repair and widening has already been installed as part of a Notice to Repair (NTR) issued by San Francisco Public Works to the adjacent business owner. However, the change to the official sidewalk width must be legislated to reflect the new width. Installation of parking signs would include excavation up to 18 inches in depth.

Approval Action: SFMTA Board Approval

Categorically Exempt pursuant to CEQA Guidelines Section 15301(c). No exceptions per CEQA Guidelines Section 15300.2.

gratuite / 無料の言語支援 / Libreng tulong para sa wikang Filipino / 무료 언어 지원 / การช่วยเหลือทางด้านภาษาโดยไม่เสียค่าใช้จ่าย / خط المساعدة المجانى على الرقم / Libreng tulong para sa wikang Filipino / 무료 언어 지원

3/12/2025

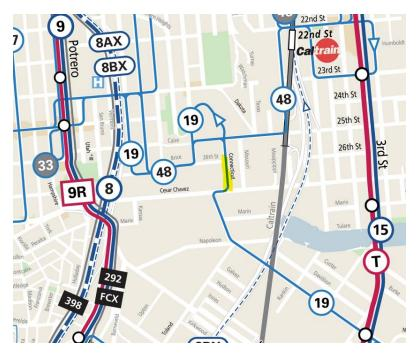
Date

Jenny Delumo Jenny Delumo, Environmental Review Team San Francisco Municipal Transportation Agency

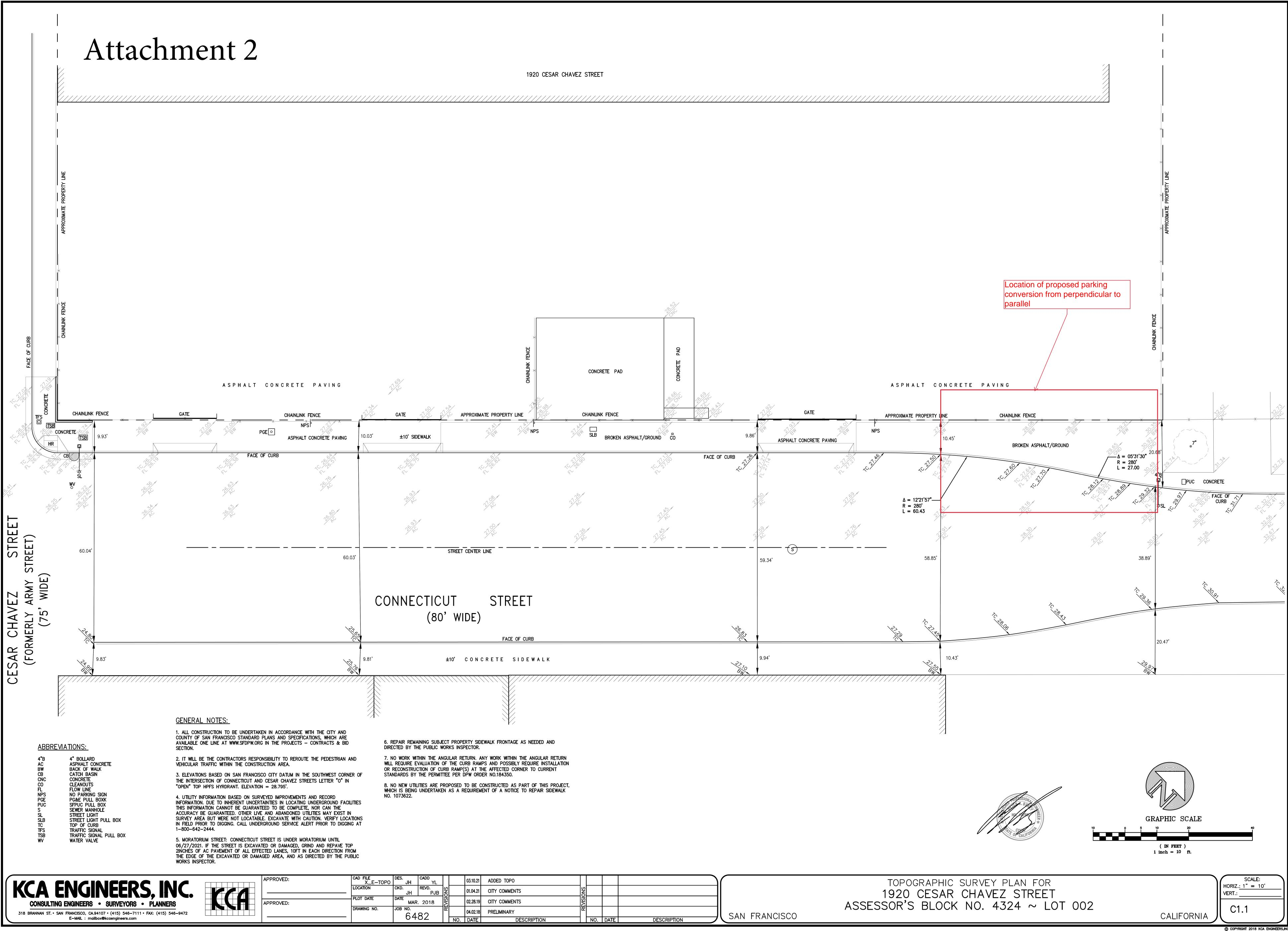
Attachment 1



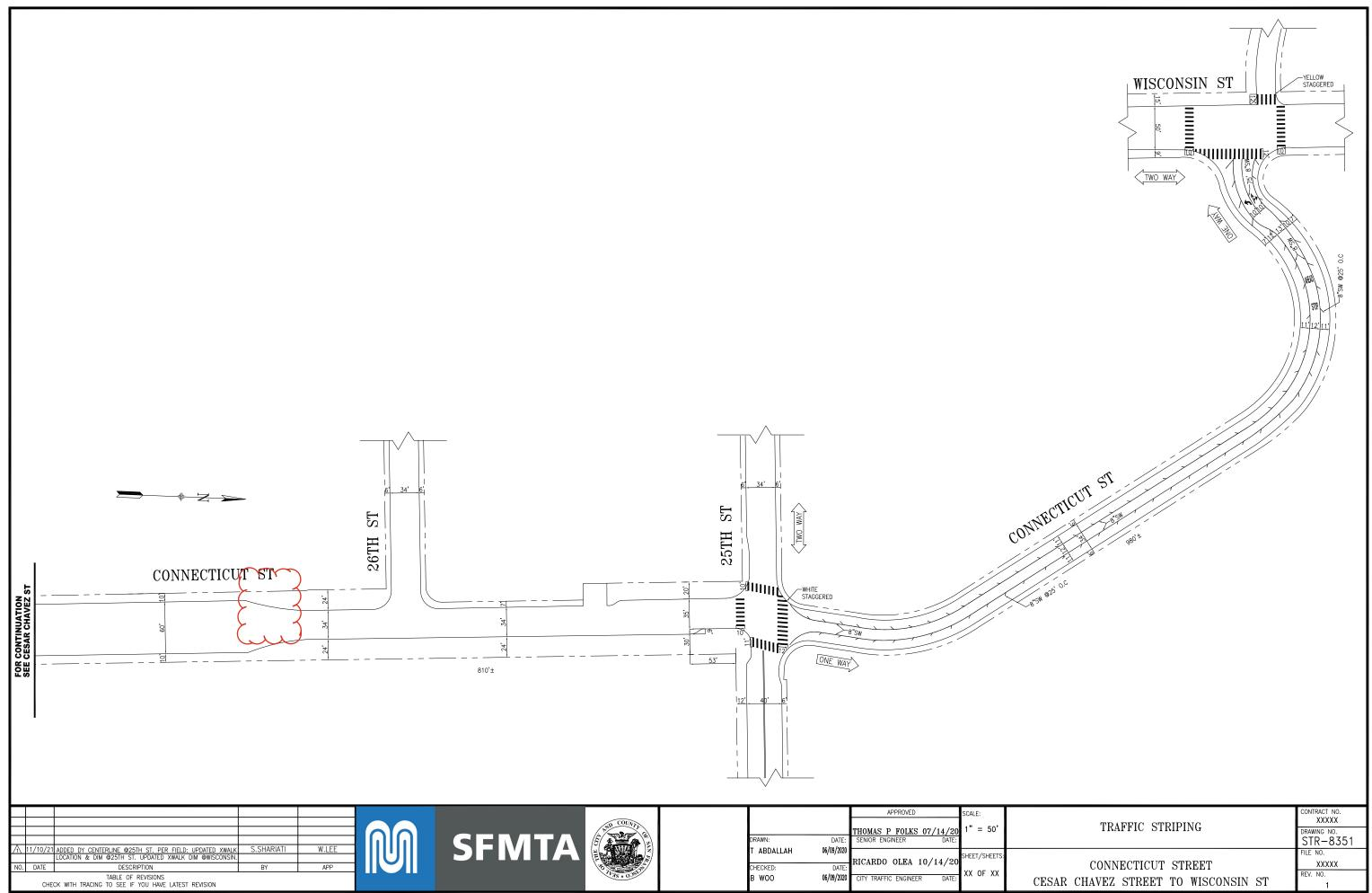
Proposed changes for parking conversion from perpendicular to parallel on Connecticut Street




Muni Network Map

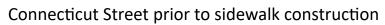


E _E_TOPO	DES. JH	CADD YL			03.10.21	ADDED TOPO					\mathcal{M}		
N	скр. JH	REVD. PJB	SNC		01.04.21	CITY COMMENTS	ONS						
ATE	DATE MAR	. 2018	-VISI(02.28.19	CITY COMMENTS	<u>ISI</u>						
G NO.	^{јов но.} 64		RE		04.02.18	PRELIMINARY	-R					SAN	FRAN
	04	02		NO.	DATE	DESCRIPTION		NO.	DATE	DESCRIPTION	フヘ		



FILE NAME: DATE: --/-







Connecticut Street post sidewalk construction



Good afternoon,

Thank you for bringing this to my attention. No, the parking in the red bubble would need to be converted.

Thank you,

Captain Ramon Flores

San Francisco Fire Department Bureau of Fire Prevention & Investigation 698 2nd Street, Room 109 San Francisco, CA 94107 415-558-3375 (direct) 415-558-3300 (main)

From: Do, Shannon (DPW) <shannon.do@sfdpw.org>
Sent: Monday, August 14, 2023 11:01 AM
To: Flores, Ramon (FIR) <ramon.flores@sfgov.org>
Cc: Tang, Eleanor (DPW) <eleanor.tang@sfdpw.org>; Chong, Victoria (MTA) <Victoria.Chong@sfmta.com>
Subject: 1920 Cesar Chavez St | SF FIRE Referral

Hello Ramon,

Please find attached for your review, sidewalk plans for 1920 Cesar Chavez St. The scope of work is to reconstruct the sidewalk due to an NTR for damaged metal curb and sidewalk.

During BSM's review, a referral was sent to SFMTA who then requested confirmation from SF Fire to review the minimum roadway width. Please see Victoria's comment below regarding the concern of the roadway width at the pinch point. Please let us know your thoughts.

Respectfully,

Shannon Do, E.I.T. Junior Engineer Bureau of Street Use & Mapping | San Francisco Public Works | City and County of San Francisco 49 South Van Ness Avenue, Suite 300 | SF, CA 94103 | Out of Office 7/15/2023 – 8/10/2023

 From: Chong, Victoria <<u>Victoria.Chong@sfmta.com</u>>

 Sent: Thursday, August 3, 2023 4:44 PM

 To: Tang, Eleanor (DPW) <<u>eleanor.tang@sfdpw.org</u>>

 Cc: Do, Shannon (DPW) <<u>shannon.do@sfdpw.org</u>>; Myles, Westley (MTA) <<u>Westley.Myles@sfmta.com</u>>; Wong, Norman (MTA)

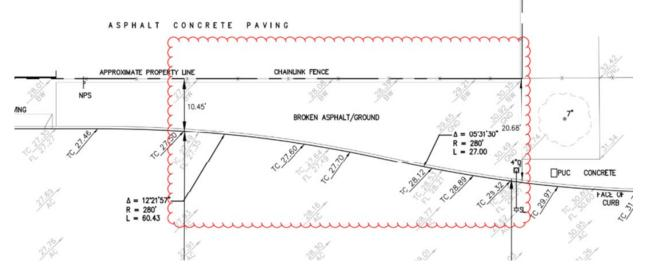
 <<u>Norman.Wong@sfmta.com</u>>

 Subject: RE: "Side" Meeting to Discuss Major Encroachment or other projects

Hi Eleanor, Hi Shannon –

Thanks for your patience. Please see below for the SFMTA's comments regarding 1920 Cesar Chavez.

• Connecticut Street: Please confirm that SF Fire has reviewed these plans and approve of the minimum roadway width in the red area below, where the sidewalk widens. If cars continue to park 90-degrees in the red area, this would result in vehicles protruding more into the roadway than existing conditions. If they need more clear width, we will need to legislate the parking to be converted from 90 degrees to parallel. Note: the 90-degree parking, south of this section, will work fine since the roadway is wider from the 10.45' dimension to Cesar Chavez.



Please let us know if you have any questions. Many thanks for your help.

-Victoria Victoria Chong (she/her) Transportation Planner Development & Transportation Integration | Streets Division Office: 415.646.2706



From: Tang, Eleanor (DPW) <<u>eleanor.tang@sfdpw.org</u>>
Sent: Tuesday, August 1, 2023 11:52 AM
To: Wong, Norman <<u>Norman.Wong@sfmta.com</u>>
Cc: Do, Shannon (DPW) <<u>shannon.do@sfdpw.org</u>>; Myles, Westley <<u>Westley.Myles@sfmta.com</u>>; Chong, Victoria
<<u>Victoria.Chong@sfmta.com</u>>
Subject: Re: "Side" Meeting to Discuss Major Encroachment or other projects

EXT

Norman,

Thank you for the update.

Eleanor



Associate Engineer, Permits Division

Bureau of Street-Use and Mapping | San Francisco Public Works | City and County of San Francisco 49 South Van Ness Avenue, Suite 300 | San Francisco, CA 94103 | direct (628) 271-2028 | sfpublicworks.org · twitter.com/sfpublicworks