

L Taraval Improvement Project Segment B

Virtual Open House January 15, 2022

Agenda

- Introduction of Project Team
- Presentation
- Question and Answer

Project Background

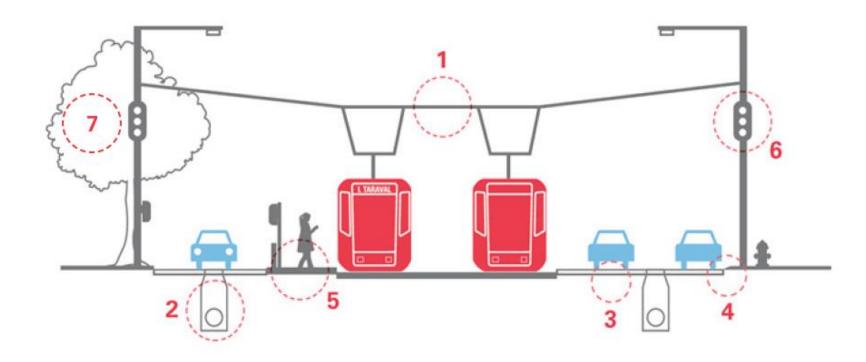
Taraval Street

- Major transit corridor
 - L Taraval carried 33,000+ customers on an average weekday (pre-pandemic)
- Vision Zero High Injury Corridor for pedestrians
 - 46 pedestrian injury collisions in 5 years before project approval
 - 22 were passengers boarding/alighting train at stops without a boarding island

MAKE SAFETY OUR
FIRST STOP ON THE L
TARAVAL

SAFETY
IN ACTION

Infrastructure Improvements



- 1. Rail track and overhead line replacement
- 2. Water and sewer line replacement
- 3. Surface repaving
- 4. Curb ramp upgrades
- 5. Concrete boarding islands and pedestrian bulbs
- 6. Traffic signals
- 7. New trees and landscaping

Project Goals

- 1. Improve safety on Taraval
 - Eliminate injuries in support of Vision Zero
- 2. Improve transit reliability and comfort
 - Reduce long waits on the train
- 3. Improve the state of good repair of our transit, sewer and water systems including street restoration
 - Decrease maintenance

Project Benefits

- Sewer and water line replacement and rehabilitation will allow for greater longevity of utility pipes
- Sidewalk bulbouts for safer pedestrian crossing and higher visibility
- Enhanced sidewalks to draw visibility to pedestrian crossing at intersections
- New trees and landscaping

Project Benefits (Cont.)

- Rehabilitation of worn rails, overhead wires and repavement of Taraval Street
- New safety boarding islands for safer boarding/off boarding of Muni customers
- Transit priority traffic signals to improve Muni reliability
- Upgrades to track resulting in a smoother ride for L
 Taraval customers and less noise for residents and

merchants



Extensive community outreach prior to SFMTA Board initial approval in September 2016



從2017年1月起,您在這條交通通道將看到許多變化,例如街道上的新漆 以及改良的交通標誌,提醒駕駛人在Muni乘客上下車時停車等候。

這是Taraval升級改良項目的第一階段,該項目預計為期數年。如要了解更多訊息,請到muniforward.com/L/CHI網頁瀏覽詳情!

Starting in January 2017, you'll see a variety of changes on the corridor from new paint on the street to enhanced signage reminding drivers for loading Muni passengers.

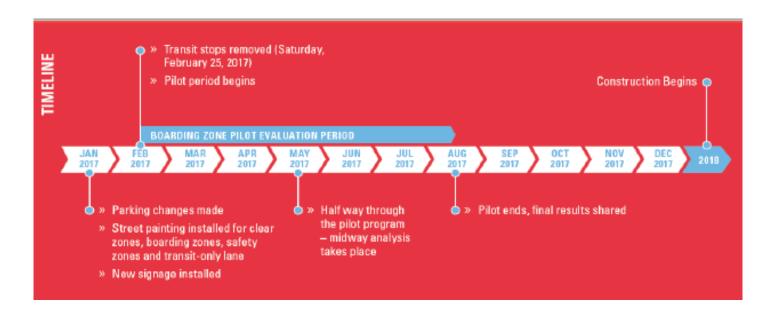
This is the first phase of a multi-year project to upgrade Taraval Stre Learn more at muniforward.com/L!



TRAVEL TIME SAVINGS
means more reliable Muni rides
with fewer gaps in service



Focus group meetings held in 2016 and 2017 to collect feedback on the quick build phase of improvements



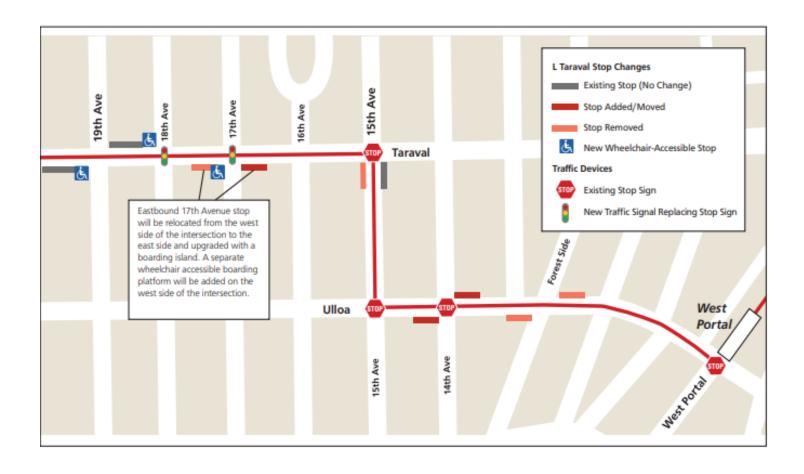
Following additional stakeholder feedback, further changes made to project design in

2017 and 2018

 Preserved eastbound stop next to Safeway at 17th Ave.



Permanent stop changes






Engaged with community in 2018 and 2019 on detailed design elements for boarding islands, including landscaping and art selections

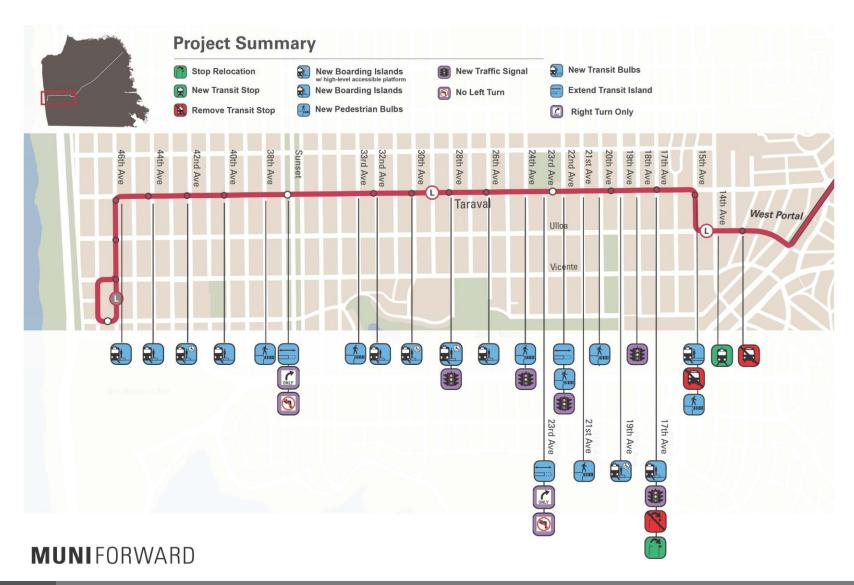


View from boarding island planter





L Taraval Improvement Project



Boarding Island Improvements

New transit boarding islands <u>with</u> attached high-level accessible platforms

- 19th Ave. (both directions)
- 30th Ave. (eastbound)

New transit boarding islands/bulbs <u>without</u> attached high-level accessible platforms

- 15th/Taraval bulb (westbound)
- 26^{th'} Ave. islands (both directions)
- 30th Ave. island (westbound)
- 32nd Ave. islands (both directions)

Boarding Island Improvements (Cont.)

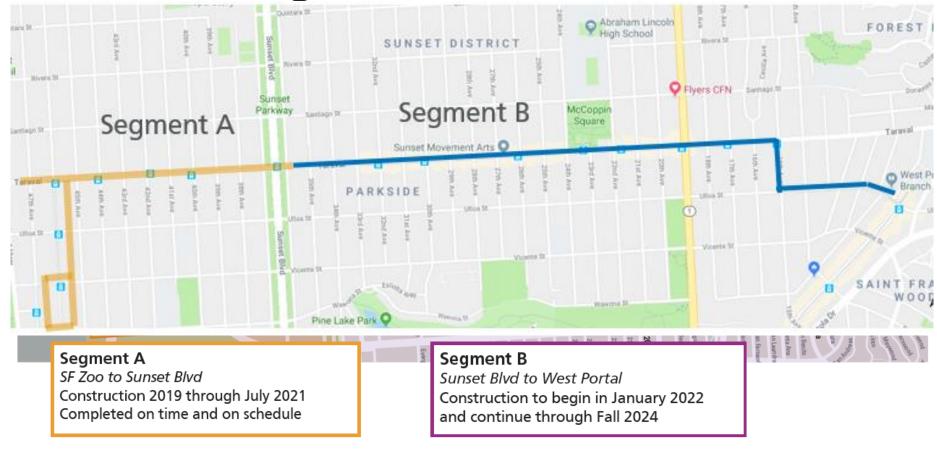
New high-level accessible platforms (standalone)

- 17th Ave. (eastbound)
- 28th Ave. (westbound)
- Existing transit boarding islands that will be extended
 - 22nd Ave. (eastbound)
 - 23rd Ave. (westbound)
 - Sunset Blvd. (westbound)

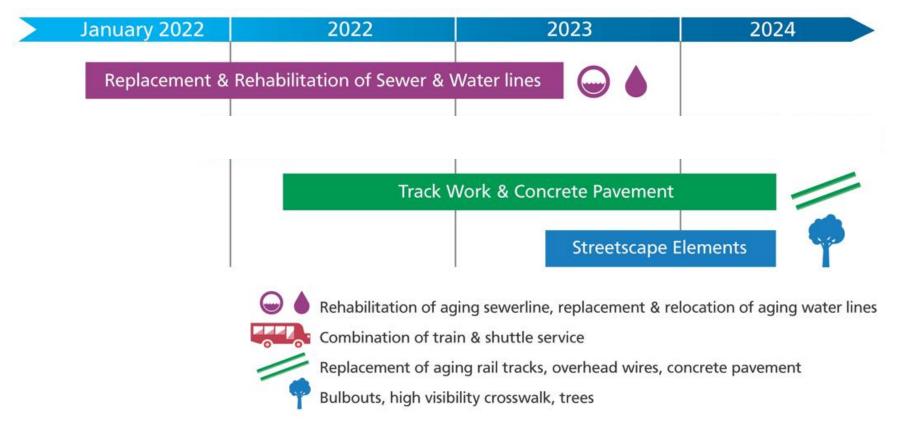


L Taraval Improvement Project

Construction Segments



Segment B Sample Timeline



*Subject to change

Construction Approach Segment B

- Construction along the corridor from curb to curb
- Two crews to work at different locations to gain headway
- We will finish sewer and water work and underground work before moving to middle track construction
- Boarding islands will be constructed following completion of track work
- Civil roadway work outside of the trackway will be toward the end of project completion
- Construction team will prioritize mitigating impacts at commercial blocks

*Subject to change

Equipment Staging Considerations













- Safe
- Long length
- Close proximity to worksite
- Adjacent to a park
- No sharp corner turns
- Flat or low grade
- Not blocking properties and businesses

Staging Locations



Additional temporary local staging areas to be determined as project progresses

20th Avenue Between Ulloa and Vicente Street

• East side only as it is adjacent to park

• Grade is ok for staging needs

• Length: 600 ft

• Parking impact: 27 parking spaces














Wawona Street Between 21st and 23rd Avenue

- South side only as it is adjacent to park
- Grade is ok for staging needs
- Location length cannot be extended to 28th Avenue as Wawona Street dead ends at 26th Avenue
- Wawona Street between 23rd to 26th Avenue also narrows from 49ft to 28ft in width
- Length: 550 ft
- Parking impact: 25 parking spaces











36th Avenue Between Taraval and Ulloa Street

- West side only as it is adjacent to park
- Grade is ok for staging needs
- Length: 600 ft
- Parking impact: 27 parking spaces














Taraval between 12th to 15th Avenue

- In the middle of the blocks as it is wide enough for both equipment and vehicular traffic
- Grade is ok for staging needs
- Length: 600ft
- No impact to parking













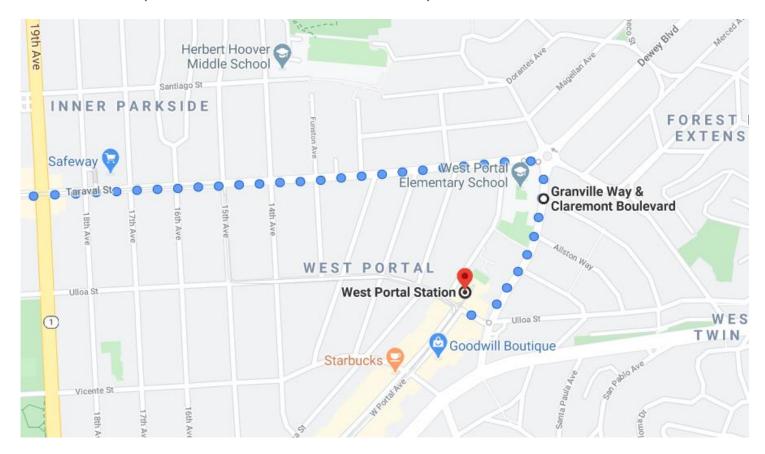
Traffic and Parking Plan

- Flexible and responsive approach to maximize options for all road users
- Retaining as much parking as possible, especially in commercial areas
- Efforts to accommodate loading zones needs for local businesses
- During traffic detours or street closures will issue public notifications for vehicle traffic and provide alternate route info.
- Allow local access when streets and intersections are closed
- Occasional closure of one side a block during pavement work with advanced notice



Transit Plan

L Shuttle Bus will continue serving the entire distance of the L Taraval line (SF Zoo > Embarcadero) until further notice.



Project Coordination



 SFPUC Project Tunnel Portal & Worksite Vicente/Wawona
Project (SFPUC)

19th Avenue Improvements (SFPW)


L-Taraval Improvements (SFMTA)

Construction Mitigation

Major Elements

- Business Support Services
- Coordination with OEWD
- Open for Business Campaign
- Parking and Traffic Mitigation
- Onsite field office
- Wayfinding signage
- Regular cleaning schedule
- Best practice in housekeeping maintaining clean noise, dust and safe streets
- Ongoing communication
- Ambassador deployment
- Bus Substitution Guides







Business Support:

Segment A Marketing Campaign



- Unique branding name "Beachside Taraval" to promote the Taraval businesses west of Sunset Boulevard
- Formation of a Taraval Segment A Working Group to guide SFMTA, OEWD, and consultant, Civic Edge on the direction of the marketing campaign.
 - Supervisor Mar's Legislative Aides also invited to attend each working group meeting.
- End results:
 - Open for Business/business directory signage
 - A Frames
 - 750 hand sanitizer bottles, plus 50 big bottles
 - Beachside Taraval branded masks
 - Shop Taraval posters
 - Beachside Taraval stickers
 - Shop Taraval/L Taraval tote bags

Segment B Outreach Overview

Pre-Construction

- Announce start of construction and key details
 - Mailer sent to 14,000 addresses in project area
- Project briefs to BOS Districts, MONS, CAC and MAAC
- Social media and email project updates
- @SFMTA Project Page Updates and Blog posting
- Ads in local papers announcing start of construction
- Open houses
- Construction Mitigation Marketing Program in development for merchants
- Project briefings to neighborhood and merchant groups

Segment B Outreach Overview (cont.)

Construction

- Distribute printed materials -flyers, cards, to businesses, residents, neighbors and community stakeholders
- Leaflet the neighborhoods
- Regular email updates about progress and key milestones
- Social media platforms posts
- Wayfinding signage to direct customers
- Blog posts on SFMTA.com/Blog
- Leverage newsletters sent out by BOS, merchant, neighborhood and advocacy groups

Project Office

Project Office

1444 Taraval Street and 25th Ave.

Construction trailer

West side of 36th Ave. between Taraval Street and Ulloa St.

Contact Information

Website: SFMTA.com/LTaravalProject

Sign up for email and text alerts

Email: LTaravalProject@SFMTA.com



Q&A

Before you speak:

- Ensure you are in a quiet location
- Speak clearly
- Turn off any TVs or radios around you

From a computer:

- Use the raise hand feature to let the moderator know that you'd like to speak
- The moderator will allow you to unmute
- Unmute yourself by clicking on the microphone icon
- After your comment, the moderator will lower your hand and mute

By phone:

- Dial *9 to inform the moderator that you'd like to speak
- The moderator will allow you to unmute
- Unmute yourself by dialing *6
- After your comment, the moderator will lower your hand and mute