SFMTA - TASC SUMMARY SHEET

| PreStaff_Date: 2/25/2022 | Public Hearing (| Consent | No objections: | | | | | | | |
|---|-------------------|---------|--|--|--|--|--|--|--|--|
| Requested_by: SFMTA | Public Hearing F | Regular | Item Held: | | | | | | | |
| Handled: Elliot Goodrich | Informational / C | | Other: | | | | | | | |
| Section Head: MS | | | | | | | | | | |
| Location: Turk Boulevard at Roselyn Terrace and Kittredge Terrace | | | | | | | | | | |
| Subject: RRFB and Crosswalk Closure | | | | | | | | | | |
| PROPOSAL / REQUEST: ESTABLISH - Rectangular Rapid Flashin Turk Blvd at Roselyn Terrace, west leg | ng Beacon | | | | | | | | | |
| ESTABLISH - Crosswalk Closure Turk Blvd at Roselyn Terrace, east side | | | | | | | | | | |
| ESTABLISH - Crosswalk Closure Turk Blvd at Kittredge Terrace, west side | 9 | | | | | | | | | |
| (Supervisor District 1) | | | | | | | | | | |
| Elliot Goodrich, elliot.goodrich@sfmta.co | om | | | | | | | | | |
| | | | | | | | | | | |
| | | | | | | | | | | |
| | | | | | | | | | | |
| BACKGROUND INFORMATION / COMMENTS This project will consolidate pedestrian crossings of Turk Blvd at Kittredge Terrace and Roselyn Terrace, adjacent to the University of San Francisco campus. At Kittredge Terrace, the project will close the existing west side crosswalk, which is oriented at an extreme skew and serves no unique destinations to the east leg. At Roselyn Terrace, the project will close the existing east side crosswalk which serves no unique destinations to the west leg and enhance the west side crosswalk with a Rectangular Rapid Flashing Beacon (RRFB) and associated signage. | | | | | | | | | | |
| Turk Blvd has Class II bikeways. Speed I | imit 30mph. | | | | | | | | | |
| Within the past five years, there was one collision within the project area, between a vehicle and a pedestrian in the crosswalk at Roselyn Terrace. | | | | | | | | | | |
| 31 Balboa Muni Route serves Turk Blvd. There is a concurrent project to re-locate the existing north side bus stop at Roselyn Terrace to the far side of the Roselyn Terrace crosswalk that will be enhanced with an RRFB. | | | | | | | | | | |
| | | | | | | | | | | |
| HEARING NOTIFICATION AND PR | OCESSING NOTES: | | IMENTAL CLEARANCE BY: 「A ☐ Attached ☐ Pending | | | | | | | |
| CHECK IF PREPARING SEPARATE SFMTA BOARD CALENDAR ITEM FOR PROPOSAL: | | | | | | | | | | |

Collins Blake Spruce Masonic O'Farrell Anza Vista Anza Vega Nido Ewing University of San Francisco Central Annapolis Tamalpais Kittredge Chabot Temescal McAllister Stanyan Masonic Atalaya Hemway University of San Francisco Loyola McAllister Ashbury Stanyan Clayton Grove

Turk Blvd / Roselyn Terrace and Kittredge Terrace Crosswalk Consolidation

February 2022

This project will consolidate pedestrian crossings of Turk Street by removing crosswalks at Kittredge Terrace and Roselyn Terrace and adding an RRFB at Roselyn Terrace.

LEGEND

Citywide High-Injury Network



Project locations



0.055

niles

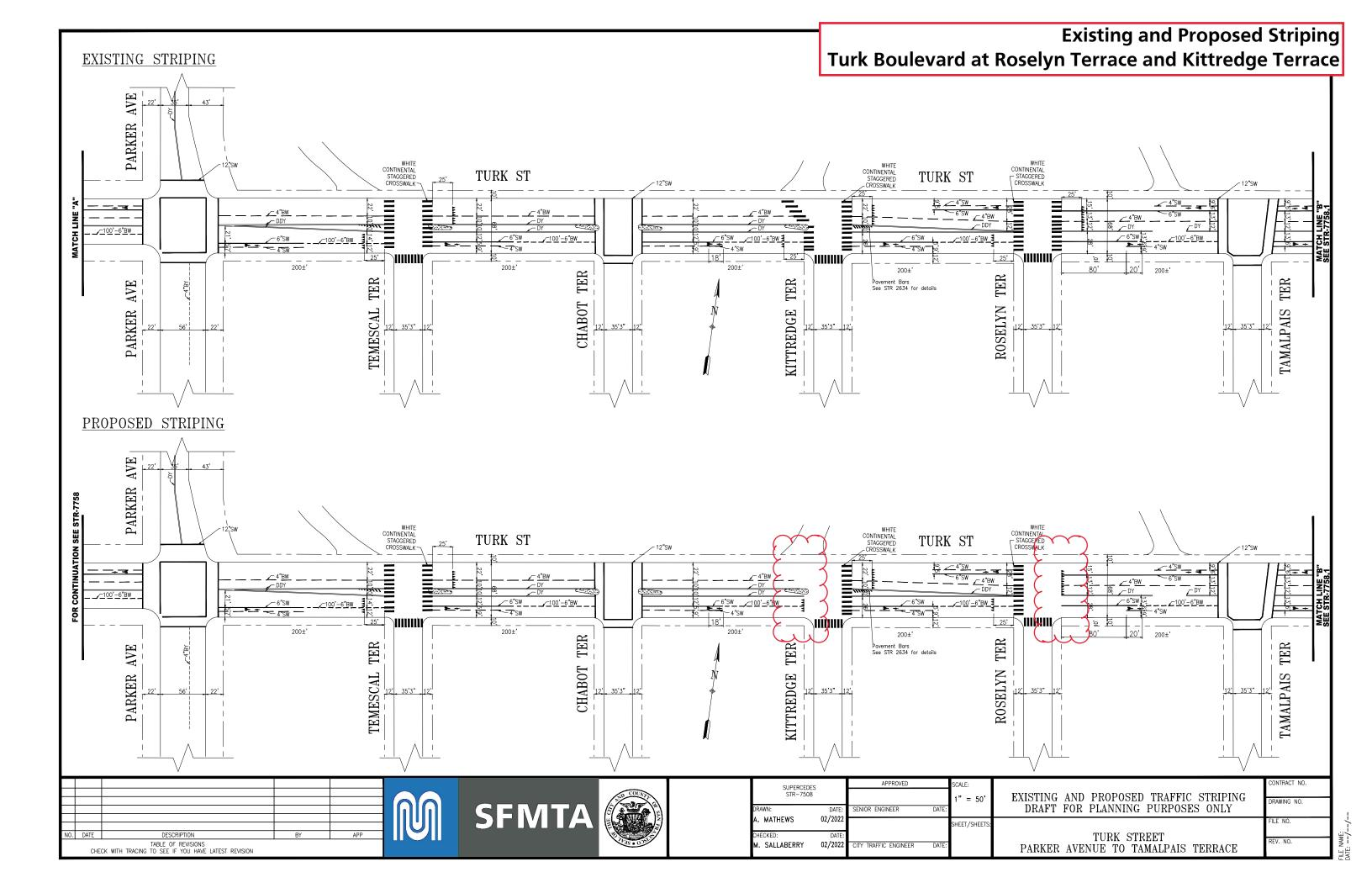
Scale 1:3,000

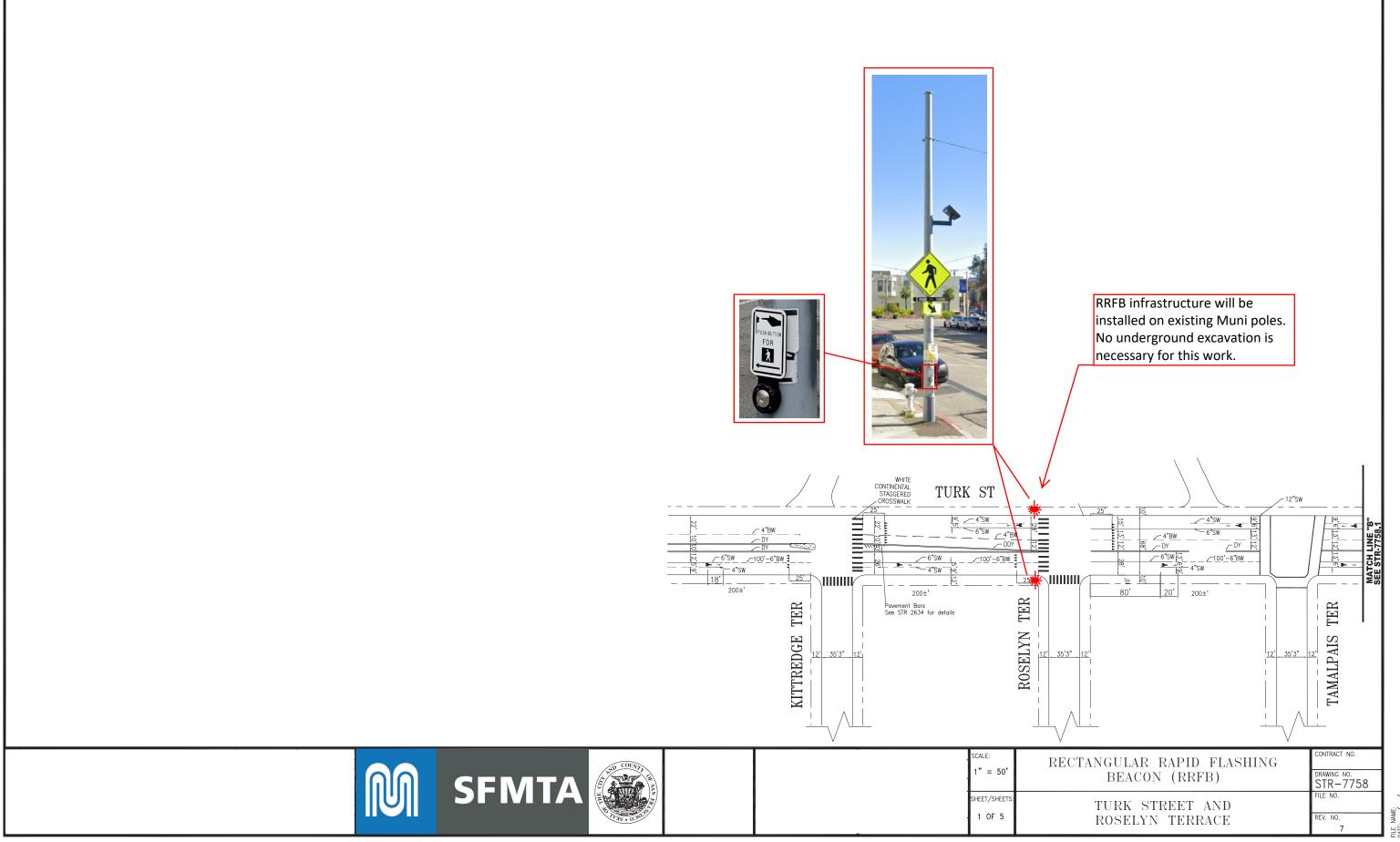
Date Saved: 2/14/2022

For reference contact: elliot.goodrich@sfmta.com

By downloading this map, you are agreeing to the following disclaimer: "The City and County of San Francisco ("City") provides the following data as a public record and no rights of any kind are granted to any person by the City's provision of this data. The City and County of San Francisco ("City") makes no representation regarding and does not guarantee or otherwise warrant the accuracy or completeness of this data. Anyone who uses this data for any purpose whatsoever does so entirely at their own risk. The City shall not be liable or otherwise responsible for any loss, harm, claim or action of any kind from any person arising from the use of this data. By accessing this data, the person accessing it acknowledges that she or he has read and does so under the condition that she or he agrees to the contents and terms of this disclaimer."







Turk Blvd / Roseyln Terrace and Kittredge Terrace Crosswalk Consolidation Aerial Photo



Collins Blake Spruce O'Farrell Anza Anza Vista Parker Vega Nido Ewing University of San Francisco Central Annapolis Tamalpais Kittredge Golden Gate McAllister Stanyan Masonic Atalaya Hemway University of San Francisco Loyola McAllister Ashbury Stanyan Clayton Grove

Turk Blvd / Roselyn Terrace and Kittredge Terrace Crosswalk Consolidation

February 2022

Bikeway network in the project vicinity.

LEGEND

Separated Bikeway

Bike Lane

Neighborway

Bike Route

Bike Path

Project locations

(1)

0.055

miles

Scale 1:3,000

Date Saved: 2/14/2022

For reference contact: elliot.goodrich@sfmta.com

By downloading this map, you are agreeing to the following disclaimer: "The City and County of San Francisco ("City") provides the following data as a public record and no rights of any kind are granted to any person by the City's provision of this data. The City and County of San Francisco ("City") makes no representation regarding and does not guarantee or otherwise warrant the accuracy or completeness of this data. Anyone who uses this data for any purpose whatsoever does so entirely at their own risk. The City shall not be liable or otherwise responsible for any loss, harm, claim or action of any kind from any person arising from the use of this data. By accessing this data, the person accessing it acknowledges that she or he has read and does so under the condition that she or he agrees to the contents and terms of this disclaimer."



USF Complete Streets Improvements

12/13/2021

Attendees:

USF: Liz Miles, Dan Lawson

UTA: Niall Vignoles, Ann Marie Pierce, +1

SFMTA: Casey Hildreth, John Garzee, Shannon Hake, Soroush Roback

Related attachments:

SFMTA PPT slide presentation (emailed 12/13)

- UTA-USF joint comment letter for Golden Gate Slow Street (emailed 12/13)

Meeting notes:

- USF/UTA reviewed and confirmed general support for SFMTA draft proposals including:
 - "Key connections" improvement concepts at the Chabot and Tam Terrace intersections with Golden Gate Ave (USF-UTA funded)
 - Traffic calming and back-in angled parking on Golden Gate Ave (USF-UTA funded)
 - Turk/Roslyn flashing beacon upgrade and bus stop relocation (west leg) and related crosswalk closure, east leg (SFMTA funded)
 - Golden Gate Ave Slow Street treatments including markings/wayfinding devices between Parker and Masonic, and potential eastbound traffic diversion on the east side of Masonic (SFMTA-funded)
- Discussion items / comments
 - Potential crosswalk closure (west leg) of Turk/Kitteridge
 - Group voiced general support for crosswalk removal if it doesn't unduly affect USF occupancy permit approval timeline
 - USF just extended 3-month temporary approval, need to figure out schedule and level of effort for curb ramp changes
 - Potential left-turn restrictions / "right out only" treatments need further study and input from neighbors
 - Golden Gate / Tam Terrace
 - Group voiced support for potential STOP sign here with or without other traffic calming on Golden Gate Ave
 - Golden Gate/Roslyn load zone and east leg unmarked crosswalk
 - No need to add new crosswalk here (would affect eastbound load zone), but there should be a crosswalk nearby such as proposed at Tam Terrace (lots of midblock pedestrian activity here)

- Potential median islands with key connection improvements
 - Careful not to create undue blockage if there is double-parking and people need to drive/turn from side streets – painted islands today allow for flexibility
- Parker Ave
 - Comment of fast turning vehicles to/from Parker, request to consider traffic circle and/or other treatments
 - Agree to revisit potential improvements here after city develops cost estimates for existing scope of work
- Funding SFMTA seeking to modify the USF-UTA project disbursement schedule to fund environmental/approvals phase, allow for additional 'near-term' implementation

Next steps

- SFMTA to meet with Public Works re: completion of survey and sidewalk/curb ramp design
 - UPDATE: Met with Public Works accessibility group later in day, will be coordinating on preliminary construction estimate and proposed fee for detailed design phase
 - Raised crosswalk not recommended for new Tam Terrace crosswalk (SFMTA to pursue STOP control and/or traffic calming as noted elsewhere)
- SFMTA-USF coordination re: curb ramps and street permit(s)
 - UPDATE: SFMTA internal meeting set with Norman Wong for 12/15
- SFMTA to keep group updated of next steps for Golden Gate Slow Street including outreach/engagement opportunities in early 2022
- Casey to coordinate with Liz on developing fund request details and scheduling future group meeting prior to any public hearings/outreach.

From: Wong, Norman

To: Hildreth, Casey; Velasco, Manito; Roback, Soroush; Shue, Kevin; Goodrich, Elliot

Cc: Woo, Bryant

Subject: FW: 2500 Turk Blvd USF Offsite Plans (BSM Permit 19IE-01104)

Date: Wednesday, February 16, 2022 6:48:32 PM
Attachments: image001.png

image008.pnq

image012.png 2022-01-19 2500 Turk Blvd DAC Comments.pdf

RE 2500 Turk Blvd USF Offsite Plans (BSM Permit 19IE-01104).msg

image005.png image007.png image009.png image010.png

Importance: High

All - See below email thread and attached SFPW DAC comments. Looks like they concur with your crosswalk closure comments and they noted the requirement to install the ped barricades. The other attached email contains BUF comments and they only have one minor comment. Thus, please confirm that:

- 1. SFMTA (not UCSF) will be the responsible party to install the ped barricades on the south side of the Turk (at Kittridge and Roselyn Terrace)
- 2. LS or TE staff to conduct MTAB legislation for the requested crosswalk closures and to prepare directive to approve closure while it goes through the permanent legislation process.
- 3. LS or TE staff to prepare WO for removal of crosswalk striping, installation of ped barricades per comment #1, and to update official STRs

I will keep you updated on when construction starts and Item #3 may need to be implemented by the time the UCSF starts the sidewalk work by Roselyn Terrace since they will remove the curb ramp on the north side of Turk.

Thanks

Norman

From: Matt Oliver <Matt@olivermgmt.com>
Sent: Wednesday, February 16, 2022 6:15 PM

To: Justo, Liza Christine(DPW) < liza.justo@sfdpw.org>; Wong, Norman < Norman.Wong@sfmta.com>

Cc: Tang, Eleanor (DPW) <eleanor.tang@sfdpw.org>; Rivera, Javier (DPW) <Javier.Rivera@sfdpw.org>; Mike London <melondon@usfca.edu>;

Lokelani Yee <lyee@bkf.com>; Saagar Ghai <sghai@bkf.com>; Elizabeth E. Miles <eemiles@usfca.edu>

Subject: RE: 2500 Turk Blvd USF Offsite Plans (BSM Permit 19IE-01104)

Importance: High

FXT

Thanks Liza – Following Norman's email from January 5th, none of the additional work described by Karina (DAC) is USF responsibility. For the final publishing of Permit Drawings, do you want the additional work shown on our plans (even though we are not installing any of that scope)? Matt

From: Justo, Liza Christine(DPW) < liza.justo@sfdpw.org>

Sent: Wednesday, February 16, 2022 4:37 PM

To: Matt Oliver < Matt@olivermgmt.com>; Wong, Norman (MTA) < Norman.Wong@sfmta.com>

Cc: Tang, Eleanor (DPW) < eleanor.tang@sfdpw.org>; Rivera, Javier (DPW) < Javier.Rivera@sfdpw.org>; Mike London < melondon@usfca.edu>; Lokelani Yee < lyee@bkf.com>; Saagar Ghai < sghai@bkf.com>; Elizabeth E. Miles < emiles@usfca.edu>

Subject: RE: 2500 Turk Blvd USF Offsite Plans (BSM Permit 19IE-01104)

Hi Matt and Norman,

I apologize for getting back to you just now. DAC provided their comment last week and I just got the time to get to your permit from my queue. Please see attached for DAC comments on SFMTA's revision. Please let me know if you have any questions.

Best Regards,

Liza Justo

Junior Engineer

Bureau of Street-Use and Mapping | San Francisco Public Works | City and County of San Francisco 49 South Van Ness Avenue Suite 300 | San Francisco, CA 94103 | (628) 271-2541 | sfpublicworks.org

From: Matt Oliver < Matt@olivermgmt.com>

Sent: Wednesday, February 16, 2022 1:21 PM

To: Justo, Liza Christine(DPW) < liza.justo@sfdpw.org

Cc: Tang, Eleanor (DPW) < eleanor.tang@sfdpw.org>; Rivera, Javier (DPW) < Javier.Rivera@sfdpw.org>; Wong, Norman (MTA)

<<u>Norman.Wong@sfmta.com</u>>; Mike London <<u>melondon@usfca.edu</u>>; Lokelani Yee <<u>lyee@bkf.com</u>>; Saagar Ghai <<u>sghai@bkf.com</u>>; Elizabeth E. Miles <<u>eemiles@usfca.edu</u>>

Subject: RE: 2500 Turk Blvd USF Offsite Plans (BSM Permit 19IE-01104)

Importance: High

Liza – Over a week now since your last message. Have you received anything from DAC? If not, I would like to suggest you acknowledging DAC as being non-responsive; and for you to direct us to finalize the documents for the permit.

Please let me know as soon as you can.

Thanks. Matt Oliver

From: Justo, Liza Christine(DPW) < liza.justo@sfdpw.org>

Sent: Monday, February 7, 2022 5:21 PM **To:** Matt Oliver < Matt@olivermgmt.com>

Cc: Tang, Eleanor (DPW) < eleanor.tang@sfdpw.org>; Rivera, Javier (DPW) < lavier.Rivera@sfdpw.org>; Wong, Norman (MTA)

<<u>Norman.Wong@sfmta.com</u>>; Mike London <<u>melondon@usfca.edu</u>>; Lokelani Yee <<u>lyee@bkf.com</u>>; Saagar Ghai <<u>sghai@bkf.com</u>>; Elizabeth E.

Miles < eemiles@usfca.edu>

Subject: RE: 2500 Turk Blvd USF Offsite Plans (BSM Permit 19IE-01104)

Hi Matt.

DAC has not responded to me yet; however, I sent a check in email to the plan checker from DAC regarding the status of the review today. I will let you know once she gets back to me. Please let me know if you have more questions regarding the project. Thank you.

Best Regards,

Liza Justo

Junior Engineer

Bureau of Street-Use and Mapping | San Francisco Public Works | City and County of San Francisco 49 South Van Ness Avenue Suite 300 | San Francisco, CA 94103 | (628) 271-2541 | sfpublicworks.org

From: Matt Oliver < Matt Oliver < Matt@olivermgmt.com>
Sent: Monday, February 7, 2022 2:13 PM

To: Justo, Liza Christine(DPW) < <u>liza.justo@sfdpw.org</u>>

Cc: Tang, Eleanor (DPW) < eleanor.tang@sfdpw.org>; Rivera, Javier (DPW) < Javier.Rivera@sfdpw.org>; Wong, Norman (MTA)

< Norman.Wong@sfmta.com >; Mike London < melondon@usfca.edu >; Lokelani Yee < lyee@bkf.com >; Saagar Ghai < sghai@bkf.com >; Elizabeth E.

Miles < eemiles@usfca.edu>

Subject: RE: 2500 Turk Blvd USF Offsite Plans (BSM Permit 19IE-01104)

Importance: High

Liza – Just checking in to see if DAC had responded (Friday), as you indicated in your last email. Please let me know so we can make final drawing revisions for you to issue the permit.

Thanks. Matt Oliver 415-515-6885

From: Justo, Liza Christine(DPW) < liza.justo@sfdpw.org>

Sent: Wednesday, February 2, 2022 9:28 AM **To:** Matt Oliver < <u>Matt@olivermgmt.com</u>>

Cc: Tang, Eleanor (DPW) < eleanor.tang@sfdpw.org>; Rivera, Javier (DPW) < Javier.Rivera@sfdpw.org>; Wong, Norman (MTA)

<<u>Norman.Wong@sfmta.com</u>>; Mike London <<u>melondon@usfca.edu</u>>; Lokelani Yee <<u>lyee@bkf.com</u>>; Saagar Ghai <<u>sghai@bkf.com</u>>; Elizabeth E.

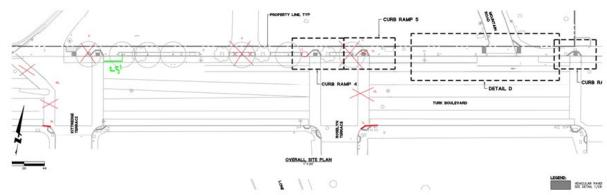
Miles < eemiles@usfca.edu>

Subject: RE: 2500 Turk Blvd USF Offsite Plans (BSM Permit 19IE-01104)

Hi Matt,

I apologize for getting back to you just now due to high amount of email received. Here's an update on your application:

- 1. DAC will be sending their comments to me by EOD Friday, 02/04/2022.
- 2. Planning has not provided any comments/concerns as of today, 02/02/2022.
- 3. BUF has no additional comment, except ensuring the tree is centered at least 25ft east of crosswalk shown below:



Please let me know if you have any questions.

Best Regards,

Liza Justo

Junior Engineer

Bureau of Street-Use and Mapping | San Francisco Public Works | City and County of San Francisco 49 South Van Ness Avenue Suite 300 | San Francisco, CA 94103 | (628) 271-2541 | sfpublicworks.org

From: Matt Oliver < Matt@olivermgmt.com>
Sent: Wednesday, February 2, 2022 7:38 AM

To: Justo, Liza Christine(DPW) < liza.justo@sfdpw.org

Cc: Tang, Eleanor (DPW) <<u>eleanor.tang@sfdpw.org</u>>; Rivera, Javier (DPW) <<u>Javier.Rivera@sfdpw.org</u>>; Wong, Norman (MTA)

<<u>Norman.Wong@sfmta.com</u>>; Mike London <<u>melondon@usfca.edu</u>>; Lokelani Yee <<u>lyee@bkf.com</u>>; Saagar Ghai <<u>sghai@bkf.com</u>>; Elizabeth E. Miles <<u>eemiles@usfca.edu</u>>

Subject: RE: 2500 Turk Blvd USF Offsite Plans (BSM Permit 19IE-01104)

Importance: High

Liza – I haven't heard from you recently. Is there anything I can do to assist you to move this review to the finish line? The Turk St. improvements design/permit has been wavering for over a year because of departmental design revisions.

Please let me know your status.

Thanks. Matt Oliver 415-515-6885

From: Matt Oliver

Sent: Thursday, January 27, 2022 12:50 PM

To: 'Justo, Liza Christine(DPW)' < liza.justo@sfdpw.org>

Cc: 'Tang, Eleanor (DPW)' < <u>eleanor.tang@sfdpw.org</u>>; 'Rivera, Javier (DPW)' < <u>Javier.Rivera@sfdpw.org</u>>; 'Wong, Norman (MTA)'

 $<\!\!\underline{Norman.Wong@sfmta.com}\!\!>; Mike London <\!\!\underline{melondon@usfca.edu}\!\!>; Lokelani Yee <\!\!\underline{lyee@bkf.com}\!\!>; 'Saagar Ghai' <\!\!\underline{sghai@bkf.com}\!\!>; Elizabeth E.$

Miles < eemiles@usfca.edu>

Subject: RE: 2500 Turk Blvd USF Offsite Plans (BSM Permit 19IE-01104)

Importance: High

 $\label{eq:hilbert} \mbox{Hi Liza-Checking in-hoping you have made progress with the other SF departments. Please let me know. \\$

Also, for any additional information/conversations needed with departments, I can put together a ZOOM call (or calls) to help us move approvals along.

Thanks. Matt

From: Matt Oliver

Sent: Thursday, January 20, 2022 9:35 AM

To: 'Justo, Liza Christine(DPW)' < liza.justo@sfdpw.org

Cc: Tang, Eleanor (DPW) <eleanor.tang@sfdpw.org>; Rivera, Javier (DPW) <Javier.Rivera@sfdpw.org>; Wong, Norman (MTA)

<<u>Norman.Wong@sfmta.com</u>>; Mike London <<u>melondon@usfca.edu</u>>; Lokelani Yee <<u>lyee@bkf.com</u>>; Saagar Ghai <<u>sghai@bkf.com</u>> **Subject:** RE: 2500 Turk Blvd USF Offsite Plans (BSM Permit 19IE-01104)

Thanks Liza – I'm hoping you can accelerate the review process – keeping in mind that engr/design revisions were all directed by city departments, in particular the most recent MTA proposed changes which were never considered when plan review was in the hands of MTA, BUF, DPW and DAC over a year ago.

Matt

From: Justo, Liza Christine(DPW) < liza.justo@sfdpw.org>

Sent: Wednesday, January 19, 2022 5:14 PM **To:** Matt Oliver < <u>Matt@olivermgmt.com</u>>

Cc: Tang, Eleanor (DPW) < eleanor.tang@sfdpw.org>; Rivera, Javier (DPW) < Javier.Rivera@sfdpw.org>; Wong, Norman (MTA)

< Norman. Wong@sfmta.com>

Subject: RE: 2500 Turk Blvd USF Offsite Plans (BSM Permit 19IE-01104)

Hi Matt,

Thank you for your patience on this. I have requested a review for your project and still waiting for DAC and BUF approval. Please let me know if you have more questions.

Best Regards,

Liza Justo

Junior Engineer

Bureau of Street-Use and Mapping | San Francisco Public Works | City and County of San Francisco 49 South Van Ness Avenue Suite 300 | San Francisco, CA 94103 | (628) 271-2541 | sfpublicworks.org

From: Matt Oliver < Matt@olivermgmt.com>
Sent: Tuesday, January 11, 2022 4:26 PM

To: Wong, Norman (MTA) < Norman.Wong@sfmta.com>

Cc: Tang, Eleanor (DPW) < eleanor.tang@sfdpw.org>; Justo, Liza Christine(DPW) < liza.justo@sfdpw.org>; Rivera, Javier (DPW)

<Javier.Rivera@sfdpw.org>

Subject: RE: 2500 Turk Blvd USF Offsite Plans (BSM Permit 19IE-01104)

Importance: High

This message is from outside the City email system. Do not open links or attachments from untrusted sources.

Norman and Liza -- Would you please give me an update on your pursuits with other departments for their sign off? In particular, we are concerned with Planning and BUF.

Please get back to me as soon as you can.

Thank you.

Matt Oliver 415-515-6885

On Jan 6, 2022 3:46 PM, "Wong, Norman" < Norman. Wong@sfmta.com > wrote:

Thanks Eleanor

Hi Liza – several comments below require review by SFPW DAC and BUF. Please forward to them for review and confirmation of the requested changes. Also, I have copied the project contact onto this thread so he is aware you are overseeing this site.

Thanks Norman

From: Tang, Eleanor (DPW) < eleanor.tang@sfdpw.org>

Sent: Thursday, January 6, 2022 1:45 PM **To:** Wong, Norman < Norman. Wong@sfmta.com >

Cc: Justo, Liza Christine(DPW) < liza.justo@sfdpw.org; Rivera, Javier (DPW) < lavier.Rivera@sfdpw.org;

Subject: Fw: 2500 Turk Blvd USF Offsite Plans (BSM Permit 19IE-01104)

| Hi Norman, |
|--|
| This project is reassigned to Liza Justo. |
| Liza, |
| Please note Norman's comment. Let Javier and I know if you have any question. |
| Thanks all. |
| Eleanor |
| Eleanor Tang, Associate Engineer, Permits Division Bureau of Street-Use and Mapping San Francisco Public Works City and County of San Francisco 49 South Van Ness Avenue, Suite 300 San Francisco, CA 94103 direct (628) 271-2028 sfpublicworks.org · twitter.com/sfpublicworks From: Wong, Norman < Norman. Wong@sfmta.com > Sent: Thursday, January 6, 2022 1:33 PM To: Tang, Eleanor (DPW) < eleanor.tang@sfdpw.org > Subject: FW: 2500 Turk Blvd USF Offsite Plans (BSM Permit 19IE-01104) Hi Eleanor - Here is the original email that you can forward to the new 2500 Turk SFPW-BSM contact. Note the below feedback requires follow up |
| with SFPW DAC, BUF, and potentially Planning. |
| Thanks |
| Norman |
| From: Wong, Norman Sent: Wednesday, January 5, 2022 4:07 PM To: Matt Oliver < Matt@olivermgmt.com> Cc: sghai@bkf.com; Lokelani Yee < lyee@bkf.com>; Elizabeth E. Miles < eemiles@usfca.edu>; Velasco, Manito < Manito.Velasco@sfmta.com>; Roback, Soroush < Soroush.Roback@sfmta.com>; Hildreth, Casey < Casey.Hildreth@sfmta.com>; Stein, Gail < Gail.Stein@sfmta.com>; Shue, Kevin < Kevin.Shue@sfmta.com>; West, Matthew A. < Matthew.West@sfmta.com>; Gonzaga, Janalee (DPW) < janalee.gonzaga@sfdpw.org> Subject: 2500 Turk Blvd USF Offsite Plans (BSM Permit 19IE-01104) |
| Hi Matt – Please refer to the attachments and below summary which corresponds to the numbering in the "2500 Turk" pdf. If you have no further comments/questions, the next steps would be for the team and/or Janalee (SFPW) to forward our feedback to other city depts (SFPW ADA, BUF, Planning). |
| Thanks |

Norman

- SFMTA to improve pedestrian crossing at Turk/Roselyn Terrace intersection

 Delete curb ramp improvement at NE corner and construct standard curb/gutter
 MTA to remove east crosswalk striping and legislate crosswalk closure
 2500 Market team to discuss with SFPW ADA whether curb ramp at opposite corner needs to be removed or installation of ped barricade (with R49 sign) is sufficient
 SFMTA is proposing to install a Rectangular Rapid Flashing Beacon (RRFB) in approximately 6 months. Refer to attached draft plans and future crosswalk striping.

- 2. Delete proposed tree from stem of T-intersection
 - a. Not allowed per SFPW Street Tree Planting guidelines
 - b. Could impact visibility of future RRFB
 - c. Consider installing a replacement tree east of existing Roselyn crosswalk (at least 25+ ft from edge of existing crosswalk)
- 3. Future RRFB to be installed onto existing Muni OCS Pole. Pedestrian push button to be mounted onto pole which requires flat landing and accessible area. Thus, the area between the Muni pole (including base of Muni pole) and the new ADA curb ramp (see area circled in red) needs to be kept clear of ground landscaping and leave as standard concrete sidewalk.
- 4. Delete proposed tree and ground landscaping strip as this impacts operations of the future bus stop (the existing bus stop located east of Roselyn will be relocated to the west side of the intersection and after completion of 2500 Turk sidewalk improvements).
 - a. The existing bus shelter (also located east of Roselyn) will be relocated to this area. SFMTA to coordinate with Clear Channel to relocate shelter.
- 5. Power to the new bus shelter will be obtained from the adjacent streetlight pull box. SFMTA to coordinate with Clear Channel to implement.
- 6. Delete proposed tree as tree is in middle of intersection and impacts visibility of pedestrian at adjacent curb ramp
- 7. SFMTA to consider striping a crosswalk across USF driveway
- 8. SFMTA to improve pedestrian crossing at Turk/Kittredge Terrace intersection

 - a. MTA to remove west crosswalk striping and legislate crosswalk closure b. 2500 Market team to discuss with SFPW ADA whether proposed 2500 Turk curb ramp at NW corner needs to be redesigned if pedestrian crossing is only across USF driveway and requirement for installation of ped barricade with sign.
 - c. 2500 Market team to discuss with SFPW ADA whether curb ramp at opposite corner needs to be reconstructed or whether installation of ped barricade with sign is sufficient
 - d. Refer to attached plans showing draft plans and future crosswalk striping.

From: Matt Oliver < Matt@olivermgmt.com> Sent: Friday, December 31, 2021 12:53 PM To: Wong, Norman < Norman. Wong@sfmta.com >

Cc: sghai@bkf.com; Lokelani Yee < lyee@bkf.com>; Elizabeth E. Miles < eemiles@usfca.edu> Subject: RE: SFMTA Review Needed: 2500 Turk Blvd USF Offsite Plans (BSM Permit 19IE-01104)

Importance: High

Norman - Happy New Year!

I just wanted to check in with you, as we end 2021 and enter 2022.

Would you please let us know what your recent conversations have been with the different SF departments, as we discussed?

Thank you. Matt Oliver

415-515-6885

From: Matt Oliver

Sent: Sunday, December 12, 2021 9:37 AM To: 'Wong, Norman' < Norman. Wong@sfmta.com >

Cc: sghai@bkf.com; Lokelani Yee < lyee@bkf.com>; Elizabeth E. Miles < eemiles@usfca.edu> Subject: RE: SFMTA Review Needed: 2500 Turk Blvd USF Offsite Plans (BSM Permit 19IE-01104)

Norman – Thank you for (meeting) with us on Friday, including Kevin (very helpful). It was a very constructive discussion, defining next steps for moving the SIP along. We look forward to hearing from you (the next few weeks) following your discussions with the different internal departments and Planning Department.

Thanks again. Matt Oliver 415-515-6885

From: <u>Velasco, Manito</u>

To: <u>Hildreth, Casey; Wong, Norman; Roback, Soroush; Shue, Kevin; Goodrich, Elliot</u>

Subject: RE: 2500 Turk Blvd USF Offsite Plans (BSM Permit 19IE-01104)

Date: Monday, January 31, 2022 11:34:17 AM

Attachments: image001.png image002.png

Actually going to PH this Friday – saw the posting on one of the poles. MTAB hopefully early March.

Proposals to improve bus operation on ivicallister between Gough and van ivess.

<u>Turk Boulevard and Roselyn Terrace – Bus Zones</u>

17(a). RESCIND - BUS ZONE

Turk Boulevard, north side, from Roselyn Terrace to 105 feet easterly (Requires approval by the SFMTA Board)


17(b). ESTABLISH - BUS ZONE

Turk Boulevard, north side from Roselyn Terrace to 105 feet westerly (Requires approval by the SFMTA Board)

17(c). ESTABLISH - NO PARKING ANYTIME

Turk Boulevard, north side, at Roselyn Terrace, from the western crosswalk to 35 feet easterly to the eastern crosswalk (Supervisor District 2) (Requires approval by the SFMTA Board) Kevin Shue, Kevin.Shue@sfmta.com

Proposal to relocate westbound bus zone far side of the intersection



From: Hildreth, Casey <Casey.Hildreth@sfmta.com>

Sent: Monday, January 31, 2022 11:30 AM

To: Velasco, Manito <Manito.Velasco@sfmta.com>; Wong, Norman <Norman.Wong@sfmta.com>; Roback, Soroush <Soroush.Roback@sfmta.com>; Shue, Kevin <Kevin.Shue@sfmta.com>; Goodrich, Elliot <Elliot.Goodrich@sfmta.com>

Subject: Re: 2500 Turk Blvd USF Offsite Plans (BSM Permit 19IE-01104)

Thanks Manito -

FYI, Elliot Goodrich is a new planner on my team and will be working to bring the crosswalk closure(s) through to TASC/approval. We'll communicate out a schedule when we've got one but hoping in a cycle or two.

I think the answer is 'yes' but can you please remind us if the transit team already legislated the bus stop relocation?

Thanks!

CH

From: Velasco, Manito < <u>Manito. Velasco@sfmta.com</u>>

Sent: Monday, January 31, 2022 11:11 AM

To: Wong, Norman < <u>Norman.Wong@sfmta.com</u>>; Roback, Soroush < <u>Soroush.Roback@sfmta.com</u>>;

Hildreth, Casey < Casey. Hildreth@sfmta.com >; Shue, Kevin < Kevin. Shue@sfmta.com >

Subject: Re: 2500 Turk Blvd USF Offsite Plans (BSM Permit 19IE-01104)

Happened to be by yesterday – some fresh photos. Even on a Sunday the Roselyn crosswalk is well-used.

Manito

From: Wong, Norman < Norman.Wong@sfmta.com > Sent: Wednesday, January 5, 2022 4:06:45 PM

To: Matt Oliver < <u>Matt@olivermgmt.com</u>>

Cc: sghai@bkf.com; Lokelani Yee sghai@bkf.com; Elizabeth E. Miles eemiles@usfca.edu; Velasco, Manito Manito.Velasco@sfmta.com; Roback, Soroush sfmta.com; Stein, Gail sfmta.com; Shue, Kevin kevin.Shue@sfmta.com; West, Matthew A.

<<u>Matthew.West@sfmta.com</u>>; Gonzaga, Janalee (DPW) <<u>janalee.gonzaga@sfdpw.org</u>>

Subject: 2500 Turk Blvd USF Offsite Plans (BSM Permit 19IE-01104)

Hi Matt – Please refer to the attachments and below summary which corresponds to the numbering in the "2500 Turk" pdf. If you have no further comments/questions, the next steps would be for the team and/or Janalee (SFPW) to forward our feedback to other city depts (SFPW ADA, BUF, Planning).

Thanks

- 1. SFMTA to improve pedestrian crossing at Turk/Roselyn Terrace intersection
 - a. Delete curb ramp improvement at NE corner and construct standard curb/gutter
 - b. MTA to remove east crosswalk striping and legislate crosswalk closure
 - c. 2500 Market team to discuss with SFPW ADA whether curb ramp at opposite corner needs to be removed or installation of ped barricade (with R49 sign) is sufficient
 - d. SFMTA is proposing to install a Rectangular Rapid Flashing Beacon (RRFB) in approximately 6 months. Refer to attached draft plans and future crosswalk striping.
- 2. Delete proposed tree from stem of T-intersection
 - a. Not allowed per SFPW Street Tree Planting guidelines
 - b. Could impact visibility of future RRFB
 - c. Consider installing a replacement tree east of existing Roselyn crosswalk (at least 25+ ft from edge of existing crosswalk)
- 3. Future RRFB to be installed onto existing Muni OCS Pole. Pedestrian push button to be mounted onto pole which requires flat landing and accessible area. Thus, the area between the Muni pole (including base of Muni pole) and the new ADA curb ramp (see area circled in red) needs to be kept clear of ground landscaping and leave as standard concrete sidewalk.
- 4. Delete proposed tree and ground landscaping strip as this impacts operations of the future bus stop (the existing bus stop located east of Roselyn will be relocated to the west side of the intersection and after completion of 2500 Turk sidewalk improvements).
 - a. The existing bus shelter (also located east of Roselyn) will be relocated to this area. SFMTA to coordinate with Clear Channel to relocate shelter.
- 5. Power to the new bus shelter will be obtained from the adjacent streetlight pull box. SFMTA to coordinate with Clear Channel to implement.
- 6. Delete proposed tree as tree is in middle of intersection and impacts visibility of pedestrian at adjacent curb ramp
- 7. SFMTA to consider striping a crosswalk across USF driveway
- 8. SFMTA to improve pedestrian crossing at Turk/Kittredge Terrace intersection
 - a. MTA to remove west crosswalk striping and legislate crosswalk closure
 - b. 2500 Market team to discuss with SFPW ADA whether proposed 2500 Turk curb ramp at NW corner needs to be redesigned if pedestrian crossing is only across USF driveway and requirement for installation of ped barricade with sign.
 - c. 2500 Market team to discuss with SFPW ADA whether curb ramp at opposite corner needs to be reconstructed or whether installation of ped barricade with sign is sufficient.
 - d. Refer to attached plans showing draft plans and future crosswalk striping.

From: Matt Oliver < Matt@olivermgmt.com > Sent: Friday, December 31, 2021 12:53 PM

To: Wong, Norman < <u>Norman.Wong@sfmta.com</u>>

Cc: sghai@bkf.com; Elizabeth E. Miles seemiles@usfca.edu>

Subject: RE: SFMTA Review Needed: 2500 Turk Blvd USF Offsite Plans (BSM Permit 19IE-01104)

Importance: High

I just wanted to check in with you, as we end 2021 and enter 2022.

Would you please let us know what your recent conversations have been with the different SF departments, as we discussed?

Thank you. Matt Oliver 415-515-6885

From: Matt Oliver

Sent: Sunday, December 12, 2021 9:37 AM

To: 'Wong, Norman' < <u>Norman.Wong@sfmta.com</u>>

Cc: sghai@bkf.com; Elizabeth E. Miles eemiles@usfca.edu> **Subject:** RE: SFMTA Review Needed: 2500 Turk Blvd USF Offsite Plans (BSM Permit 19IE-01104)

Norman – Thank you for (meeting) with us on Friday, including Kevin (very helpful). It was a very constructive discussion, defining next steps for moving the SIP along. We look forward to hearing from you (the next few weeks) following your discussions with the different internal departments and Planning Department.

Thanks again. Matt Oliver

415-515-6885

University of San Francisco this stop is to be moved to the west/ Julden Jac University of San Francisco

Turk St / Roselyn Terrace and Kittredge Terrace Crosswalk Consolidation

February 2022

Muni bus routes in the project vicinity.

LEGEND

Bus stops

- Muni routes

Project locations

0

0.055

miles

Scale 1:3,000

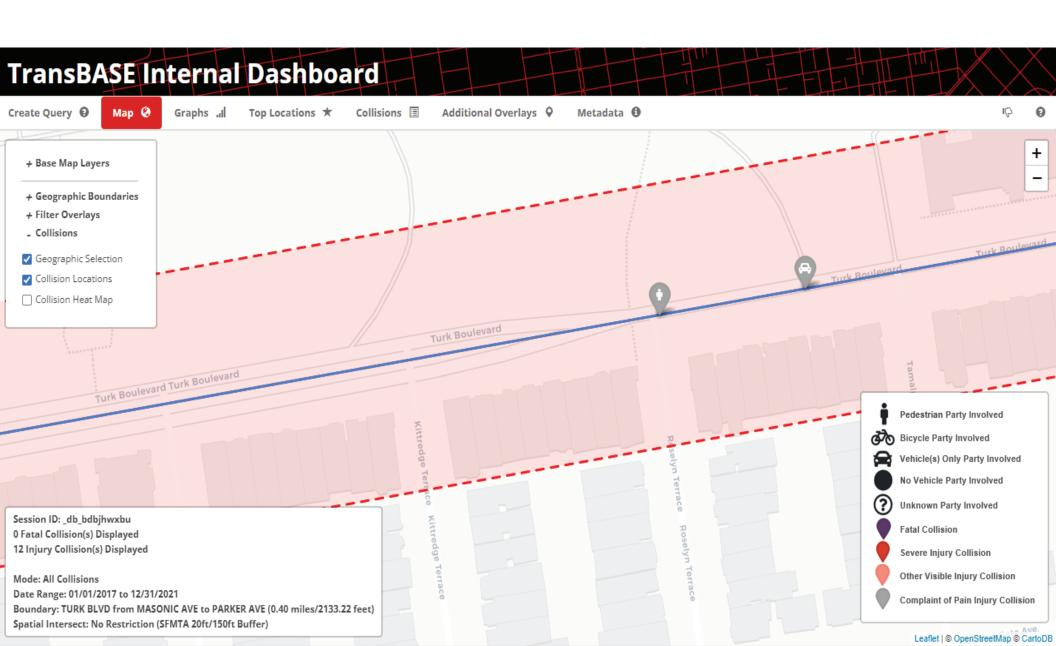
Date Saved: 2/14/2022

For reference contact: elliot.goodrich@sfmta.com

By downloading this map, you are agreeing to the following disclaimer: "The City and County of San Francisco ("City") provides the following data as a public record and no rights of any kind are granted to any person by the City's provision of this data. The City and County of San Francisco ("City") makes no representation regarding and does not guarantee or otherwise warrant the accuracy or completeness of this data. Anyone who uses this data for any purpose whatsoever does so entirely at their own risk. The City shall not be liable or otherwise responsible for any loss, harm, claim or action of any kind from any person arising from the use of this data. By accessing this data, the person accessing it acknowledges that she or he has read and does so under the condition that she or he agrees to the contents and terms of this disclaimer."



Turk Blvd / Roseyln Terrace and Kittredge Terrace Crosswalk Consolidation Collision History



TransBASE Internal Dashboard

Geographic Extent: TURK BLVD from MASONIC AVE to PARKER AVE (0.40 miles/2133.22 feet)

Spatial Intersect: No Restriction (SFMTA 20ft/150ft Buffer)

Data Range: 01/01/2017 to 12/31/2021

Pull Date: 2/17/2022

Collision/Party/Victim Table Showing 1 to 12 of 12 entries

Count of Fatal Collisions: 0

Count of Non-Fatal Injury Collisions: 12

Total Count of Fatal/Non-Fatal Injury Collisions: 12

| Case ID | Collision Date | Collision Time | Day of Week | Primary Road | Secondary Road | Distance | Direction | Party 1 Type | Party 1 Direction of Travel | Party 1 Movement Preceeding Crash | Party 2 Type | Party 2 Direction of Travel | Party 2 Movement Preceeding Crash | Vehicle Code Violation | Highest Degree of Injury | Type of Collision | Motor Vehicle Involved With | Weather | Lighting |
|-----------|-------------------|-------------------|----------------|------------------|-------------------|----------|---------------|--------------------|-----------------------------------|--|-----------------|-----------------------------------|--|------------------------------|----------------------------------|------------------------|--------------------------------------|---------|----------------------------|
| 210065981 | 01/30/2021 | 01:50 | Saturday | MASONIC AVE | TURK BLVD | 0 | Not Stated | Driver | South | Proceeding Straight | | | | CVC 22350 | Injury (Other Visible) | Head-On | Fixed Object | Clear | Dark - Street Lights |
| 200334542 | 06/02/2020 | 14:21 | Tuesday | TURK BLVD | PARKER AVE | 0 | Not Stated | Driver | East | Proceeding Straight | Driver | South | Proceeding Straight | CVC 21453(a) | Injury (Complaint of Pain) | Broadside | Other Motor Vehicle | Clear | Daylight |
| 200304498 | 05/19/2020 | 12:00 | Tuesday | TURK BLVD | PARKER AVE | 0 | Not Stated | Driver | West | Proceeding Straight | Driver | North | Proceeding Straight | CVC 21453(a) | Injury (Complaint of Pain) | Broadside | Other Motor Vehicle | Clear | Daylight |
| 200245892 | 04/17/2020 | 19:59 | Friday | MASONIC AVE | TURK BLVD | 0 | Not Stated | Driver | West | Making Right Turn | Driver | West | Proceeding Straight | CVC 22107 | Injury (Other Visible) | Sideswipe | Other Motor Vehicle | Clear | Dark - Street Lights |
| 200112144 | 02/14/2020 | 03:59 | Friday | MASONIC AVE | TURK BLVD | 0 | Not Stated | Driver | East | Making Left Turn | Driver | South | Proceeding Straight | CVC 21453(a) | Injury (Complaint of Pain) | Broadside | Other Motor Vehicle | Clear | Dark - Street Lights |
| 190426637 | 06/13/2019 | 18:15 | Thursday | TURK BLVD | ANNAPOLIS TER | 50 | East | Driver | West | Not Stated | Driver | East | Not Stated | CVC 22350 | Injury (Complaint of Pain) | Rear End | Other Motor Vehicle | Cloudy | Daylight |
| 190343354 | 05/13/2019 | 16:55 | Monday | ANNAPOLIS TER | TURK BLVD | 0 | Not Stated | Driver | West | Backing | Driver | North | Proceeding Straight | CVC 22106 | Injury (Complaint of Pain) | Broadside | Other Motor Vehicle | Clear | Daylight |
| 190245192 | 04/07/2019 | 00:15 | Sunday | TURK BLVD | PARKER AVE | 18 | West | Driver | East | Proceeding Straight | Driver | East | Stopped | CVC 22350 | Injury (Complaint of Pain) | Not Stated | Other Motor Vehicle | Clear | Dark - Street Lights |
| 180885190 | 11/22/2018 | 18:11 | Thursday | PARKER AVE | TURK BLVD | 0 | Not Stated | Driver | East | Making Left Turn | Pedestrian | South | Proceeding Straight | CVC 22107 | Injury (Severe) | Vehicle/ Pedestrian | Pedestrian | Raining | Dark - Street Lights |
| 180676375 | 09/07/2018 | 08:50 | Friday | TURK BLVD | TAMALPAIS TER | 105 | West | Driver | East | Proceeding Straight | Driver | East | Proceeding Straight | CVC 21703 | Injury (Complaint of Pain) | Sideswipe | Other Motor Vehicle | Clear | Daylight |
| 180195284 | 03/14/2018 | 19:50 | Wednesday | TURK BLVD | ROSELYN TER | 0 | Not Stated | Driver | West | Proceeding Straight | Pedestrian | Not Stated | Not Stated | CVC 21950(a) | Injury (Complaint of Pain) | Head-On | Pedestrian | Clear | Daylight |
| 170231343 | 03/21/2017 | 09:08 | Tuesday | TURK BLVD | PARKER AVE | 0 | Not Stated | Driver | West | Slowing/ Stopping | Driver | West | Slowing/ Stopping | CVC 22350 | Injury (Other Visible) | Rear End | Other Motor Vehicle | Cloudy | Daylight |

TransBASE Internal Dashboard

Geographic Extent: TURK BLVD from MASONIC AVE to PARKER AVE (0.40 miles/2133.22 feet)

Spatial Intersect: No Restriction (SFMTA 20ft/150ft Buffer)

Data Range: 01/01/2017 to 12/31/2021

Pull Date: 2/17/2022

Metadata Information

Collision Filters

Database Source: TransBASESF.org Database Pull Date: 2/17/2022 Collision Level: Injury Collisions Boundary: TURK BLVD from MASONIC AVE to PARKER AVE (0.40 miles/2133.22 feet) Collision Dates: 01/01/2017 to 12/31/2021 Collision Month Filter(s): No Restrictions Collision Distance: Any Distance Collision Severity Filter(s): No Restrictions Primary Collision Factor Filter(s): No Restrictions Collision Type Filter(s): No Restrictions Intersection/Midblock: No Restriction (SFMTA 20ft/150ft Buffer)

Party Filters

Party Involved Type: No Restrictions Party Involved Gender: No Restrictions Party Involved at Fault: No Restrictions Party Involved Age: No Restriction Party Involved Sobriety: No Restrictions Party Involved Condition: No Restrictions Party Involved Direction of Travel: No Restrictions Party Involved Safety Equipment 1: No Restrictions Party Involved Safety Equipment 2: No Restrictions Party Involved Insurance: No Restrictions Party Involved Other Associated Factors: No Restrictions

Party Involved Movement Preceding Collision: No Restrictions Party Involved Vehicle Type: No Restrictions Party Involved Race: No Restrictions Party Involved Special Info: No Restrictions

Victim Filters

Victim Involved Role: No Restrictions Victim Involved Degree of Injury: No Restrictions Victim Involved Age: No Restriction Victim Involved Seating Position: No Restrictions Victim Involved Safety Equipment: No Restrictions Victim Involved Ejected: No Restrictions

Environmental Filters

Neaest Traffic Control: No Restriction Intersecting Speed Limit: No Restriction Intersecting Network: No Restriction Intersecting Street Class: No Restriction Weather Description: No Restrictions Lighting Description: No Restrictions